## Histon and Impington Manor Park Field and Histon Wood Site Map

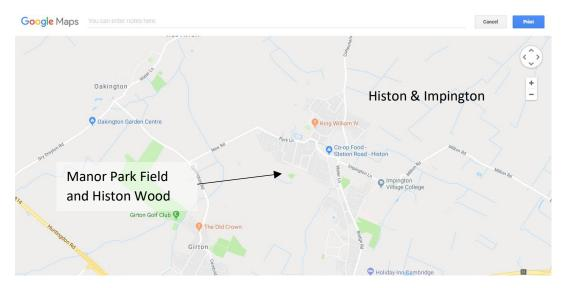


Figure 1. Location of Manor Park Field and Histon Wood, on the South side of Histon and Impington



Figure 2. Google maps satellite view showing Manor Park field, Histon Wood and the Histon and Impington Community Orchard.

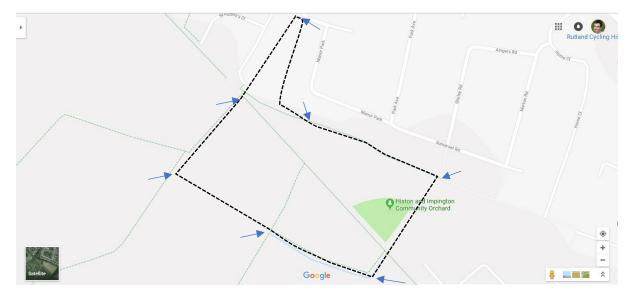


Figure 3. Google maps view of Manor Park Field and Histon Wood (dashed). The combined Manor Park Field and Histon Woods area enclosed by the dashed line is 7.4 hectares. Manor Park Field is approx. 2.4 Hectares; the orchard is 0.43 Hectares; Histon Wood is 4.1 hectares. The arrows show the entry points. The NE entrance is 50m from Somerset Road.

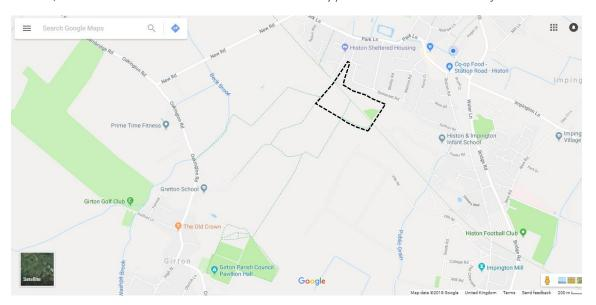


Figure 4. Map showing the network of footpaths (green dashes) connecting Manor Park Field and Histon Wood (enclosed black dashes) with Histon and Girton.