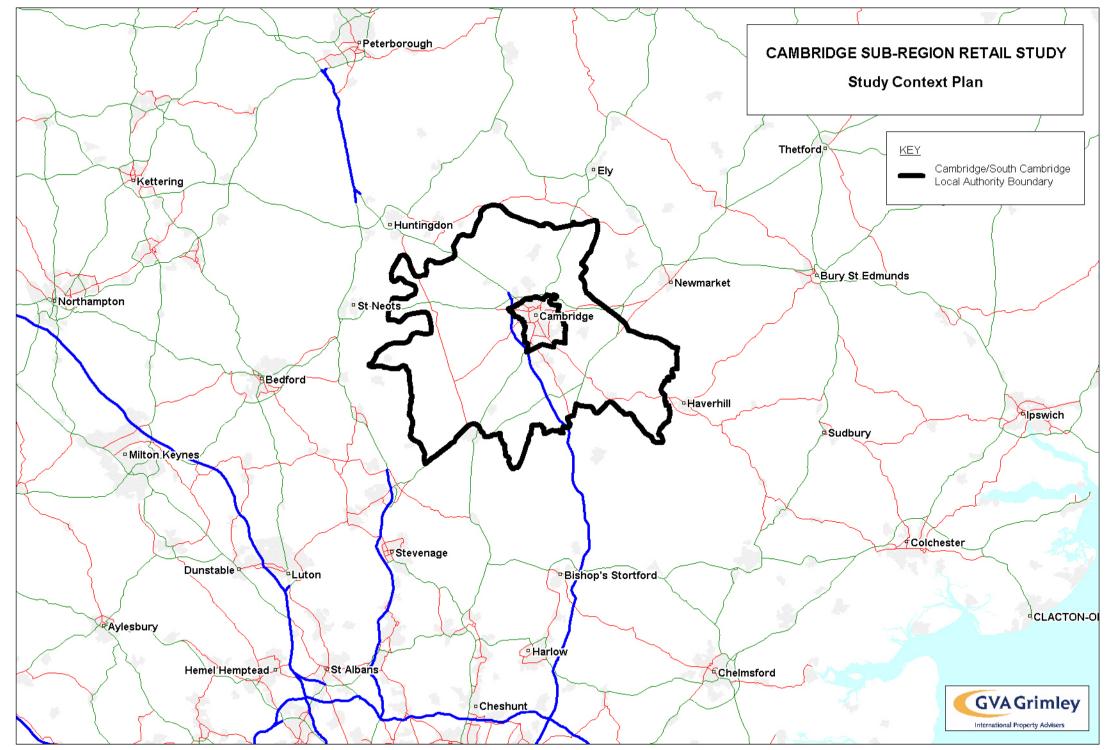
PLAN 1

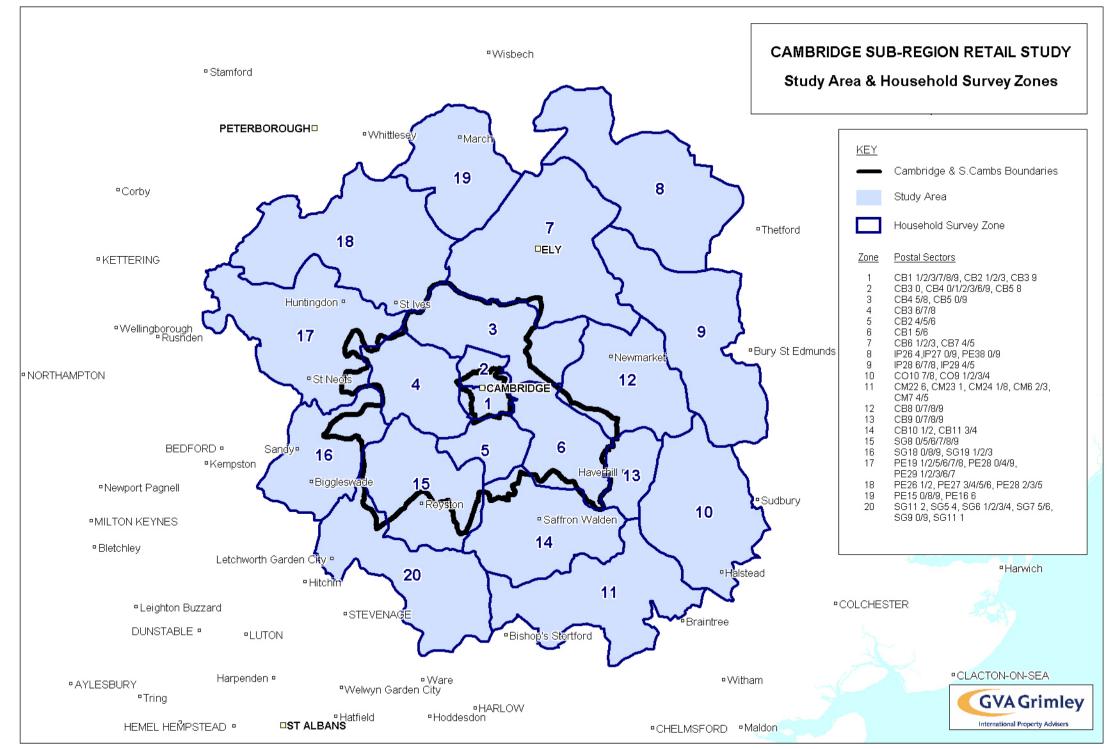
CAMBRIDGE SUB-REGION: STUDY CONTEXT AREA



Map reproduced from GBPro 200 GB (2005 edition). © Colins Bartholomew Ltd (2005).

PLAN 2

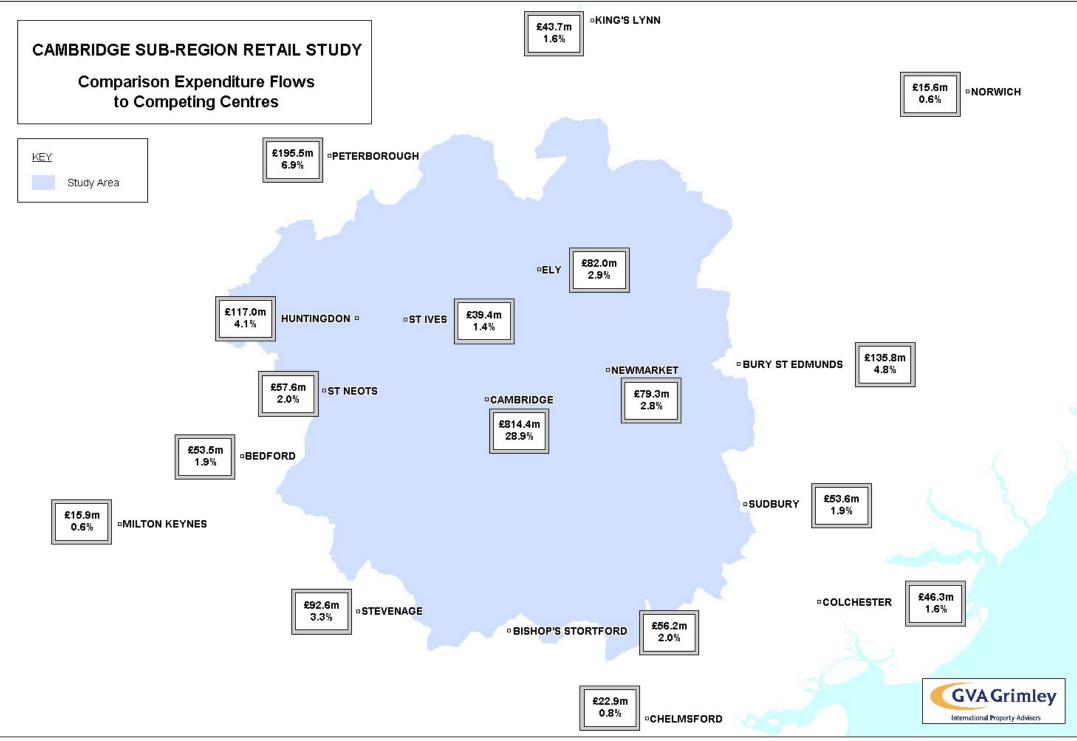
STUDY AREA AND HOUSEHOLD TELEPHONE SURVEY ZONES



Map reproduced from GBPro 200 GB (2005 edition). © Colins Bartholomew Ltd (2005).

PLAN 3

COMPARISON GOODS EXPENDITURE FLOW TO COMPETING CENTRES



Map reproduced from GBPro 200 GB (2005 edition). © Colins Bartholomew Ltd (2005).