LDĀDESIGN

Cambridge Inner Green Belt Boundary Study

Figures

November 2015

^A 17 Minster Precincts

Peterborough PE1 1XX United Kingdom

T+44 (0) 1733 310 471

F+44 (0) 1733 553 661

W www.lda-design.co.uk

Contents

Figure 1: StudyArea

Figure 2: Assessment Sectors and Sub Areas

Figure 3: Environmental Designations

Figure 4: Cultural Designations

Figure 5: Recreational Routes and Country Parks

Figure 6: Topography and Drainage

Figure 7: Townscape Character

Figure 8: Landscape Character

Figure 9: Visual Assessment

Figure 10: Gateways and Approaches

Figure 11: Townscape and Landscape Role and Function

Figure 12.1: Environmental Designations (West)

Figure 12.2: Environmental Designations (South)

Figure 12.3: Environmental Designations (East)

Figure 13.1: Cultural Designations (West)

Figure 13.2: Cultural Designations (South)

Figure 13.3: Cultural Designations (East)

Figure 14.1: Recreational Routes and Country Parks (West)

Figure 14.2: Recreational Routes and Country Parks (South)

Figure 14.3: Recreational Routes and Country Parks (East)

Figure 15: Photographs 1 and 2

Figure 16: Photographs 3 and 4

Figure 17: Photographs 5 and 6

Figure 18: Photographs 7 and 8

Figure 19: Photographs 9 and 10

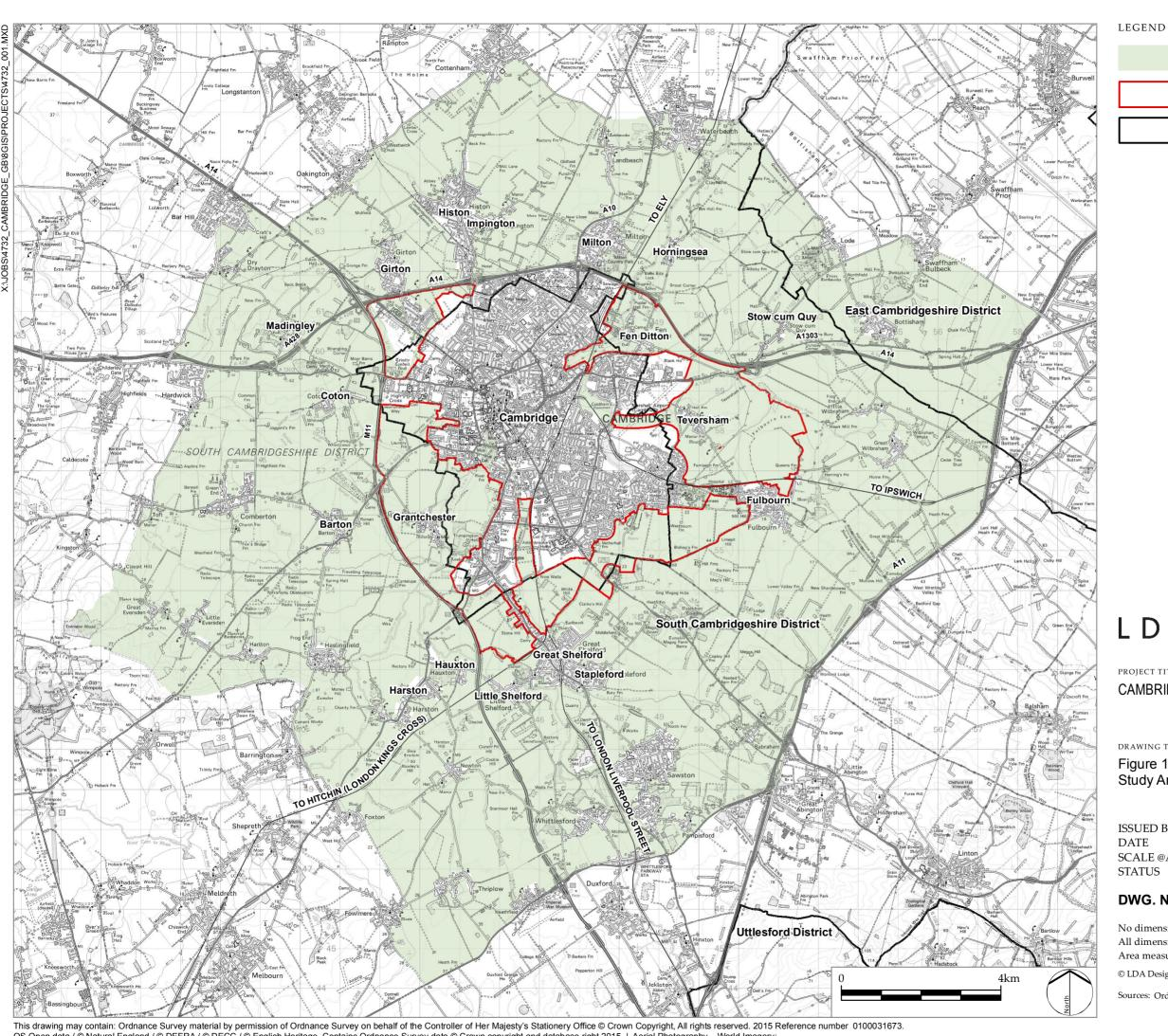
Figure 20: Historic Views

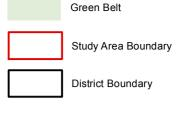
Version: 2.0

Version date: 05 November 2015

Comment Fin

This document has been prepared and checked in accordance with ISO 9001:2000.





LDĀDESIGN

PROJECT TITLE

CAMBRIDGE GREEN BELT STUDY

DRAWING TITLE

Figure 1: Study Area

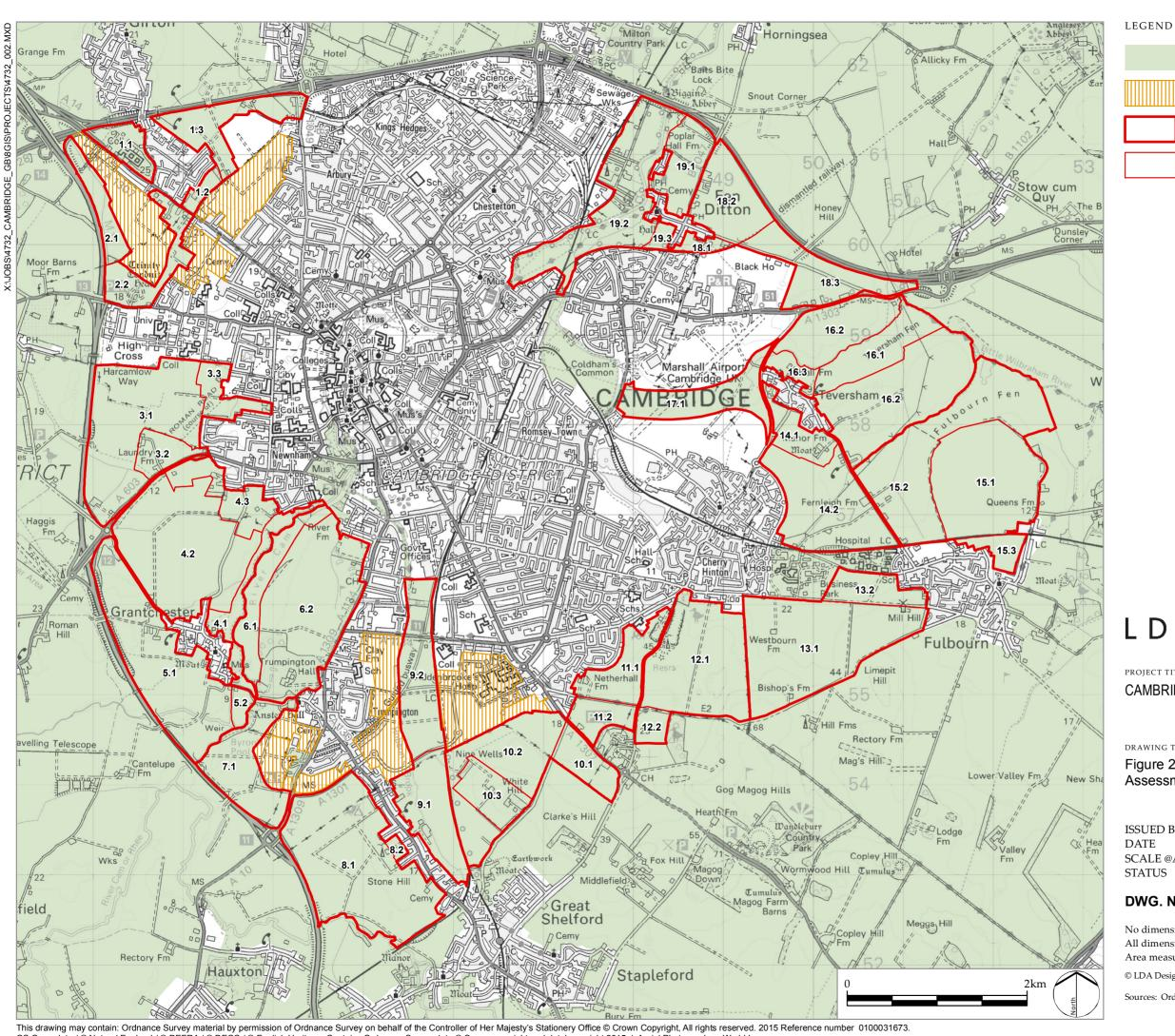
ISSUED BY Peterborough T: 01733 310 471 DRAWN DATE November 2015 SCALE @A3 1:90,000 CHECKED RK Final APPROVED ChC **STATUS**

DWG. NO. 4732_001

No dimensions are to be scaled from this drawing. All dimensions are to be checked on site. Area measurements for indicative purposes only.

 $\hbox{@}$ LDA Design Consulting Ltd. Quality Assured to BS EN ISO 9001 : 2008

Sources: Ordnance Survey, Cambridge City Council



LDĀDESIGN

Green Belt

Assessment Sectors

Assessment Sub Areas

Developments under construction / permitted

PROJECT TITLE

CAMBRIDGE GREEN BELT STUDY

DRAWING TITLE

Figure 2:

Assessment Sectors and Sub Areas

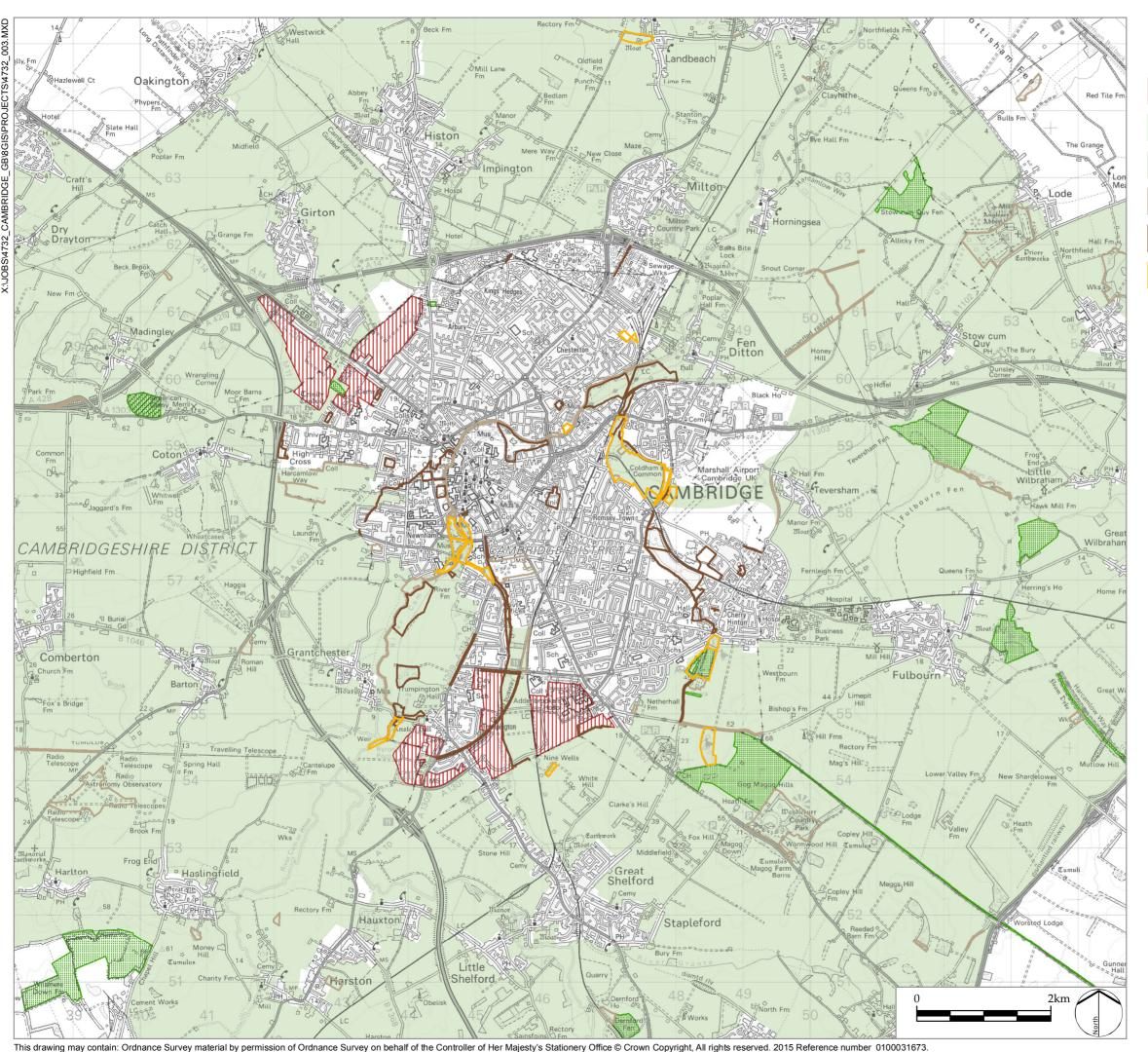
ISSUED BY Peterborough T: 01733 310 471 DRAWN November 2015 DATE SCALE @A3 1:40,000 CHECKED RK Final ChC **STATUS** APPROVED

DWG. NO. 4732_002

No dimensions are to be scaled from this drawing. All dimensions are to be checked on site. Area measurements for indicative purposes only.

 $\hbox{@}$ LDA Design Consulting Ltd. Quality Assured to BS EN ISO 9001 : 2008

Sources: Ordnance Survey, Cambridge City Council



LEGEND Green Belt Developments under construction/permitted Site of Special Scientific Interest Ancient Woodland County Wildlife Site

City Wildlife Site

Local Nature Reserve

LDĀDESIGN

PROJECT TITLE

CAMBRIDGE GREEN BELT STUDY

DRAWING TITLE

Figure 3:

Environmental Designations

ISSUED BY Peterborough T: 01733 310 471 DATE November 2015 DRAWN MPa SCALE @A3 1:55,000 RK CHECKED Final ChC **STATUS** APPROVED

DWG. NO. 4732_003

No dimensions are to be scaled from this drawing. All dimensions are to be checked on site. Area measurements for indicative purposes only.

 $\hbox{@}$ LDA Design Consulting Ltd. Quality Assured to BS EN ISO 9001 : 2008

Sources: Ordnance Survey, Natural England, Cambridge City Council, South Cambridgeshire District Council

This drawing may contain: Ordnance Survey material by permission of Ordnance Survey on behalf of the Controller of Her Majesty's Stationery Office © Crown Copyright, All rights reserved. 2015 Reference number 0100031673. OS Open data / © Natural England / © DEFRA / © DECC / © English Heritage. Contains Ordnance Survey data © Crown copyright and database right 2015 | Aerial Photography - World Imagery: