RD/MC/140

Proposed Main and Minor Modifications to the Cambridge Local Plan

There are separate tables for Main and Minor Modifications to the Local Plan. The Inspectors are concerned with proposed Main Modifications necessary to make the Plan sound. Minor modifications are a matter for the Council.

Main Modifications - are those that materially affect the submitted Local Plan, which are required to ensure that the plan is sound and legally compliant.

Minor Modifications - are those where they will not impact upon the intent or interpretation of the plan, or go to the heart of whether the plan is 'sound' or not. The minor changes outlined are changes such as typographical errors and factual updates.

Minor modifications put forward when the local plan was submitted to the Inspector (in March 2014) that relate to modifications to policies or paragraphs in this consultation have been incorporated into these new proposed modifications for completeness. These previously submitted modifications had their own unique identifying number which is referenced in the reason for proposed modification.

The modifications are set out in plan order. Where it has not been possible to show information (such as tables, diagrams and maps) within the table, these are provided below each respective table of modifications.

Proposed modification number:	Proposed modification number for reference. The reference number is composed as follows: Proposed Modification/Section or Appendix number/Unique number for change.	
Policy / paragraph number / site reference: The section of the Cambridge Local Plan 2014: Proposed Submission (July 2013).		
Proposed modification	Details of the proposed amendment	
Reason for proposed modification	Details of why the change is proposed	

The tables for both main and minor modifications include the following information:

The following format has been used to denote modifications:

- <u>Underlined text</u> = new text suggested
 <u>Strikethrough text</u> = text proposed for removal

Proposed main modification number	Policy / paragraph number / site reference	Proposed main modification to the Cambridge Local Plan	Reason for proposed modification
Section 2: The S	patial Strategy		
PM/CC/2/A(i)	Figure 2.1: Key Diagram	Amend the key diagram to take account of changes to Cambridge East/land north of Cherry Hinton (see proposed modification PM/CC/3/A) and Site GB2: Land south of Worts' Causeway (see proposed modification PM/CC/B/B). See amended Figure 2.1 at the end of this table	To ensure consistency with proposed modifications to policy 12 (PM/CC/3/A). This modification is in addition to PM/2/002. To ensure consistency with proposed modifications PM/CC/B/B and PM/CC/Policies Map/B.
PM/CC/2/B	Paragraph 2.17	Amend paragraph 2.17 to read: The councils in Cambridgeshire, along with Peterborough City Council have undertaken joint technical work and an update of the strategic housing market assessment (SHMA) for the Cambridge housing market area in order to identify objectively assessed needs for homes and jobs across the sub-region. The councils undertook this work cooperatively and a memorandum of cooperation and joint spatial approach has been agreed. This was published in May 2013. This confirmed Cambridge's need was for 14,000 additional homes and 22,100 jobs between 2011 and 2031. Additional independent	To reflect updated Local Plan Evidence prepared in 2015 in response to the Inspectors Letter regarding Objectively Assessed Need for Housing, and how it was considered by the Councils.

Proposed main modification number	Policy / paragraph number / site reference	Proposed main modification to the Cambridge Local Plan	Reason for proposed modification
		technical evidence was prepared in 2015 to further consider need for new housing taking account of national guidance published after the plan was prepared. This has confirmed that the full Objectively Assessed Need for Cambridge is 14,000 homes. This need is being met in full in this new plan.	
PM/CC/2/C	After paragraph 2.17	Add new paragraph 2.17a to read: <u>A Memorandum of Understanding was also</u> <u>agreed between Cambridge City Council and</u> <u>South Cambridgeshire District Council in</u> <u>September 2014, which agrees that the housing</u> <u>trajectories for Cambridge and South</u> <u>Cambridgeshire, as updated each year in the</u> <u>Annual Monitoring Report, will be considered</u> <u>together for the purposes of phasing of housing</u> <u>delivery, including for calculating 5-year housing</u> <u>land supply in development management</u> <u>decisions that concern housing development.</u>	 Positively prepared and justified. The joint housing trajectory reflects the close functional relationship between the Councils, the joint development strategy and the way that strategy is being built out, in particular that sites on the edge of Cambridge are building out from the built up area in Cambridge and have not yet reached or started building over the administrative boundary is South Cambridgeshire. It is about the phasing of housing delivery, not overall housing provision. Modification relates to the changes required to give effect to the Memorandum of Understanding between Cambridge City Council and South Cambridgeshire District Council: Greater Cambridge Joint Housing Trajectory (September 2014, RD/Strat/350). This modification was attached to the Councils' Matter 1 Hearing Statement. Effective. The Memorandum of Cooperation is made under the Duty to Cooperate as part of the Councils working closely together to ensure delivery

Proposed main modification number	Policy / paragraph number / site reference	Proposed main modification to the Cambridge Local Plan	Reason for proposed modification
			of suitable development to meet their objectively assessed needs. Consistent with national policy . National policy requires Councils to meet their objectively assessed needs and national practice guidance allows for Councils <i>"to deal with any undersupply within the</i> <i>first 5 years of the plan period where possible.</i> <i>Where this cannot be met in the first 5 years, local</i> <i>planning authorities will need to work with</i> <i>neighbouring authorities under the 'Duty to</i> <i>Cooperate'.</i>
PM/CC/2/D	Paragraph 2.30	Insert new sentence on the end of paragraph 2.30 to read: The conclusion of the consideration of reasonable site options for development on the edge of Cambridge is to require development away from the edge of Cambridge to meet the remaining development needs of the wider Cambridge area. The sustainability appraisal of broad locations undertaken as part of the joint work endorsed by the JST&SPG demonstrates clearly that new settlements are the next most sustainable location for growth and that development in villages should be limited for sustainability reasons. This appraisal was updated in 2015, to take account of new evidence prepared in response to the	To reflect the updated Local Plan evidence prepared in 2015 in response to the Inspectors letter.

Proposed main modification number	Policy / paragraph number / site reference	Proposed main modification to the Cambridge Local Plan	Reason for proposed modification
		Inspectors during the Local Plan Examination.	
PM/CC/2/E(i)	After paragraph 2.30	Insert new paragraph after 2.30 to read: In response to issues raised by the Inspectors during the Local Plan Examination, the Councils commissioned a new independent Inner Green Belt Review in 2015. This also concluded that beyond those locations already identified in the submission Local Plans it is unlikely that any development could be accommodated without substantial harm to Green Belt purposes (in most locations around the edge of the City). Additional work was carried to consider sites on the edge of Cambridge on an equal basis with other sites, through transport modelling and Sustainability Appraisal. Work was also undertaken on an updated Infrastructure Delivery Study and Viability Report with a Development Strategy document that drew together the findings of all the additional work. The Development Strategy Update and the Joint Sustainability Appraisal Addendum set out how the issue of Green Belt was considered through the plan making process, meeting the requirements of paragraphs 84 and 85 of the NPPF to consider the sustainability impacts of developing outside the Green Belt compared with removing land from the Green Belt for	To reflect the updated Local Plan evidence prepared in 2015 in response to the Inspectors letter.

Proposed main modification number	Policy / paragraph number / site reference	Proposed main modification to the Cambridge Local Plan	Reason for proposed modification
		development. This work confirmed that the approach to the development strategy. Further work was also undertaken to demonstrate that the transport measures necessary to support sustainable new settlements are capable of being delivered. The Greater Cambridge City Deal provided a position statement in March 2016 that confirms the City Deal partners are wholly committed to delivery of the infrastructure programme for the benefit of existing and future residents and businesses through the provision of an enhanced transport network that provides good quality connectivity between homes and jobs, including supporting and securing new development provided for in the Local Plans through the delivery of key infrastructure schemes.	
PM/CC/2/F	Table 2.2	Amend figures in Table 2.2 as shown at the end of this table.	To update the housing land supply position, reflecting the latest monitoring information, changes in the anticipated delivery rates on major sites, and modifications proposed elsewhere in this schedule.
PM/CC/2/G	Policy 3: Spatial strategy for the location of residential development.	Amend the second paragraph of Policy 3 to read: Provision will be made for the development of not less than 14,000 additional dwellings within Cambridge City Council's administrative boundary over the period from	Positively prepared and justified. The joint housing trajectory reflects the close functional relationship between the Councils, the joint development strategy and the way that strategy is being built out, in particular that sites on the edge of Cambridge are building out from the built up area in

Proposed main modification number	Policy / paragraph number / site reference	Proposed main modification to the Cambridge Local Plan	Reason for proposed modification
		April 2011 to March 2031 to meet the objectively assessed need for homes in Cambridge. This will enable continuous delivery of housing for at least 15 years from the anticipated date of adoption of this local plan. <u>The housing trajectories for Cambridge and South Cambridgeshire, as updated each year in the Annual Monitoring Report, will be considered together for the purposes of phasing and housing delivery, including for calculating 5-year housing land supply in development management decisions that concern housing development. This-Provision includes two small sites to be released from the Cambridge Green Belt at Worts' Causeway, which will deliver up to 430 dwellings.</u>	Cambridge and have not yet reached or started building over the administrative boundary is South Cambridgeshire. It is about the phasing of housing delivery, not overall housing provision. Modification relates to the changes required to give effect to the Memorandum of Understanding between Cambridge City Council and South Cambridgeshire District Council: Greater Cambridge Joint Housing Trajectory (September 2014, RD/Strat/350). This modification was attached to the Councils' Matter 1 Hearing Statement. Effective. The Memorandum of Cooperation is made under the Duty to Cooperate as part of the Councils working closely together to ensure delivery of suitable development to meet their objectively assessed needs. Consistent with national policy. National policy requires Councils to meet their objectively assessed needs and national practice guidance allows for Councils "to deal with any undersupply within the first 5 years of the plan period where possible. Where this cannot be met in the first 5 years, local planning authorities will need to work with neighbouring authorities under the 'Duty to Cooperate'.

Proposed main modification number	Policy / paragraph number / site reference	Proposed main modification to the Cambridge Local Plan	Reason for proposed modification
PM/CC/2/H	Paragraph 2.43	Amend paragraph 2.43 to read: As of April 2012 <u>2015</u> , there is planning permission for 9,385 <u>7,036</u> new homes within the urban area and in the agreed urban extensions. There are a further 721 <u>1,010</u> planned dwellings on existing allocated sites that do not have planning permission. Completions between 2011/ <u>12</u> and 2012 <u>2014/15</u> account for 331 <u>2,860</u> dwellings. In addition, the Council's strategic housing land availability assessment (SHLAA), together with findings of the council's annual housing trajectory which assesses the capacity for future housing within the existing urban area, indicates capacity for a further 3,754 <u>3,777</u> dwellings in the urban area of Cambridge (including two small Green Belt releases). Taken together, these could provide 14,191 <u>14,682</u> new homes for Cambridge over the local plan period (See Table 2.3 – Housing provision to 2031).	To update the housing land supply position reflecting the latest monitoring information, changes in the anticipated delivery rates on major sites and modifications proposed elsewhere in the schedule. This modification supersedes proposed modification PM/2/006.
PM/CC/2/I(i)	Table 2.3	Replace current Table 2.3 with amended Table 2.3 as shown at the end of this table.	To reflect the updated Local Plan Evidence prepared in 2015 in response to the Inspectors Letter, and how it was considered by the Councils. This proposed modification supersedes proposed modification PM/2/007.
PM/CC/2/J	Paragraph 2.45	Amend paragraph 2.45 to read: The Cambridge housing trajectory <u>included and</u>	Modification relates to changes required to reflect the Memorandum of Understanding between Cambridge City Council and South Cambridgeshire

Proposed main modification number	Policy / paragraph number / site reference	Proposed main modification to the Cambridge Local Plan	Reason for proposed modification
		<u>updated each year in the Annual Monitoring</u> <u>Report set out in Figure 2.2</u> illustrates the expected rate of delivery of new dwellings. It demonstrates how the objectively assessed need for an additional 14,000 homes to 2031 could be achieved. To meet objectively assessed need, an average of 700 additional dwellings a year are required between 2011 and 2031. <u>As outlined in</u> paragraph 2.17a, the Councils have agreed that the housing trajectories for both areas be considered together for the purposes of housing delivery, including calculation of 5-year housing land supply in development management decisions that concern housing development. This is consistent with the development sequence and spatial development strategy for Cambridge and South Cambridgeshire, and the phasing of housing delivery reflecting that strategy. As such, sites at the top of the development sequence in and on the edge of the urban area of Cambridge will deliver in the early and middle part of the plan period. Delivery in South Cambridgeshire will be greater in the middle and latter parts of the plan period, in particular as the fringe sites build out from the edge of Cambridge and move across the administrative boundary into South Cambridgeshire and as the new settlements come forward. There will also be some housing	District Council: Greater Cambridge Joint Housing Trajectory (September 2014, RD/Strat/350). This modification was attached to the Councils' Matter 1 Hearing Statement

Proposed main modification number	Policy / paragraph number / site reference	Proposed main modification to the Cambridge Local Plan	Reason for proposed modification
		in larger villages early in the plan period.	
PM/CC/2/K	Paragraphs 2.46, 2.47 and Figure 2.2: Housing trajectory	 Delete paragraphs 2.46, 2.47 and Figure 2.2: Housing Trajectory 2.46 All dwelling figures in the trajectory are net additional dwellings (i.e. completed dwellings minus losses of dwellings). The yellow horizontal line at 700 dwellings represents the annual average requirement. 2.47 The maroon bars illustrate the projected net completions on sites that are currently known (i.e. existing commitments). The light blue bars represent total net additional dwellings including local plan allocations and windfall sites. 	Modification relates to changes required to reflect the Memorandum of Understanding between Cambridge City Council and South Cambridgeshire District Council: Greater Cambridge Joint Housing Trajectory (September 2014, RD/Strat/350). This modification was attached to the Councils' Matter 1 Hearing Statement.
PM/CC/2/L	Figure 2.2 Housing Trajectory	Delete Figure 2.2: Housing Trajectory (see the end of this schedule for the figure)	To reflect the proposed modification to Policy 3 (PM/CC/2/G). The trajectory in the Submitted Plan is now out of date. It is proposed to not include a replacement, but instead utilise the updated trajectories which are published annually in the Councils Annual Monitoring Reports. This proposed modification supersedes proposed modification PM/2/008
PM/CC/2/M	Paragraph 2.48	Amend paragraph numbering and paragraph to read:	Modification relates to changes required to reflect the Memorandum of Understanding between

Proposed main modification number	Policy / paragraph number / site reference	Proposed main modification to the Cambridge Local Plan	Reason for proposed modification
		The trajectory relies trajectories rely on information about sites that have the potential to deliver dwellings over the next 15 years and beyond, taken from the strategic housing land availability assessment (SHLAA) and work on local plan allocation sites.	Cambridge City Council and South Cambridgeshire District Council: Greater Cambridge Joint Housing Trajectory (September 2014, RD/Strat/350). This modification was attached to the Councils' Matter 1 Hearing Statement.
Section 3: City ce	entre, areas of m	najor change, opportunity areas and site specific	proposals
PM/CC/3/A	Policy 12: Cambridge East	Delete current policy wording and replace with the following: Policy 12: Cambridge East 1. Land at Cambridge East is allocated for development as shown on the Policies Map: a) Land north of Newmarket Road during the plan period (R45). b) Land north of Coldham's Lane for residential during the plan period (R45). c) Land north of Cherry Hinton (R47) for approximately 780 dwellings during the plan period (along with adjoining land allocated in Policy SS/3 of the South Cambridgeshire Local Plan for approximately 420 dwellings).	 Positively prepared and justified. It would not be positive, reasonable or appropriate for the Local Plans to convert an existing allocation to safeguarded land if it can reasonably be brought forward for development to help meet objectively assessed development requirements whilst the airport remains in operation. The exact boundary of the land that could be developed north of Cherry Hinton is more extensive than is currently allocated for development in the Local Plans. Effective. The landowners both agree that additional land north of Cherry Hinton is deliverable over the plan period. The Councils are working closely together to ensure delivery of the maximum area of land appropriate with the Airport remaining operational, consistent with the objectives of the AAP and the submitted Local Plans.

Proposed main modification number	Policy / paragraph number / site reference	Proposed main modification to the Cambridge Local Plan	Reason for proposed modification
		 2. Proposals for residential development on sites a), b), and c) as shown on the Policies Map, will be supported if: d) acceptable mitigation of environmental and health impacts (including noise) from the airport can be provided; and e) A masterplan is submitted for the development of site R47 and adjoining land in South Cambridgeshire which safeguards the appropriate future development of the wider safeguarded land; and f) the continued authorised use of Cambridge Airport does not pose a safety risk. 3. The masterplan for site R47, as shown on the Policies Map (together with adjoining land in South Cambridgeshire on site SS/3), will make provision for a primary and secondary school, a local centre with community hub, open space and a spine road connecting Coldham's Lane with Cherry Hinton Road. Vehicular access to the site will only be permitted via the new spine road, unless needed for emergency access. 	Consistent with national policy. The land is highly sustainable being on the edge of Cambridge and not in the Green Belt, having been released from the Green Belt in the current adopted plans for development.

Proposed main modification number	Policy / paragraph number / site reference	Proposed main modification to the Cambridge Local Plan	Reason for proposed modification
		4. The rest of the Cambridge East site is safeguarded for longer term development beyond 2031. Development on safeguarded land will only occur once the site becomes available and following a review of both this plan and the Cambridge East Area Action Plan.	
		5. This policy replaces Policies CE/3 and CE/35 of the Cambridge East AAP. All other policies in the Cambridge East AAP are retained.	
PM/CC/3/B	Paragraph 3.16	Amend to read:In reviewing the future options for this large site, Cambridge City Council and South Cambridgeshire District Council have concluded that it is appropriate that this the site allocated in the AAP remain out of the Green Belt. and be safeguarded as a strategic reserve of land to be developed at a later date. The corridor of Green Belt running from Coldham's Common to Teversham will remain as Green Belt. Policies in the existing Cambridge East AAP will remain other than policies CE/3 and CE/35. For areas within Cambridge City Council's administrative area, this policy replaces both policies CE/3 and CE/35. This policy safeguards the main airport	To ensure consistency with proposed modifications to policy 12 (PM/CC/3/A)

Proposed main modification number	Policy / paragraph number / site reference	Proposed main modification to the Cambridge Local Plan	Reason for proposed modification
		site for longer-term development needs beyond	
		2031. If circumstances changed, a review of this	
		policy and the AAP could examine the	
		consequences of the change in circumstances.	
PM/CC/3/C	Paragraph 3.17	Amend paragraph 3.17 to read:	To ensure consistency with proposed modifications to policy 12 (PM/CC/3/A)
		There is potential for residential development on	
		several smaller parcels of land There is an	
		opportunity during the plan period to deliver	
		residential development on parts of Cambridge	
		East while the airport remains on the site. A	
		number of specific sites and a broad location	
		South of the Green Corridor are allocated in	
		Policy 12 (1) and Policy SS/3 (1) of the South	
		Cambridgeshire Local Plan (see Figure 3.2).	
		These were identified in the AAP as capable of	
		coming forward ahead of the Airport site, and	
		potentially without it. Careful consideration of how	
		the ongoing airport activities will interact with any	
		new residential use will need to be undertaken at	
		the planning application stage, to ensure that the	
		new residences have an acceptable level of	
		amenity, and that they do not impede on the	
		ongoing use of the airport. In terms of how any	
		development might impede use of the airport, it	
		will be for the airport operators to demonstrate	
		how the development does this. Any development	
		that comes forward in advance of the wider site	

Proposed main modification number	Policy / paragraph number / site reference	Proposed main modification to the Cambridge Local Plan	Reason for proposed modification
		will have to be carefully planned so that it is capable of working both with and without the wider development, so as not to prejudice the potential delivery of development on the safeguarded land at some point in the future if it becomes available. This policy makes it clear that these areas are not part of the wider safeguarded site and could come forward for development before 2031. <u>A masterplan for site R47 and</u> adjoining land in South Cambridgeshire will be required in order to ensure a comprehensive and coordinated approach to bringing these sites forward for development. The masterplan will take into account the context of the surrounding area, including development proposals on site R41 (Land north of Coldham's Lane). While vehicular access to the site will be from the new spine road off Coldham's Lane and Cherry Hinton Road, access for emergency vehicles only from alternative points will need to be considered at an early stage., if the site becomes available and following a review of the Cambridge East AAP.	
PM/CC/3/D	Insert two new paragraphs after paragraph 3.17	New paragraphs added after paragraph 3.17: 3.18 Cambridge City Council and South Cambridgeshire District Council accept that there is an existing need for a new secondary school to serve the eastern part of Cambridge in response	To ensure consistency with proposed modifications to policy 12 (PM/CC/3/A)

Proposed main modification number	Policy / paragraph number / site reference	Proposed main modification to the Cambridge Local Plan	Reason for proposed modification
		 to demographic pressures. A significant shortfall in school capacity across the City is currently forecast from 2018, which coupled with proposed development north of Newmarket Road and north of Cherry Hinton will require the early provision of the secondary school. Residential development on land north of Coldham's Lane, Church End and Teversham Drift (R47) should not come forward before there is an agreed approach to the delivery of sufficient secondary school capacity in the area, including land for the provision of a secondary school being made available. As an exception to policy CE/6 of the Cambridge East AAP, the secondary school need not be included in the local centre. In common with practice elsewhere around Cambridge and in line with national policy on Green Belt, it will be acceptable for school playing fields to be located in the retained Green Belt. 3.19 This policy safeguards the main airport site for longer-term development needs beyond 2031. Were circumstances to change, a review of this Plan and the Cambridge East AAP could examine the consequences of the change. Policies in the existing Cambridge East AAP will remain other 	
PM/CC/3/E	Figure 3.2	than Policies CE/3 and CE/35. Insert amended Figure 3.2 as shown at the end of	To ensure consistency with proposed modifications

Proposed main modification number	Policy / paragraph number / site reference	Proposed main modification to the Cambridge Local Plan	Reason for proposed modification
		this schedule	to policy 12 (PM/CC/3/A)
Section 4: Respo	onding to climate	e change and managing resources	
PM/CC/4/A(i)	Policy 27: Carbon reduction, community energy networks, sustainable design and construction and water use	See revised policy wording at the end of this schedule. (This policy includes an amended table, which does not function effectively within the modifications table). These proposed modifications incorporate previous modifications reference PM/4/001, PM/4/002 and PM/4/003	 As a result of the Housing Standards Review and the associated Written Ministerial Statement published on 25 March 2015, the following changes to the policy are required to ensure that the plan is consistent with changes to national planning policy: Removal of requirements related to the achievement of the Code for Sustainable Homes for new residential development. As a result of the Housing Standards Review, the Code has now been abolished and Local Planning Authorities are no longer able to set specific construction standards for residential development. Amendment of the water efficiency standard to reflect the new national technical standard of 110 litres/person/day, giving consideration to the requirements set out in paragraph 56-015-20150327 of the Planning Practice Guidance related to evidence of need. The Council is seeking to implement the new national standard given the levels of water stress facing the city, as set out in the Cambridge Water Company Resources Management Plan (RD/CC/100 and RD/CC/090) and the evidence contained in the Council's audit trail (RD/Sub/C/080, pages 281 -

Proposed main modification number	Policy / paragraph number / site reference	Proposed main modification to the Cambridge Local Plan	Reason for proposed modification
			283). In order to secure long term sustainable development, it will be important to ensure that all new development implements water efficiency measures. This level of water efficiency has been subject to viability testing as part of the Councils' updated Viability work and has been found to be viable. It should, however, be noted that concern remains that the level associated with the national technical standard may not be sufficient to ensure a long- term sustainable supply of water, which has the potential to affect the levels of growth sought through the plan bearing in mind the requirements set out in paragraph 162 of the NPPF. This paragraph requires local planning authorities to work with other authorities and providers to assess various types of infrastructure, including water supply, and its ability to meet forecast demands. The approach previously put forward in the Cambridge Local Plan 2014: Proposed Submission was considered to be the only approach that would ensure that there would be a sustainable supply of water post 2031, in line with the findings of Cambridge Water's Resource Management Plan. Indeed at the Issues and Options Stage, Cambridge Water objected to all other levels of water efficiency on

modification number	Policy / paragraph number / site reference	Proposed main modification to the Cambridge Local Plan	Reason for proposed modification
			 the basis that these would not be sufficient to ensure sustainability of supply. The level of water efficiency originally sought through the Cambridge Local Plan 2014: Proposed Submission (80 litres/person/day) had been found to be viable through the Council's viability work (RD/T/200) and had the full support of Cambridge Water, Anglian Water and the Environment Agency. In light of the water stress issues facing Cambridge, the Council considers it important that flexibility be included within the plan so that should changes to the national technical standards enable the setting of more stringent water efficiency requirements, this should be able to come forward. Appropriate wording is suggested above at paragraph 4.9. In terms of energy performance in new dwellings, the Written Ministerial Statement makes it clear that local planning authorities are able to continue to set energy performance standards that exceed the requirements of Building Regulations until the commencement of the amendments to the Planning and Energy Act 2008. These standards should be set at a level equivalent to the energy performance requirements of Level 4 of the Code for Sustainable Homes. As such, it is suggested

Proposed main modification number	Policy / paragraph number / site reference	Proposed main modification to the Cambridge Local Plan	Reason for proposed modification
			 that the existing policy wording of Policy 27 be retained in so far as it requires energy performance/carbon reduction associated with Code Level 4 up until 2016 and that these standards continue to be sought post 2016, with reference made in the policy to them remaining in place until commencement of the amendments to Section (1) (c) of the Planning and Energy Act 2008. This is in light of evidence contained in the Decarbonising Cambridge Study (RD/CC/250) and the Council's viability work (RD/T/200) that this standard was both technically feasible and viable. Given the announcement to postpone national zero carbon policy for new non-residential development from 2019, modifications are also proposed to the carbon reduction being sought for new non-residential development. It is proposed that given BREEAM 'excellent' is being proposed as the construction standard for such development, which includes minimum standards related to reduction of energy use and carbon emissions, these minimum standards are referenced in this policy rather than referring to Building Regulations, which will now not be changed. This approach also satisfies a representation made by the University of Cambridge

Proposed main modification number	Policy / paragraph number / site reference	Proposed main modification to the Cambridge Local Plan	Reason for proposed modification
			in their response to the Proposed Submission Local Plan (representation number 26620). All other aspects of the policy are retained as these are not directly impacted by the Housing Standards Review or Written Ministerial Statements and play an important role in enabling applicants to demonstrate how their proposals meet the principle of sustainable development. In addition some elements of the policy relate to specific legal duties placed on local planning authorities, for example the requirements set out in the Planning Act related to climate change adaptation and mitigation and the requirement set out in paragraph 94 of the NPPF which requires local planning authorities to adopt "proactive strategies to mitigate and adapt to climate change, taking full account of flood risk, coastal change and water supply and demand considerations".
PM/CC/4/B	Table 4.1	Amend table to remove references to the Code for Sustainable Homes Note this modification incorporates previous modifications put forward for this table (PM/4/004).	Modification required to ensure that the supporting text is consistent with the proposed modifications to policy 27 (PM/CC/4/A(i)).
PM/CC/4/C	Paragraph 4.6	Amend the first sentence of this paragraph to read: This policy also sets out requirements in relation	Modification required to ensure that the supporting text is consistent with the proposed modifications to policy 27 (PM/CC/4/A(i)).

Proposed main modification number	Policy / paragraph number / site reference	Proposed main modification to the Cambridge Local Plan	Reason for proposed modification
		to sustainable construction standards, <u>and</u> carbon reduction <u>for non-residential development</u> and water efficiency <u>for both residential and non-</u> residential development.	
PM/CC/4/D	Paragraph 4.7	Amend paragraph 4.7 to read: Nationally described sustainable construction standards have been developed for new homes (the Code for Sustainable Homes, CfSH) and new non-residential buildings (the BRE Environmental Assessment Method, BREEAM). Alongside these standards sits the Government's zero carbon policy agenda, which requires all new homes to be zero carbon by 2016, and all non-residential buildings to be zero carbon by 2019, with public buildings leading the way in 2018.	Modification required to ensure that the supporting text is consistent with the proposed modifications to policy 27 (PM/CC/4/A(i)).
PM/CC/4/E	Paragraph 4.8	Amend paragraph 4.8 to read: There are many approaches that can be taken to meeting the construction standards required by this policy, including construction methods such as Passivhaus Standard. The Council will be supportive of innovative approaches to meeting and exceeding the standards set out in the policy. Where other construction standards are proposed for new developments, for example Leadership in Energy and Environmental Design (LEED), these will be supported, provided that it can be	Modification required to ensure that the supporting text is consistent with the proposed modifications to policy 27 (PM/CC/4/A(i)).

Proposed main modification number	Policy / paragraph number / site reference	Proposed main modification to the Cambridge Local Plan	Reason for proposed modification
PM/CC/4/F	Paragraph 4.9	demonstrated that they are broadly in line with the standards set out above, particularly in relation to carbon reduction and water efficiency. While there are no nationally described standards for residential development, the Council will be supportive of schemes that seek to utilise standards such as the BRE's Home Quality Mark, the Passivhaus Standard or Leadership in Energy and Environmental Design (LEED). The development of bespoke standards for new housing and non-residential development would also be supported.Amend paragraph 4.9 to read:It may be possible in some areas for development to exceed the policy requirements set out above. For example, developments located within the strategic district heating area may be able to achieve higher levels of carbon reduction than set out in policy, which in turn could lead to higher construction standards being achievable. In order to maximise opportunities to exceed minimum policy requirements, developers will be encouraged to engage with the Council from an early stage through pre-application discussions. The policy will also be reviewed periodically so that it can be updated to reflect any significant changes to construction standards and the	Modification required to ensure that the supporting text is consistent with the proposed modifications to policy 27 (PM/CC/4/A(i)).

Proposed main modification number	Policy / paragraph number / site reference	Proposed main modification to the Cambridge Local Plan national technical standards.	Reason for proposed modification
PM/CC/4/G	Paragraph 4.10	Delete paragraph 4.10: Where redevelopment/refurbishment of existing buildings is proposed, the development of bespoke assessment methodologies to assess the environmental impact of the proposals for submission with the planning application will be supported.	Modification required to ensure that the supporting text is consistent with the proposed modifications to policy 27 (PM/CC/4/A(i)). This modification was proposed as PM/4/003 as part of the Addendum to the Cambridge Local Plan 2014: Proposed Submission document (July 2013) – Schedule of Proposed Changes following Proposed Submission Consultation (RD/Sub/C/050)
PM/CC/4/H	Policy 28: Allowable Solutions for zero carbon development Supporting text paragraphs 4.13 – 4.16	Delete policy 28 and supporting text in their entirety	As part of the 2015 budget, the Treasury published a document called Fixing the Foundations: Creating a more prosperous nation. As part of this, the Government announced that it did not intend to proceed with the zero carbon Allowable Solutions carbon offsetting scheme. As such, the Council proposes the deletion of policy 28, which was based on the introduction of Allowable Solutions as part of national zero carbon policy in 2016. This modification is required to ensure that the plan is consistent with changes to national planning policy.
PM/CC/4/I	Policy 29: Renewable and low carbon energy generation	Amend policy 29 to read: Proposals for development involving the provision of renewable and/or low carbon energy generation, including community energy projects, will be supported, subject to the acceptability of their wider impacts. As part of such proposals, the following should	On 18 June 2015, the Government published a Written Statement on proposed wind energy development, which signalled a change in direction to the determination of planning applications for onshore wind. This statement sets out that when determining planning applications for one or more wind turbine, permission should only be granted where:

Proposed main modification number Site reference	Proposed main modification to the Cambridge Local Plan	Reason for proposed modification
	 be demonstrated: a. that any adverse impacts on the environment, including local amenity and impacts on the historic environment and the setting of heritage assets, have been minimised as far as possible. These considerations will include air quality concerns, particularly where proposals fall within or close to the air quality management area(s) or areas where air pollution levels are approaching the EU limit values, as well as noise issues associated with certain renewable and low carbon technologies; and b. that where any localised adverse environmental effects remain, these are outweighed by the wider environmental, economic or social benefits of the scheme. Note that this policy does not apply to applications for wind turbines, which would be considered against the requirements set out in the Local Planning Written Ministerial Statement, dated 18 June 2015.	 The development site is in an area for wind energy development in a Local or Neighbourhood Plan; and Following consultation, it can be clearly demonstrated that the planning impacts identified by affected local communities have been fully addressed and therefore the proposal has their backing. As such the proposed modification is required to ensure that the plan is consistent with changes to national planning policy. While the Council is supportive of all forms of renewable energy, the technical assessment of renewable energy capacity included within the Decarbonising Cambridge1 study highlights that the wind resource in Cambridge is highly constrained due to the relatively modest raw resource and the urban characteristics of the area. As such, the Council proposes modifications to Policy 29 and the addition of a new paragraph after paragraph 4.21 to clarify the situation regarding wind turbines. The Council is not, at this stage, seeking to allocate any sites in the local plan for wind turbine development.

¹ RD/CC/250 – Element Energy (2010). Decarbonising Cambridge: A renewable and low carbon energy study for Cambridge City Council. Cambridge Local Plan Proposed Modifications (March 2016)

Proposed main modification number	Policy / paragraph number / site reference	Proposed main modification to the Cambridge Local Plan	Reason for proposed modification
			This approach will be reviewed as part of subsequent Local Plans.
PM/CC/4/J	Insert new paragraph after 4.21	Insert the following new paragraph: <u>The wind resource in Cambridge is highly</u> <u>constrained due to the relatively modest raw</u> <u>resource and the urban characteristics of the</u> <u>area. To this end, this Local Plan does not seek</u> <u>to allocate areas of land as being suitable for wind</u> <u>turbines. This approach will be reviewed as part</u> <u>of any subsequent review of the Local Plan.</u>	Modification required to ensure that the supporting text is consistent with the proposed modification to Policy 29 (PM/CC/4/I).
Section 5: Suppor	rting the Camb		
PM/CC/5/A	Paragraph 5.18	Add the following sentence to the end of the paragraph: <u>This policy only seeks to protect employment</u> <u>uses from change of use where a planning</u> <u>application (including variation of condition) is</u> <u>required.</u>	On 25 March 2015, the Government published a Written Ministerial Statement which made reference to change of use: supporting brownfield regeneration. In the light of this Written Ministerial Statement and a number of changes which the Government has made to the General Permitted Development Order since this policy was originally drafted, the Council is proposing a modification to paragraph 5.18 of the supporting text to Policy 41: Protection of business space to clarify when this policy is to be applied and to ensure consistency with permitted development rights.

Proposed main modification number	Policy / paragraph number / site reference	Proposed main modification to the Cambridge Local Plan	Reason for proposed modification
PM/CC/6/A	Policy 45: Affordable housing and dwelling mix	Amend to read: Planning permission will only be granted for residential development on sites with capacity for between 2 and 9 dwellings, if provision is made for a minimum of 10 per cent affordable housing. On such sites, financial contributions towards affordable housing off- site are considered acceptable. This does not prohibit on-site provision of affordable housing on sites of this scale, but recognises that circumstances may often not allow for delivery on-site. Planning permission will only be granted for residential development on sites with capacity for between 10 and 14 dwellings or on sites of between 0.3 and 0.49 hectares, if provision is made for a minimum of 25 per cent affordable housing on-site. Furthermore, planning permission will only be granted for residential development on sites with capacity for 15 dwellings or more or on sites of 0.5 hectares or more, if provision is made for a minimum of 40 per cent affordable housing on-site.	Part of this modification is suggested for clarity and was proposed as PM/6/001 as part of the Addendum to the Cambridge Local Plan 2014: Proposed Submission document (July 2013) – Schedule of Proposed Changes following Proposed Submission Consultation (RD/Sub/C/050). This main modification to the penultimate paragraph of Policy 45 indicates that Starter Homes Exceptions Sites are not expected to deliver affordable housing in accordance with the 2 March 2015 Written Ministerial Statement on Starter Homes. This modification is therefore required to ensure that the plan is consistent with changes to national planning policy.

Proposed main modification number	Policy / paragraph number / site reference	Proposed main modification to the Cambridge Local Plan
		Planning permission will only be granted for residential development on sites where the minimum percentage of affordable housing has been secured on site in line with the thresholds and percentages set out in the table below:
		No. of dwellings Minimum affordable housing required 2 -9 units 10%
		10-14 units 25% 15 or more units 40% On sites capable of delivering between 2 and 9
		dwellings, financial contributions towards the provision of affordable housing off-site are considered acceptable. This does not prohibit on-site provision of affordable housing on sites of this scale, but recognises that circumstances may often not allow for delivery on-site.

Proposed main modification number	Policy / paragraph number / site reference	Proposed main modification to the Cambridge Local Plan	Reason for proposed modification
		 Where it appears that a larger site has been subdivided into smaller development parcels in order to circumvent the requirements of this policy, or for any other reason, the threshold and the pro-rata percentage of affordable housing sought will apply to the requirement from the larger area as a whole. The required density on a given site will need to have regard to its wider context and other policies of this plan. The occupation of affordable housing will be limited to people in housing need and shall be available in perpetuity. Affordable housing shall be provided on development sites with the capacity of 10 dwellings or more in accordance with the percentages and thresholds set out above unless exceptional circumstances are demonstrated. Where affordable housing is provided, it shall be of tenure blind design indiscernible from and well integrated with the general market housing. 	
		Developments should include a balanced mix of dwelling sizes*, types and tenures to meet projected future household needs within Cambridge. The mix of dwellings and tenure	

Proposed main modification number	Policy / paragraph number / site reference	Proposed main modification to the Cambridge Local Plan	Reason for proposed modification
		types shall have regard to the differing needs for different unit sizes of affordable housing and market housing. and to the council's Affordable Housing Supplementary Planning Document in force at the time planning permission is applied for.	
		All sites <u>**</u> including employment related housing will be required to make affordable housing provision in line with the thresholds <u>and percentages</u> set out above.	
		Further details on the practical implementation of this policy will be set out in an up to date Affordable Housing Supplementary Planning Document.	
		*Measured by the number of bedrooms to be provided in each dwelling. <u>** Except for Starter Homes Exception Sites</u>	
PM/CC/6/B	Paragraph 6.14	Amend to read: Evidence must be provided as a part of the application to show a linkage with at least one higher or further education institution. <u>This policy</u> <u>only applies in instances where planning</u> <u>permission is required for development housing</u> more than six students (sui generis). It is	Part of this modification is suggested in response to a representation and to ensure clarity and was proposed as PM/6/005 as part of the Addendum to the Cambridge Local Plan 2014: Proposed Submission document (July 2013) – Schedule of Proposed Changes following Proposed Submission Consultation (RD/Sub/C/050).

of tenancies and the lifestyle of student occupants, different amenity standards should apply from those for permanent accommodation. However, student accommodation should still be well designed, providing appropriate space standards and facilities_Student accommodation should be well designed, providing appropriate space standards_and facilities. The provision of amenity space will need to reflect the location and Written Ministerial standards followin This statement int Optional Technical standards (Parage Guidance and the nationally described	osed modification
accommodate disabled students should be fully integrated into any student housing development, in keeping with the requirements of Policy 51. standards, the Go purpose built stud as a dwelling for t standard. As suc standard is remov national planning Furthermore, in re- has revised Buildi and use of buildin Volume 2: Buildin of the 25 March 2	elation to access, the Government ngs Regulations Part M (Access to gs – Volume 1: Dwellings and gs other than dwellings) as a part 015 Written Ministerial Statement. uilding Regulations came into force

Proposed main modification number	Policy / paragraph number / site reference	Proposed main modification to the Cambridge Local Plan	Reason for proposed modification
			Volume 2 of Part M: Access to and use of buildings other than dwellings. Student accommodation is viewed as hotel/motel accommodation in Building Regulations and as such the new technical standard for accessibility contained within Volume 1 of Part M cannot be applied to this kind of unit. The modifications proposed reflect this change in Building Regulations.
PM/CC/6/C	Paragraph 6.22	Amend to read: It is also important to ensure that HMOs provide a standard of accommodation equivalent to that enjoyed by other residents and that the amount of activity generated by the proposed level of occupation does not detract from the amenities of neighbouring occupiers. The criteria for Lifetime Homes will therefore be applied to proposals for change of use to HMOs. , and minimum space standards for development should also be aspired to in the provision of new HMOs. The application of the space standards will help to determine the number of occupiers that a property can reasonably accommodate as a HMO. This not only ensures reasonable living conditions for occupiers, but will also ensure that the intensification of such activity associated with any HMO is proportionate to the size of the property.	On 25 March 2015, the Government published a Written Ministerial Statement in respect of space standards following the Housing Standards Review. This statement introduced the Government's Optional Technical Standard for internal space standards (Paragraphs 56-018-20150327 – 056-022- 20150327 of the National Planning Practice Guidance and the <u>Technical housing standards –</u> <u>nationally described space standard</u> document). In respect of the change in black underlined and strikethrough text, as a result of the introduction of the Government's Optional Technical Standard for internal space standards, the Government has clarified that housing in multiple occupation (C4 or Sui Generis) not viewed as a dwelling for the purposes of implementing the standard. As such, the reference to any particular space standard is removed to ensure clarification and consistency with national planning policy.

Proposed main modification number	Policy / paragraph number / site reference	Proposed main modification to the Cambridge Local Plan	Reason for proposed modification
PM/CC/6/D	Policy 50:	See revised policy wording at the end of this	The Council is still considering the Government's accessibility standard and may provide further modifications relating to Policy 51 and supporting text, including paragraph 6.22 relating to HMOs at a later stage of the examination. On 25 March 2015, the Government published a
F W// C C/O/ D	Policy 50: Residential space standards	See revised policy wording at the end of this schedule.	On 25 March 2015, the Government published a Written Ministerial Statement in respect of space standards following the Housing Standards Review. This statement introduced the Government's Optional Technical Standard for internal space standards (Paragraphs 56-018-20150327 – 056-022- 20150327 of the National Planning Practice Guidance and the <u>Technical housing standards –</u> <u>nationally described space standard</u> document). The changes in black underlined and strikethrough text are provided as a result of the introduction of the Government's Optional Technical Standard for internal space standards, which replaces the Council's proposed residential space standards. These modifications are required to ensure that the plan is consistent with changes to national policy. For detailed commentary on proposed modifications, see the end of this schedule.

Proposed main modification number	Policy / paragraph number / site reference	Proposed main modification to the Cambridge Local Plan	Reason for proposed modification
PM/CC/B/A	Site R40	Delete current proposed allocation for site R40. Insert new row for site R47, which incorporates R40 and other land released for development as part of the Cambridge East Area Action Plan. See extract of the proposals schedule at the end of this schedule.	Positively prepared and justified. It would not be positive, reasonable or appropriate for the Local Plans to convert an existing allocation to safeguarded land if it can reasonably be brought forward for development to help meet objectively assessed development requirements whilst the airport remains in operation. The exact boundary of the land that could be developed north of Cherry Hinton is more extensive than is currently allocated for development in the Local Plans. Effective. The landowners both agree that additional land north of Cherry Hinton is deliverable over the plan period. The Councils are working closely together to ensure delivery of the maximum area of land appropriate with the Airport remaining operational, consistent with the objectives of the AAP and the submitted Local Plans. Consistent with national policy. The land is highly sustainable being on the edge of Cambridge and not in the Green Belt, having been released from the Green Belt in the current adopted plans for development.
PM/CC/B/B	Site GB2	Increase the size of site GB2 to include Newbury Farm (0.9 hectares).	Reason: Positively prepared and justified. It would not be positive, reasonable or appropriate for the Local Plans to fail to allocate this site if it can

Proposed main modification number	Policy / paragraph number / site reference	Proposed main modification to the Cambridge Local Plan	Reason for proposed modification
		See amended excerpt of Appendix B: Proposals Schedule below and amended site map excerpt from the Submission Policies Map.	reasonably be brought forward for development to help meet objectively assessed development requirements and it does not cause harm to the Green Belt purposes to do so. Effective. The landowner agrees that the land is deliverable over the plan period. The Council is working with the landowner to bring the site forward. Consistent with national policy. The land is highly sustainable being on the edge of Cambridge and is directly adjacent to a proposed site allocation for release from the Cambridge Green Belt for residential development. The release of the site from the Cambridge Green Belt is not considered to cause harm to the Green Belt purposes.
Policies Map			
PM/CC/Policies Map/A		Increase the size of the current allocation for R40 as shown in the Policies Map extract at the end of this schedule and rename site R47. The amendments to the map legend include two changes to refer to a proposed extension to areas of major change and new proposals sites.	To ensure that the policies map is consistent with proposed modifications to Policy 12.
PM/CC/Policies Map/B		Increase the size of site GB2 to include Newbury Farm (0.9 hectares). See amended site map	To ensure that the policies map is consistent with proposed modifications to site allocation GB2 in

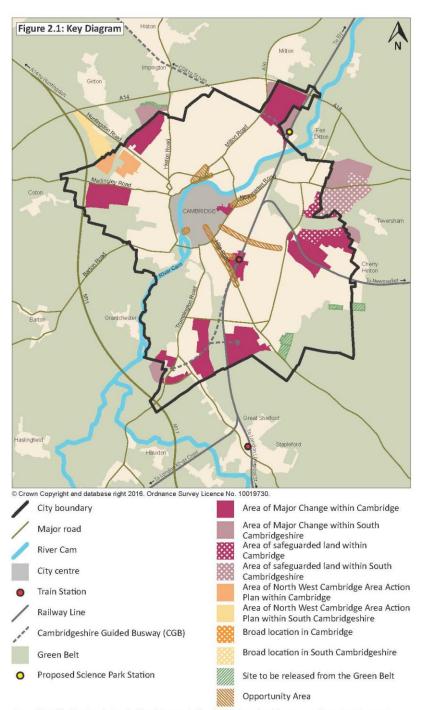
Proposed main modification number	Policy / paragraph number / site reference	Proposed main modification to the Cambridge Local Plan	Reason for proposed modification
		excerpt from the Cambridge Draft Submission Policies Map July 2013.	Appendix B: Proposals Schedule (PM/CC/B/B).

Minor Modifications

Proposed minor modification number	Policy / paragraph number / site reference	Proposed minor modification to the Cambridge Local Plan	Reason for proposed modification
Section 2: The Sp	oatial Strategy		
MM/CC/2/A	Paragraph 2.27	Insert new sentence at the end of paragraph 2.27 to read: This approach has been endorsed by the Joint Strategic Transport and Spatial Planning Group (JST&SPG), the member governance group set up to guide the collaborative preparation of development plans in Cambridge and South Cambridgeshire and the associated transport strategy. This group has also considered the additional evidence prepared in 2015.	To reflect the updated Local Plan evidence prepared in 2015 in response to the Inspectors letter, and how it was considered by the Councils.
Section 3: City ce	entre, areas of n	najor change, opportunity areas and site specific	c proposals.
MM/CC/3/A	Paragraph 3.15	Amend to read: Land at Cambridge East was taken out of the Green Belt through the Cambridge Local Plan 2006 and Cambridge East <u>Area Action Plan</u> (AAP) 2008 for the development of a major new urban extension to the city. This was dependent on the relocation of current activities at the airport. The Marshall Group had been actively looking into relocation options for the airport activities since 2006. In 2010, they announced	To ensure consistency with proposed modifications to policy 12 (PM/CC/3/A)

Proposed minor modification number	Policy / paragraph number / site reference	Proposed minor modification to the Cambridge Local Plan	Reason for proposed modification
		that they did not have a deliverable relocation option and they intended to remain at Cambridge Airport for the foreseeable future.	

Proposed Modifications to Figure 2.1: Key Diagram (PM/CC/2/A(i)) of the Cambridge Local Plan 2014: Proposed Submission



Areas identified in South Cambridgeshire are indicative only and subject to confirmation via a review of the South Cambridgeshire Local Plan.

Proposed Modification to Table 2.2: 2031 strategy approach (PM/CC/2/F)
of the Cambridge Local Plan 2014: Proposed Submission

	Structure Plan 1999 to 2016	%	New Local Plan Strategy 2011 to 2031 (both areas)	%
Cambridge Urban Area	8,900	27	6,611 <u>6,828</u>	20<u>19</u>
Cambridge Fringe Sites	8,000	25	11,891<u>12,670</u>	35
New settlements	6,000	18	10,335<u>8,055</u>	31<u>23</u>
Villages	9,600	30	4,748 <u>8,220</u>	14<u>23</u>
TOTAL 1999 to 2016	32,500	100	33,585 <u>35,773</u>	100

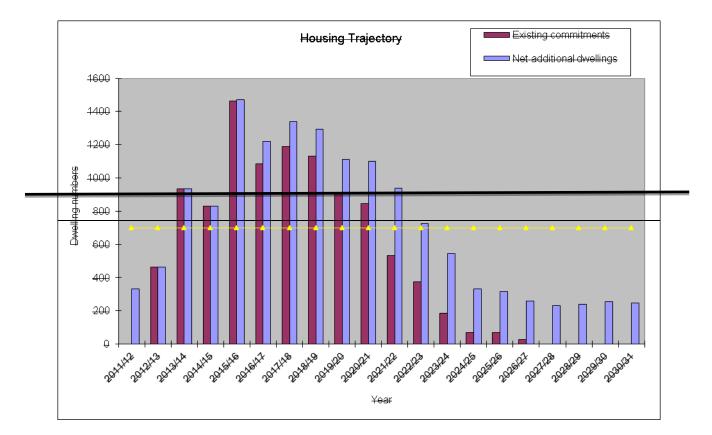
Proposed Modification to Table 2.3: Housing Provision to 2031 (PM/CC/2/I(i)) of the Cambridge Local Plan 2014: Proposed Submission

Replace Table 2.3 with the following:

Dwelling provision 2011 to 2031	Number of
	dwellings
Completions	
Completions 2011 - 2012	331
Existing Commitments	
Urban extensions with planning permission	7,000
Urban extensions without planning	408
permission	400
Large allocations with planning permission	1,563
Allocated sites without planning permission	721
Deliverable sites with planning permission	41.4
(not allocated)	414
Potential supply	
Local plan review allocation sites	1,904
Windfall	1,850
Total	14,191
Surplus	191

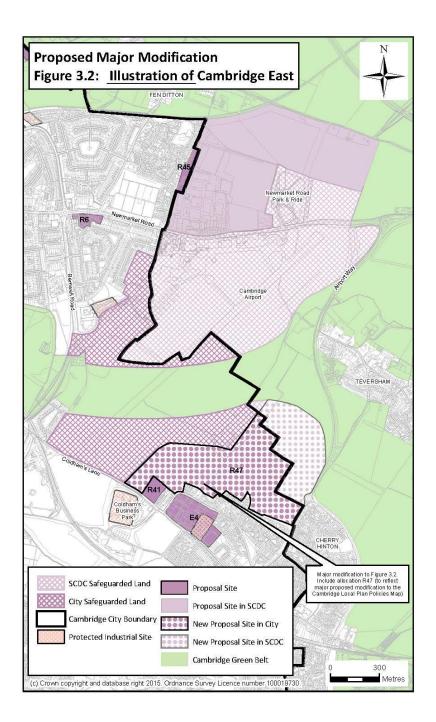
	Existing Completions and Commitments (both areas)	<u>New Sites</u> Cambridge	<u>New</u> <u>Sites</u> <u>South</u> Cambs	<u>TOTAL</u>	<u>%</u>
Cambridge Urban Area	<u>5,358</u>	<u>1,470</u>	<u>0</u>	<u>6,611</u> 6,828	<u> 20-19</u>
Edge of Cambridge	<u>11,370</u>	<u>890</u>	<u> 100-</u> 410	<u>11,891</u> 12,670	<u>35</u>
New Settlements and Cambourne West	<u>5,965-3,445</u>	<u>0</u>	<u>4,370</u> <u>4,610</u>	<u>10,335</u> <u>8,055</u>	<u>31-23</u>
Villages Rural Area (including windfalls)	3,853- 7,284	<u>0</u>	<u>895 936</u>	<u>4,748</u> <u>8,220</u>	<u>14-23</u>
TOTAL	24,466- 27,457	<u>3,754</u> 2,360	5,365 5,956	33,585 35,773	<u>100</u>

Proposed Modification to Figure 2.2: Housing Trajectory (PM/CC/2/L) of the Cambridge Local Plan 2014: Proposed Submission



Delete Figure 2.2 as follows:

Proposed Modifications to Figure 3.2: Illustration of Cambridge East (PM/CC/3/E) of the Cambridge Local Plan 2014: Proposed Submission



Proposed Modifications to Policy 27 (PM/CC/4/A(i)) and Table 4.1 (PM/CC/4/B) of the Cambridge Local Plan 2014: Proposed Submission

Policy 27: Carbon reduction, community energy networks, sustainable design and construction, and water use

All development should take the available opportunities to integrate the principles of sustainable design and construction into the design of proposals. Promoters of major development, including redevelopment of existing floor space, should prepare a sustainability statement as part of the design and access statement submitted with their planning application, outlining their approach to the following issues:

- a. adaptation to climate change
- b. carbon reduction
- c. water management
- d. site waste management
- e. use of materials

In order to ensure that the growth of Cambridge supports the achievement of national carbon reduction targets, and does not exacerbate Cambridge's severe water stress, all new development will be required to meet the following minimum standards of sustainable construction, carbon reduction and water efficiency, unless it can be demonstrated that such provision is not technically or economically viable:

New homes:

Year <u>*</u>	Minimum Code for Sustainable Homes standard	On-site reduction of regulated carbon emissions relative to Part L 2006	Water efficiency
2014	Level 4	44%	80 litres/head/day <u>110</u> litres/person/day
2016	Level 4	44% - note this requirement will only apply until commencement	80 litres/head/day <u>110</u> litres/person/day

of the
amendments to
Section (1) (c) of
the Planning and
Energy Act 2008-
60% on-site, with
remainder dealt
with through
allowable
solutions (as per
national zero
carbon policy)

New non-residential development:

Year <u>*</u>	Minimum BREEAM Level	On-Site carbon reduction	Water efficiency
2014	Very good	In line with 2013 2014 Part L	Full credits to be achieved for category Wat 01 of BREEAM
2016 <u>onwards</u>	Excellent	In line with 2016 Part L In line with the minimum requirements associated with BREEAM 'excellent'	Full credits to be achieved for category Wat 01 of BREEAM
2019	Excellent	In line with national zero carbon policy	Full credits to be achieved for category Wat 01 of BREEAM

* Application subject to financial year

Where redevelopment/refurbishment of existing buildings is proposed, the development of bespoke assessment methodologies to assess the environmental impact of the proposals for submissions with the planning application will be supported, subject to agreement of the scope of the alternative methodology with the council. Proposals that lead to levels of environmental performance equivalent to or higher than BREEAM will be supported. Where proposals relate to designated heritage assets, care will Cambridge Local Plan Proposed Modifications (March 2016)

need to be taken to ensure that any proposals related to environmental performance are considered against the significance of the heritage asset and do not cause unacceptable harm to the assets significance.

In order to promote the use of community energy networks, a strategic district heating area is shown on the policies map. Major development proposals within this area should where possible connect to existing heat networks or networks under construction. This requirement will be relaxed if applicants can provide evidence that doing so would affect the viability of schemes. The Council will also be supportive of the future-proofing of developments so that they are capable of connecting to future heat networks.

Table 4.1: Areas to be covered in the sustainability statement	

Issue:	Recommended approach	
Aim/objective		
Climate change	Adaptation measures can be implemented at a	
adaptation:	variety of scales, from individual buildings up to	
All developments	community and conurbation scale, as described in	
should be	the Town and Country Planning Association's	
designed to be	Climate change adaptation by design. A guide for	
adaptable to our	sustainable communities (2007). Figure 4.1	
changing	(below) provides examples of how adaptation	
climate, both in	measures can be integrated into the design of new	
terms of building	developments; precise measures will vary from	
design and their	development to development. Measures that will	
wider landscape	have benefits beyond site boundaries, and that will	
setting	have a cumulative impact in areas where	
	development is to be phased, should also be	
Carban	pursued	
Carbon reduction:	A hierarchical approach, as illustrated in Figure	
	4.2, should be taken to reducing carbon	
All development should be	emissions. A three-pronged approach should be taken that:	
designed to	 minimises the energy demand of new 	
minimise carbon	buildings;	
and other	 utilises energy efficient supply through low 	
greenhouse gas	carbon technologies; and	
emissions	 supplies energy from new, renewable energy 	
associated with	sources.	
new	3001003.	
development	Consideration should also be given to the role that	

Issue:	Recommended approach
Aim/objective	
	the masterplanning, scale, layout, building orientation and massing of developments can play in reducing carbon emissions associated with energy use, for example through the promotion of natural ventilation strategies and passive solar design.
	Developments should also seek to reduce transport-related carbon emissions through location and the promotion of sustainable modes of transport. Policy 27 (above) sets requirements for carbon reduction for both new homes and non- residential buildings
Water	All new developments should be designed to
management:	optimise the opportunities for efficient water use,
To introduce	reuse and recycling, including integrated water
high levels of	management and water conservation.
water efficiency	Policy 27, above, sets targets for water
in new	consumption in line with Level 5 of the national
developments in	Code for Sustainable Homes (CfSH) the new
order to respond	national technical standards for new residential
to the severe	development and BREEAM standards for non-
water stress	residential development
facing	
Cambridge	
Site waste	Developments should be designed in a way that
management:	reduces the amount of construction waste, and
All new	, , , , , , , , , , , , , , , , , , , ,
development	all stages of a development's lifecycle. In order to
should be	increase rates of recycling and reduce waste being
designed to	sent to landfill, storage capacity for waste, both
reduce	internal and external, should be an integral
construction	element of the design of new developments.
waste and to	Reference should be made to the requirements set
make it easier for	out in the <u>RECAP Waste Management Design</u>
future occupants	Guide and the Council's own guidance on
to maximise	household waste and recycling facilities in new
levels of	developments ² . The Council will be supportive of
recycling and	innovative approaches to waste management

² Available at https://www.cambridge.gov.uk/waste-and-recycling-provision-information-developers Cambridge Local Plan Proposed Modifications (March 2016)

Issue: Aim/objective	Recommended approach
reduce waste	
being sent to	
landfill.	
Use of	There are four principal considerations that should
materials:	influence the sourcing of materials:
All new	• Responsible sourcing – sourcing materials
developments	from known legal and certified sources through
should be	the use of environmental management systems
designed to	and chain of custody schemes including the
maximise	sourcing of timber accredited by the Forestry
resource	Stewardship Council (FSC), or the Programme
efficiency and	for the Endorsement of Forest Certification
identify, source,	(PEFC);
and use	• Secondary materials – reclaiming and reusing
environmentally	material arising from the demolition of existing
and socially responsible	buildings and preparation of sites for
materials	development, as well as materials from other
materials	post-consumer waste streams;
	 Embodied impact of materials – the aim should be to maximise the specification of
	major building elements to achieve an area-
	weighted rating of A or B as defined in the
	Building Research Establishment (BRE) Green
	Guide to Specification. Consideration should
	also be given to locally-sourced materials;
	 Healthy materials – where possible
	developers should specify materials that
	represent a lower risk to the health of both
	construction workers and occupants. For
	example, selecting materials with zero or low
	volatile organic compound (VOC) levels to
	provide a healthy environment for residents

Proposed Modifications to Policy 50 and Table 6.2 (PM/CC/6/D) of the Cambridge Local Plan 2014: Proposed Submission

On 25 March 2015, the Government published a Written Ministerial Statement in respect of space standards following the Housing Standards Review. This statement introduced the Government's Optional Technical Standard for internal space standards (Paragraphs 56-018-20150327 – 056-022-20150327 of the National Planning Practice Guidance and the <u>Technical housing</u> <u>standards – nationally described space standard</u> document). The Government is clear that the Optional Technical Standard should only be introduced through development plan policies if they address a clearly evidenced need; if their impact on viability has been considered; and the timing of introduction is appropriate, in accordance with the NPPF and NPPG.

The Council recognises that the provision of sufficient space within new homes is an important element of good residential design and new dwellings should provide sufficient space for basic daily activities and needs. Prior to the introduction of the Optional Technical Standard, a number of options on space standards were put forward in the Council's Issues and Options report and consulted on during June and July 2012, and in the Issues and Options 2: Part 2 report consulted on in early 2013. The option chosen for inclusion in the Cambridge Local Plan 2014: Proposed Submission originated from the London Housing Design Guide which informed the standards in the adopted London Plan (2011). As residential space standards are based on the amount of space needed for key items of furniture and circulation space within dwellings, the requirements of the Optional Technical Standard are not significantly different from those already proposed in the Cambridge Local Plan 2014: Proposed Submission.

Need

In assessing need and drawing up the policy for the Cambridge Local Plan 2014: Proposed Submission, the Council undertook research on the unit sizes of a number of approved developments within Cambridge, in order to ascertain how the proposed standards were related to development being delivered in Cambridge. Whilst the majority of the assessed schemes coming forward in the city were considered to meet or exceed the proposed standards, there was a number failing the standard. This work has been updated to reflect the requirements of the Government's Optional Technical Standard. The Council has assessed a sample of planning applications approved since 2008. The planning applications selected for further assessment were chosen on the basis of the number of bedrooms in order to allow assessment of a range of different unit types and bedrooms against the standard and on the basis of availability of full plans. The majority of Cambridge Local Plan Proposed Modifications (March 2016)

applications assessed were submitted to the Council in 2009 – 2013. In some instances, where the number of bedrooms reaches 4 and 5 bed properties, there are less planning applications available to assess against the space standard. Given the complexity of the space standard's variables, only limited information has been provided in the text here and further information will be provided to the examination as necessary. The assessment has revealed that a number of planning applications have been made for development where internal space standards are below the new national standard. In particular:

- One bedroom units: 09/0819/FUL; 12/0321/FUL; 15/1286/FUL; 12/0628/FUL; 11/0219/FUL; 15/0557/FUL; 15/0363/FUL; 13/0901/FUL; 08/0084/FUL; 09/1140/FUL; 12/0730/FUL. In one case (13/0901/FUL), the gross internal floor area of a one bed two person unit was only 66% of the required minimum. In the case of application 12/0730/FUL, the storage provision for a one bed two person unit was only 8.7% of the required minimum.
- Two bedroom units: 12/0321/FUL; 09/1140/FUL; 08/0406/FUL; 08/0084/FUL; 15/0557/FUL; 13/0901/FUL; 15/0363/FUL; 12/0730/FUL; 11/0219/FUL; 09/0403/REM; 11/1294/FUL; 09/1000/REM; 12/0113/FUL. In respect of gross internal floor area, planning application 13/0901/FUL for a two bed four person unit was 82.7% of the required minimum. In the case of application 12/0730/FUL, the storage provision for a two bed four person unit was only 28% of the required minimum.
- Three bedroom units: 15/0695/FUL; 11/0219/FUL; 09/0403/REM; 09/1000/REM; 09/1140/FUL; 14/0978/FUL; 11/1294/FUL. In the case of planning application 09/1000/REM for a three bed five person unit, the gross internal floor area was 82.8% of the required minimum. In terms of the minimum internal storage area, planning application 12/0730/FUL provided only 28% of the required minimum.
- Four bedroom units: 14/0978/FUL; 09/1140/FUL; 12/1537/FUL; 15/0363/FUL; 10/0561/FUL; 14/1634/FUL. All of the assessed four bedroom units exceeded the minimum gross internal floor area. However, in respect of storage, planning applications 10/0561/FUL and 09/1140/FUL (for four bedroom eight person and seven person units respectively) provided only 37.7% of the required minimum.

There has therefore been a pattern of applications for planning permission being submitted for development which departs from the national minimum space standards. It is therefore considered that there is a clear justification and need in Cambridge for a policy to secure that the national minimum standards are met in new development.

Viability

In relation to viability, the Council originally commissioned viability work on the delivery of affordable housing and for the Community Infrastructure Levy which included minimum internal space standards for a range of dwelling units based on the London Plan standard in order to help test that building to this standard would be viable. The Council has commissioned an update to its viability work to assess the Government's Optional Technical Standard requirements. This update (2015)³ by Dixon Searle has shown that the inclusion of the Governments Optional Technical Standard requirements are not likely to impact on the viability of development.

Timing

With reference to the timing of introduction of the Optional Technical Standard, the development industry has already been aware of the Council's intention to introduce minimum internal space standards for some time. Whilst the Council intended to introduce standards as set in the Cambridge Local Plan 2014: Proposed Submission, these proposed standards are not significantly different from those proposed in the Government's optional national space standard. Not only were a large number of developers directly consulted on the Issues and Options, Issues and Options 2 and Proposed Submission stages of plan-making, but a number of agents and developers responded to consultations. All stages of plan-making for the emerging Local Plan have included questions, issues and options or policies pertaining to internal space standards. Furthermore, planning officers are informally using the Government's optional national space standard already to assess development proposals where schemes appear to represent overdevelopment. Whilst the optional national space standard is not used at this stage by the Council to refuse planning applications, it is proving to be a helpful indicator for both planning officers and developers in terms of design and layout of schemes at pre-application stage.

The modifications below address the Government's Optional Technical Standard:

Policy 50: Residential space standards

Internal residential space standards

New residential units will be permitted where their gross internal floor areas meet or exceed the residential space standards set out in the table below: the

³ RD/MC/090

Cambridge Local Plan Proposed Modifications (March 2016)

<u>Government's Technical housing standards – nationally described space</u> <u>standard (2015)⁴</u>

The Internal design standard requires that:

- a. the dwelling provides at least the gross internal floor area and built-in storage area set out in Table 1 below
- b. a dwelling with two or more bedspaces has at least one double (or twin) bedroom
- c. in order to provide one bedspace, a single bedroom has a floor area of at least 7.5m² and is at least 2.15m wide
- <u>d.</u> in order to provide two bedspaces, a double (or twin bedroom) has a floor area of at least 11.5m²
- e. <u>one double (or twin bedroom) is at least 2.75m wide and every other</u> <u>double (or twin) bedroom is at least 2.55m wide</u>
- <u>f.</u> any area with a headroom of less than 1.5m is not counted within the Gross Internal Area unless used solely for storage (if the area under the stairs is to be used for storage, assume a general floor area of 1m² within the Gross Internal Area)
- g. any other area that is used solely for storage and has a head room of 900-1500mm (such as under eaves) is counted at 50% of its floor area, and any area lower than 900mm is not counted at all
- h. a built-in wardrobe counts towards the Gross Internal Area and bedroom floor area requirements, but should not reduce the effective width of the room below the minimum widths set out above. The built-in area in excess of 0.72m² in a double bedroom and 0.36m² in a single bedroom counts towards the built-in storage requirement
- i. the minimum floor to ceiling height is 2.3m for at least 75% of the Gross Internal Area

Designed	Dwelling type	Unit size
occupancy		in sq m
Flats		
1 bedspace	Studio	37
2 bedspaces	1 bed flat	50
3 bedspaces	2 bed flat	61
4 bedspaces	2 bed flat	70
4 bedspaces	3 bed flat	74
5 bedspaces	3 bed flat	86
5 bedspaces	4 bed flat	90
6 bedspaces	4 bed flat	99

⁴ Or successor document

2 storey houses		
4 bedspaces	2 bed	83
4 bedspaces	3 bed	87
5 bedspaces	3 bed	96
5 bedspaces	4 bed	100
6 bedspaces	4 bed	107
3 storey houses		
5 bedspaces	3 bed	102
5 bedspaces	4 bed	106
6 bedspaces	4 bed	113
7 bedspaces	4 bed	123
а		

ble 6.2 - Minimum gross internal floor areas and storage (m²) Number of bedrooms(b)

Number of bedrooms (b)	Number of bed spaces (persons)	1 storey dwellings	2 storey dwellings	3 storey dwellings	Built-in storage
1b	1р	39 (37) ⁵			1.0
	2р	50	58		1.5
2b	Зр	61	70		2.0
	4p	70	79		
3b	4р	74	84	90	
	5р	86	93	99	2.5
	6р	95	102	108	
4b	5р	90	97	103	
	6р	99	106	112	3.0
	7р	108	115	121	0.0
	8р	117	124	130	
5b	6р	103	110	116	3.5

⁵ Where a one person flat has a shower room rather than a bathroom, the floor area may be reduced from 39m² to 37m² Cambridge Local Plan Proposed Modifications (March 2016)

	7р	112	119	125	
	8p	121	128	134	
6b	7р	116	123	129	4.0
	8p	125	132	138	

Further detail on how to apply this standard can be found by referring to the technical housing standards – nationally described space standard $(2015)^6$

In order to ensure reasonable living conditions, residential development should have reasonable room sizes and convenient and efficient room layouts to meet the changing needs of residents over their lifetimes. Such development will:

- a. have minimum bedroom sizes for single and double bedrooms of 7.5 sq m and 11.5 sq m respectively;
- b. any room designated on plan as a study will need to be of at least the size of a single bedroom; and
- c. rooms will have a minimum headroom of 2.1m in order to allow for reasonable levels of storage and a sense of space. Any floorspace where the ceiling height is less than 2.1m will not count towards the gross internal floor area.

Applicants should state the number of bedspaces/occupiers a home is designed to accommodate rather than simply the number of bedrooms. When designing homes for more than six people/bedspaces, developers should allow approximately 10 sq m per additional bedspace/person.

External residential space standards

All new residential units will be expected to have direct access to an area of private amenity space. The form of amenity space will be dependent on the form of housing and could include a private garden, roof garden, balcony, glazed winter garden or ground-level patio with defensible space from any shared amenity areas. In providing appropriate amenity space, development should:

<u>j.</u> d. consider the location and context of the development, including the character of the surrounding area;

⁶ Or successor document

Cambridge Local Plan Proposed Modifications (March 2016)

- <u>k.</u> e. take into account the orientation of the amenity space in relation to the sun at different times of year;
- <u>I.</u> f. address issues of overlooking and enclosure, which may otherwise impact detrimentally on the proposed dwelling and any neighbouring dwellings; and
- <u>m.</u> g. design the amenity space to be of a shape, size and location to allow effective and practical use of and level access to the space by residents.

Proposed Modifications to Appendix B: Proposals Schedule of the Cambridge Local Plan 2014: Proposed Submission re: site R47 Land north of Cherry Hinton (PM/CC/B/A)

Delete allocation for R40. Replace with new allocation R47, to be added as new row below R45 reading as shown in the proposals schedule extract below.

Site	Address	Area (ha)	Existing Uses	Capacity		lanning tatus
R40	Land north of Teversham Drift	8.79	Agricultural	351 dwellings 40-dph	Airport Safeguarding Zone Open space requirements to reflect location in an area of accessible open space deficiency Site will need careful review of highway	Allocated within the Cambridge East AAP Local Plan re- allocation
<u>R47</u>	Land north of Teversham Drift	31.00	Agricultural and airport uses	780 40 dph	access Surface water flooding requires remediation Within the Airport Safeguarding Zone Open space requirements to reflect location in an area of accessible open space deficiency Site will need careful review of highway access Noise and odour from Airport Fire Training Centre, which	within the Cambridge East AAP 2008

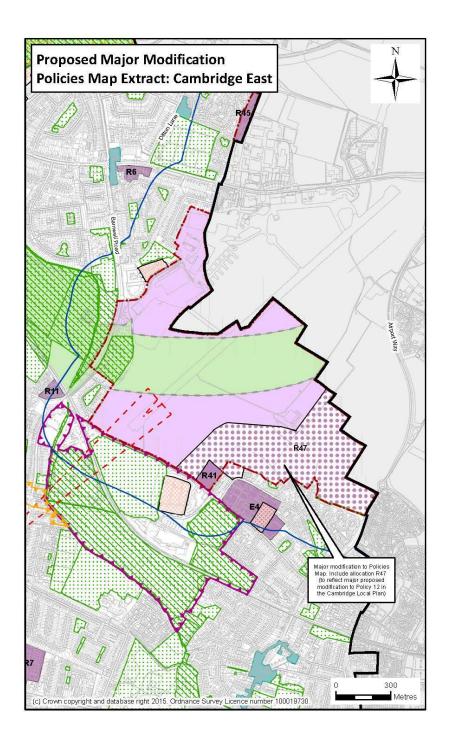
		<u>is adjacent to</u> the site.	

Proposed Modifications to Appendix B: Proposals Schedule of the Cambridge Local Plan 2014: Proposed Submission re: site GB2 Land south of Worts' Causeway (PM/CC/B/B)

Amend allocation for GB2 to include Newbury Farm. The site size increases from 6.8 hectares to 7.7 hectares.

Site	Address	Area (ha)	Existing uses	Capacity	Provisional issues identified	Planning status
Resid	ential					
GB2	Land south of Worts' Causeway	6.8 <u>7.7</u>	Agricultural	230 dwellings 45 dph	 Archaeological investigation required Consider on-site community and service provision, jointly with GB1 Access onto Worts' Causeway Single access onto Babraham Road Retain existing permissive footpath on west edge of site 	 New local plan allocation

Proposed Modifications to Cambridge Draft Submission Policies Map – July 2013 (PM/CC/Policies Map/A)



Legend
Proposed Extension to Area of Major Change
New Proposal Site
Cambridge City Boundary
Conservation Area
Protected Open Space
Open Space - North West Cambridge Area Action Plan
Site of Special Scientific Interest
City Wildlife, County Wildlife and Local Nature Reserve
Green Belt
Strategic District Heating Area
Cambridge Airport Public Safety Zone
City Centre
Primary Shopping Frontage
Secondary Shopping Frontage
Primary Shopping Area
District, Local or Neighbourhood Centre
Protected Industrial Site
Indicative Boundary of National Geological Interest (inc. 10m buffer)
Proposal Site
Major Development - North West Cambridge Area Action Plan
City Safeguarded Land
Opportunity Area
Area of Major Change
Area Action Plan
MINERAL AND WASTE SAFEGUARDING
Mineral Safeguarding Area - Sand and Gravel
Allocation
Area of Search
Existing Site
Transport Safeguarding Area
Waste Consultation Area
Waste Water Treatment Works Safeguarding Area

Proposed Modifications to Cambridge Draft Submission Policies Map – July 2013 (PM/CC/Policies Map/B)

