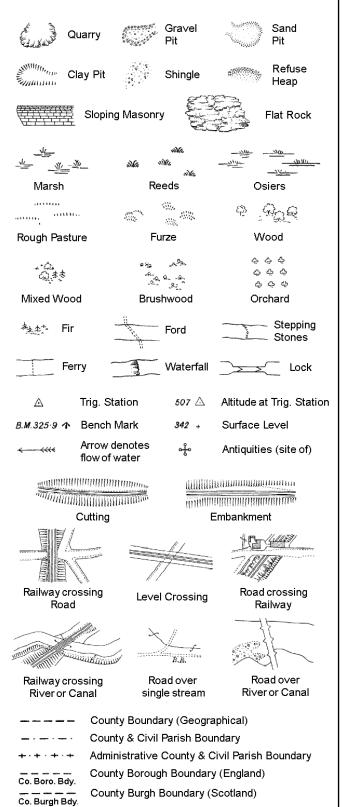
# **Historical Mapping Legends**

### **Ordnance Survey County Series and** Ordnance Survey Plan 1:2,500



B.R.

E.P

F.B.

M.S

Bridle Road

Foot Bridge

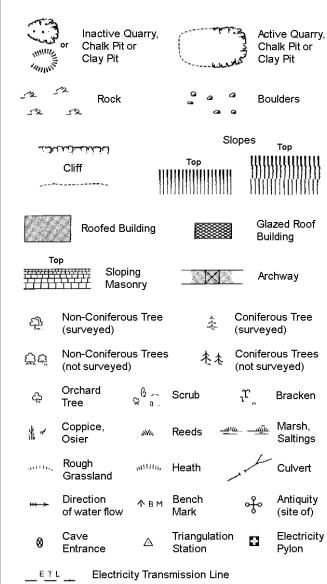
Mile Stone

M.P.M.R. Mooring Post or Ring

Electricity Pylor

Guide Post or Board

### Ordnance Survey Plan, Additional SIMs and Large-Scale National Grid Data 1:2,500 and **Supply of Unpublished Survey Information** 1:2,500 and 1:1,250



,	-	_	
вн	Beer House	Р	Pillar, Pole or Post
BP, BS	Boundary Post or Stone	PO	Post Office
Cn, C	Capstan, Crane	PC	Public Convenience
Chy	Chimney	PH	Public House
D Fn	Drinking Fountain	Pp	Pump
EIP	Electricity Pillar or Post	SB, S Br	Signal Box or Bridge
FAP	Fire Alarm Pillar	SP, SL	Signal Post or Light
FB	Foot Bridge	Spr	Spring
GP	Guide Post	Tk	Tank or Track
Н	Hydrant or Hydraulic	TCB	Telephone Call Box
LC	Level Crossing	TCP	Telephone Call Post
MH	Manhole	Tr	Trough
MP	Mile Post or Mooring Post	WrPt,WrT	Water Point, Water Tap
MS	Mile Stone	W	Well
NTL	Normal Tidal Limit	Wd Pp	Wind Pump

County Boundary (Geographical)

Admin. County or County Bor. Boundary

Symbol marking point where boundary

County & Civil Parish Boundary

Civil Parish Boundary

mereing changes

London Borough Boundary

L B Bdy

Police Call Box

Telephone Call Box

Signal Post

Pump

Sluice

Spring

Trough Well

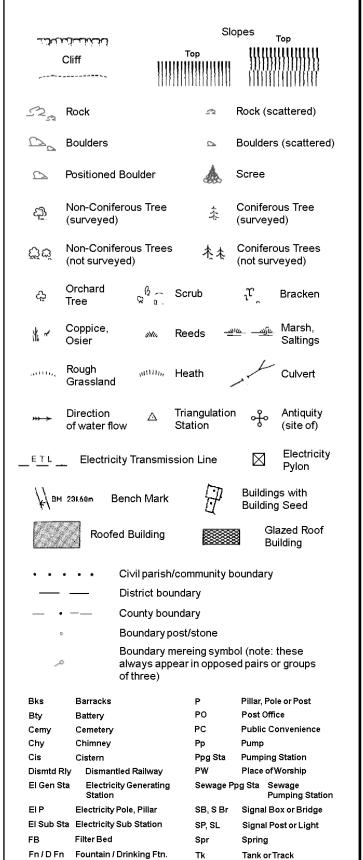
S.P

T.C.B

Sl.

 $T_T$ 

# 1:1,250



Gas Valve Compound

Mile Post or Mile Stone

Gas Governer

**Guide Post** 

Manhole

GVC

Tr

Wd Pp

Wks

Trough

Wind Pump

Wr Pt. Wr T Water Point, Water Tap

Works (building or area)

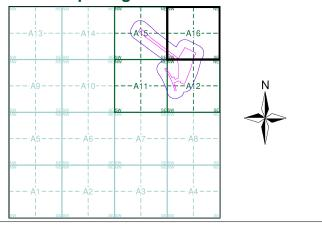
# **Envirocheck**®

LANDMARK INFORMATION GROUP

### **Historical Mapping & Photography included:**

Scale	Date	Pg
1:2,500	1887	2
1:2,500	1903	3
1:2,500	1927	4
1:1,250	1971	5
1:2,500	1972	6
1:1,250	1979 - 1988	7
1:1,250	1985 - 1992	8
1:1,250	1988	9
1:1,250	1993	10
1:1,250	1994	11
1:1,250	1996	12
	1:2,500 1:2,500 1:1,250 1:2,500 1:1,250 1:1,250 1:1,250 1:1,250 1:1,250	1:2,500 1887 1:2,500 1903 1:2,500 1927 1:1,250 1971 1:2,500 1972 1:1,250 1979 - 1988 1:1,250 1985 - 1992 1:1,250 1988 1:1,250 1993 1:1,250 1994

### **Historical Map - Segment A16**



#### **Order Details**

Order Number: 290270295\_1\_1 05425/D Customer Ref: National Grid Reference: 547100, 260770 Slice: 9.58

Site Area (Ha): Search Buffer (m):

Site Details

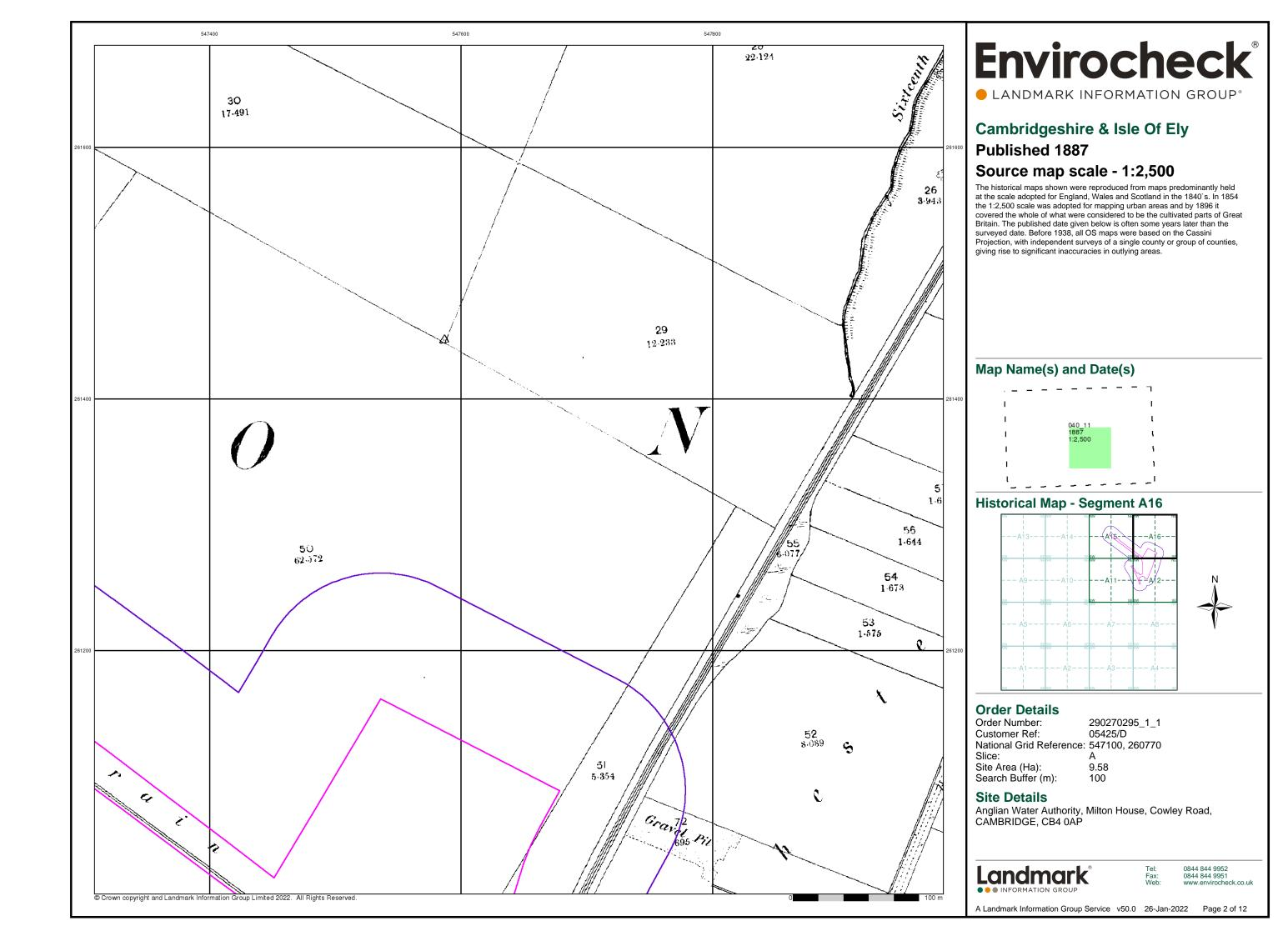
Anglian Water Authority, Milton House, Cowley Road, CAMBRIDGE, CB4 0AP

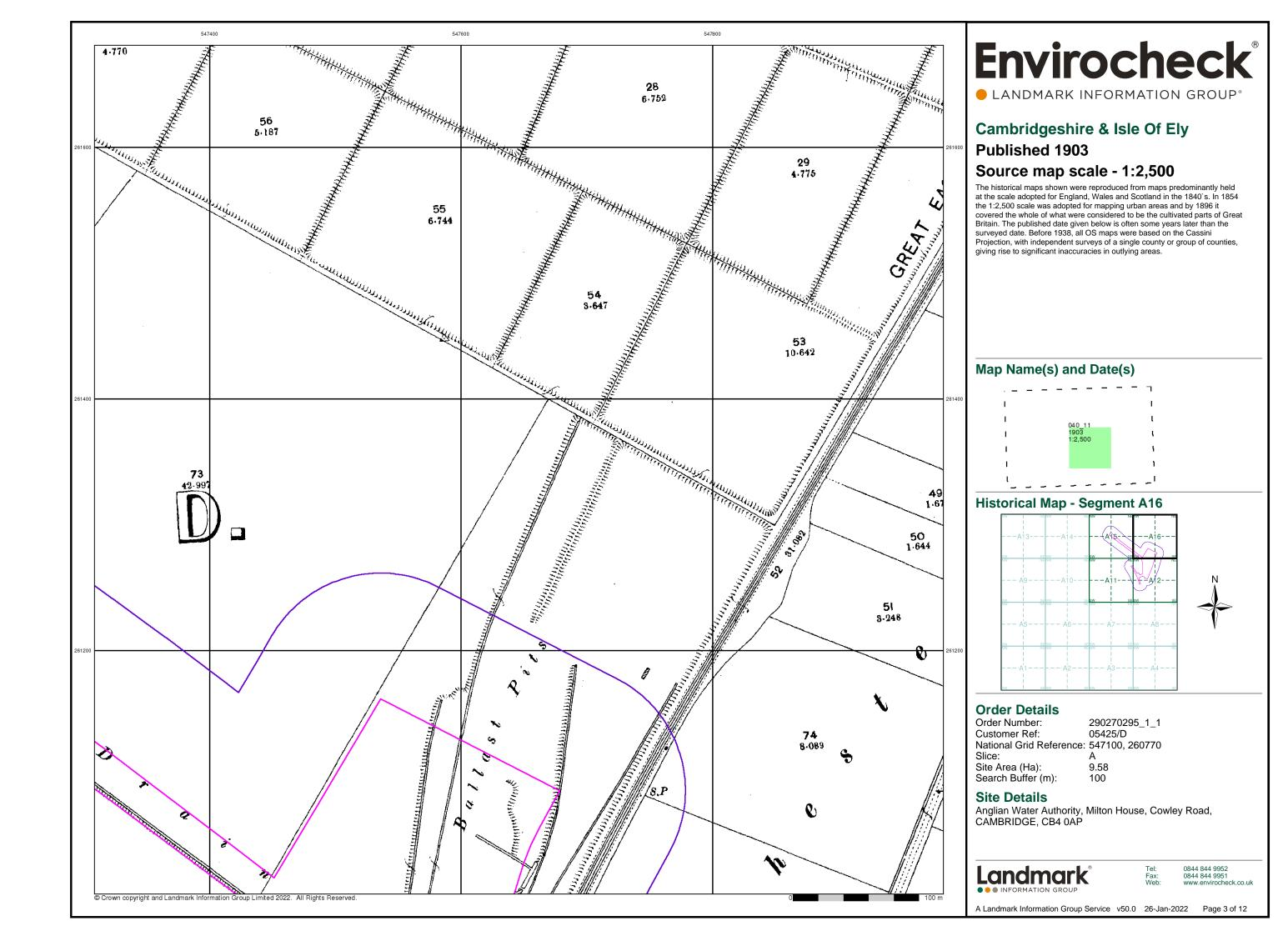
100

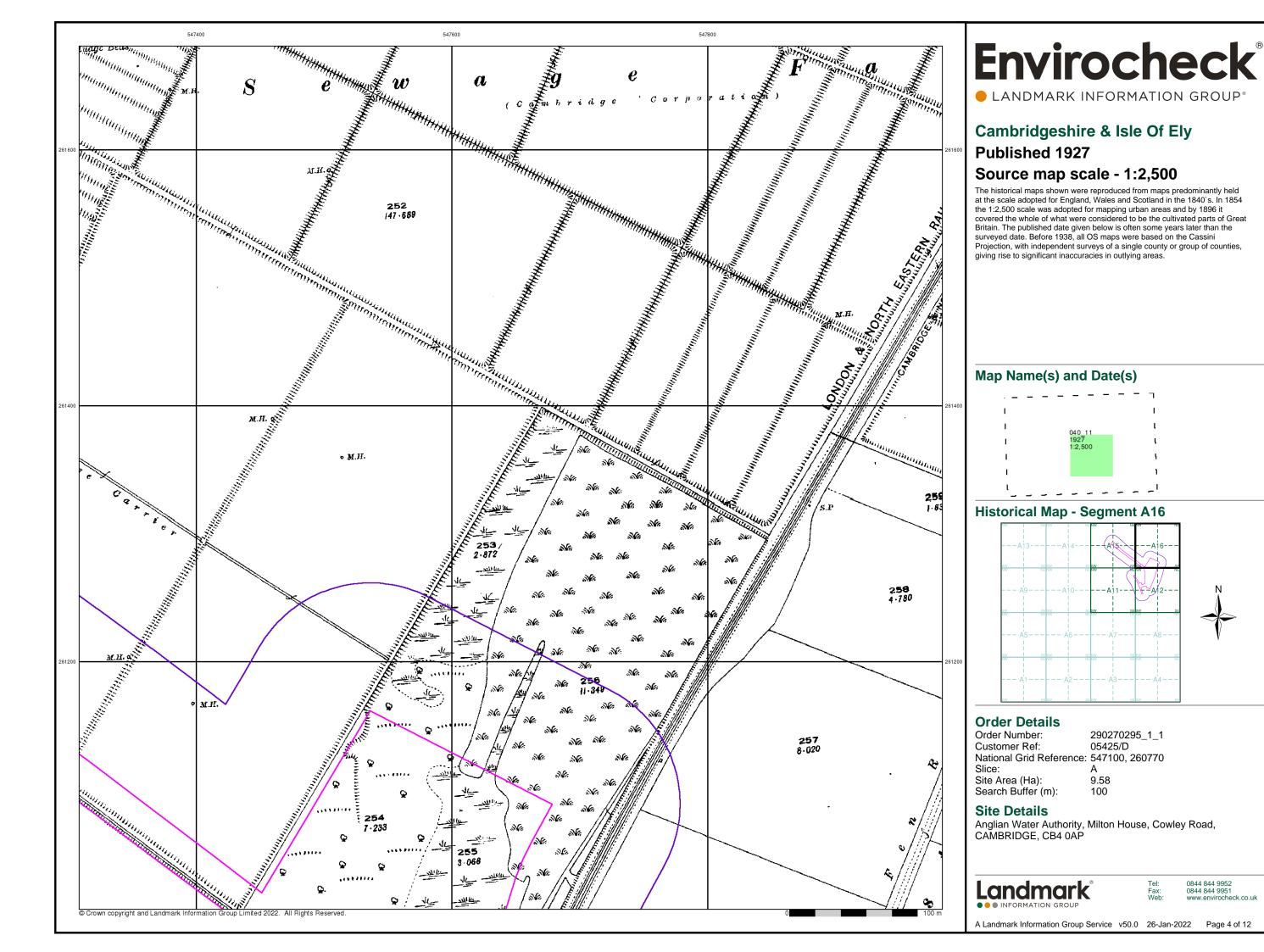


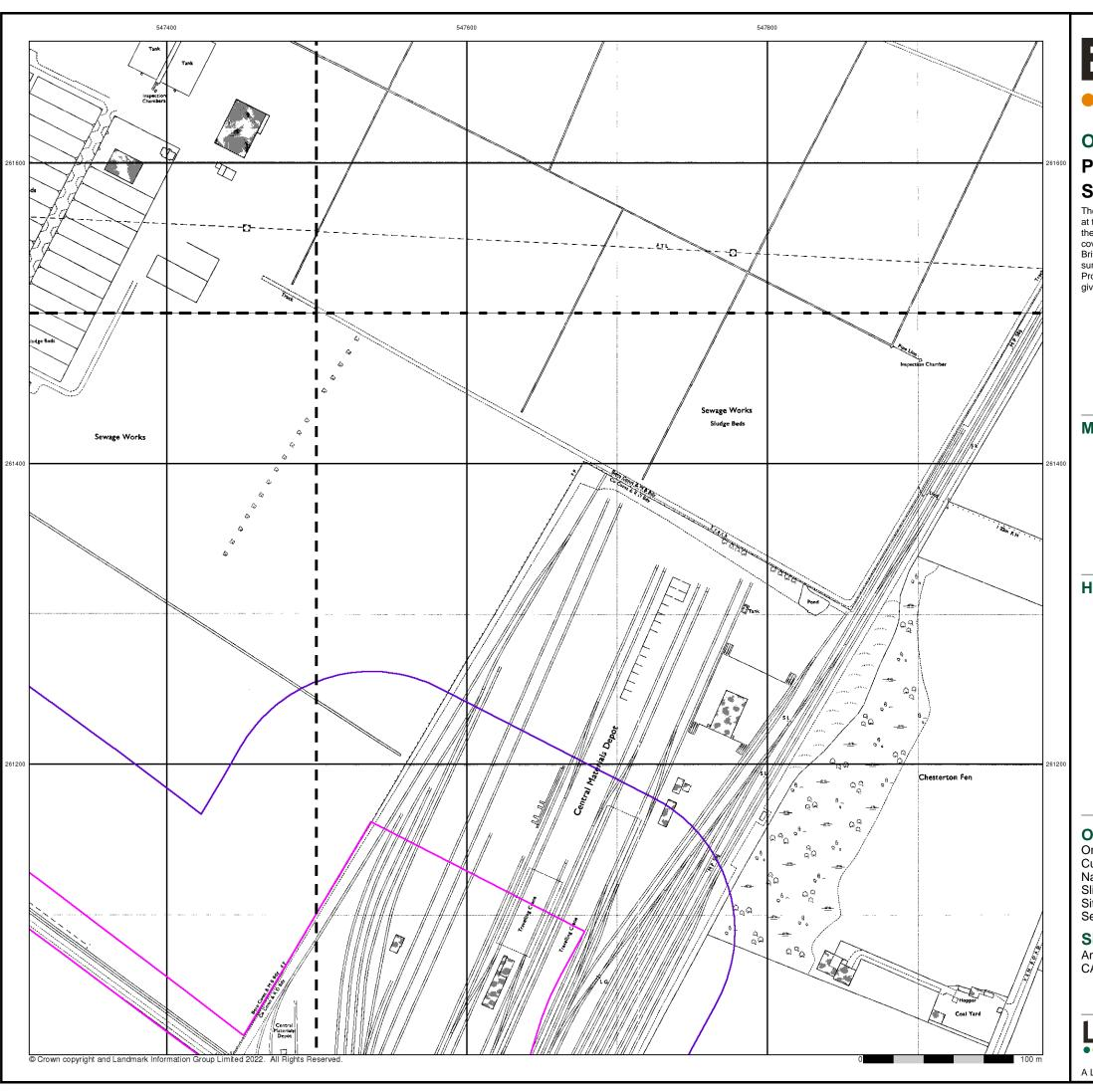
0844 844 9952 0844 844 9951

A Landmark Information Group Service v50.0 26-Jan-2022 Page 1 of 12









# **Envirocheck**®

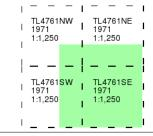
LANDMARK INFORMATION GROUP®

### Ordnance Survey Plan Published 1971

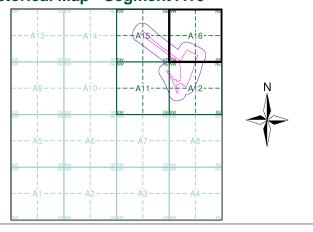
### Source map scale - 1:1,250

The historical maps shown were reproduced from maps predominantly held at the scale adopted for England, Wales and Scotland in the 1840's. In 1854 the 1:2,500 scale was adopted for mapping urban areas and by 1896 it covered the whole of what were considered to be the cultivated parts of Great Britain. The published date given below is often some years later than the surveyed date. Before 1938, all OS maps were based on the Cassini Projection, with independent surveys of a single county or group of counties, giving rise to significant inaccuracies in outlying areas.

### Map Name(s) and Date(s)



### **Historical Map - Segment A16**



#### **Order Details**

Order Number: 290270295\_1\_1 Customer Ref: 05425/D National Grid Reference: 547100, 260770

Slice:

Site Area (Ha): 9.58 Search Buffer (m): 100

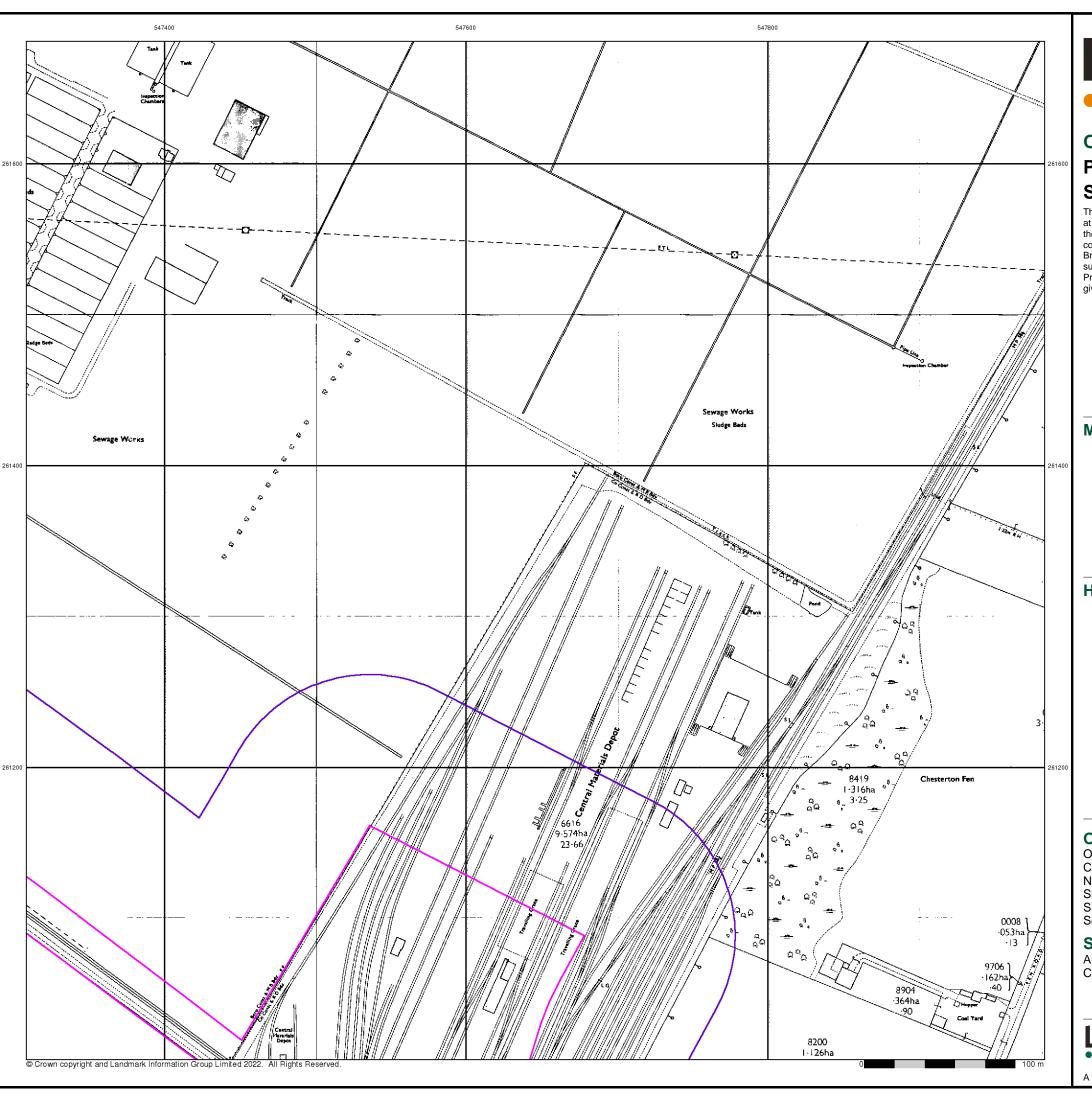
#### **Site Details**

Anglian Water Authority, Milton House, Cowley Road, CAMBRIDGE, CB4 0AP

Landmark INFORMATION GROUP

Tel: 0844 844 9952 Fax: 0844 844 9951 Web: www.envirocheck.co.uk

A Landmark Information Group Service v50.0 26-Jan-2022 Page 5 of 12



# **Envirocheck®**


LANDMARK INFORMATION GROUP®

# **Ordnance Survey Plan**

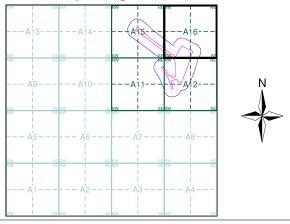
### Published 1972 Source map scale - 1:2,500

The historical maps shown were reproduced from maps predominantly held at the scale adopted for England, Wales and Scotland in the 1840's. In 1854 the 1:2,500 scale was adopted for mapping urban areas and by 1896 it covered the whole of what were considered to be the cultivated parts of Great Britain. The published date given below is often some years later than the surveyed date. Before 1938, all OS maps were based on the Cassini Projection, with independent surveys of a single county or group of counties, giving rise to significant inaccuracies in outlying areas.

### Map Name(s) and Date(s)



### **Historical Map - Segment A16**



#### **Order Details**

Order Number: 290270295\_1\_1 Customer Ref: 05425/D National Grid Reference: 547100, 260770 Slice:

Site Area (Ha): Search Buffer (m): 9.58 100

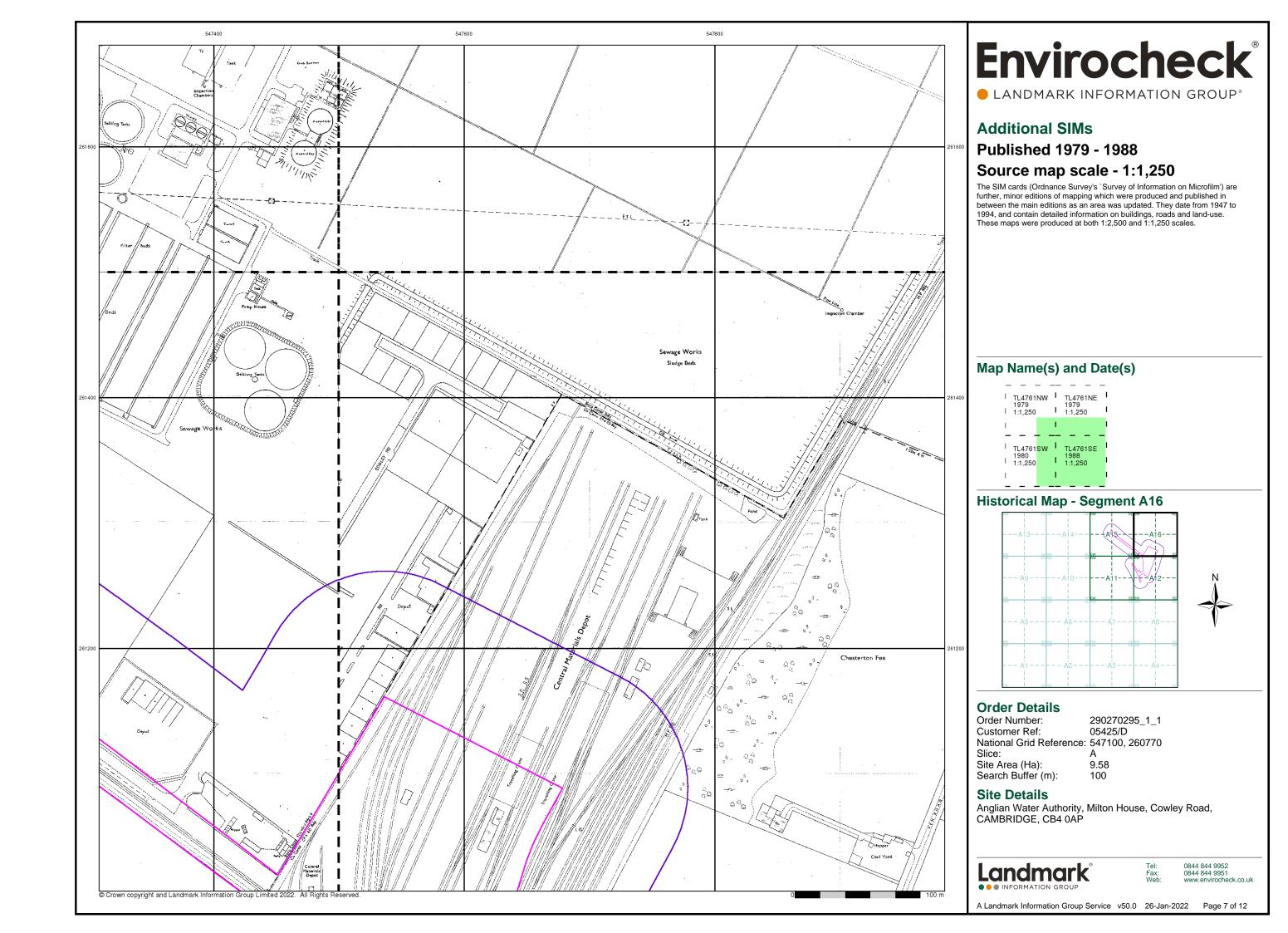
#### **Site Details**

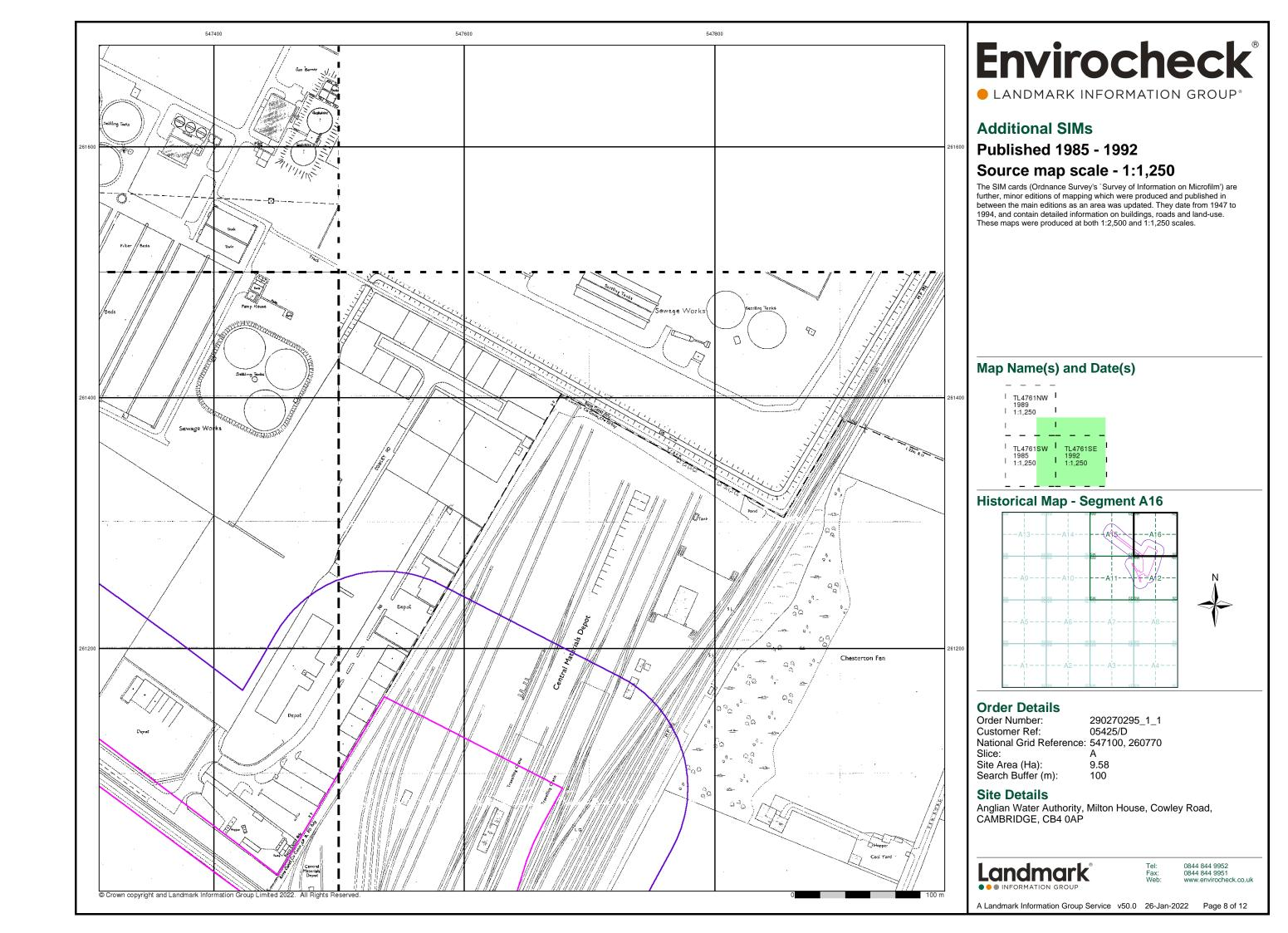
Anglian Water Authority, Milton House, Cowley Road, CAMBRIDGE, CB4 0AP

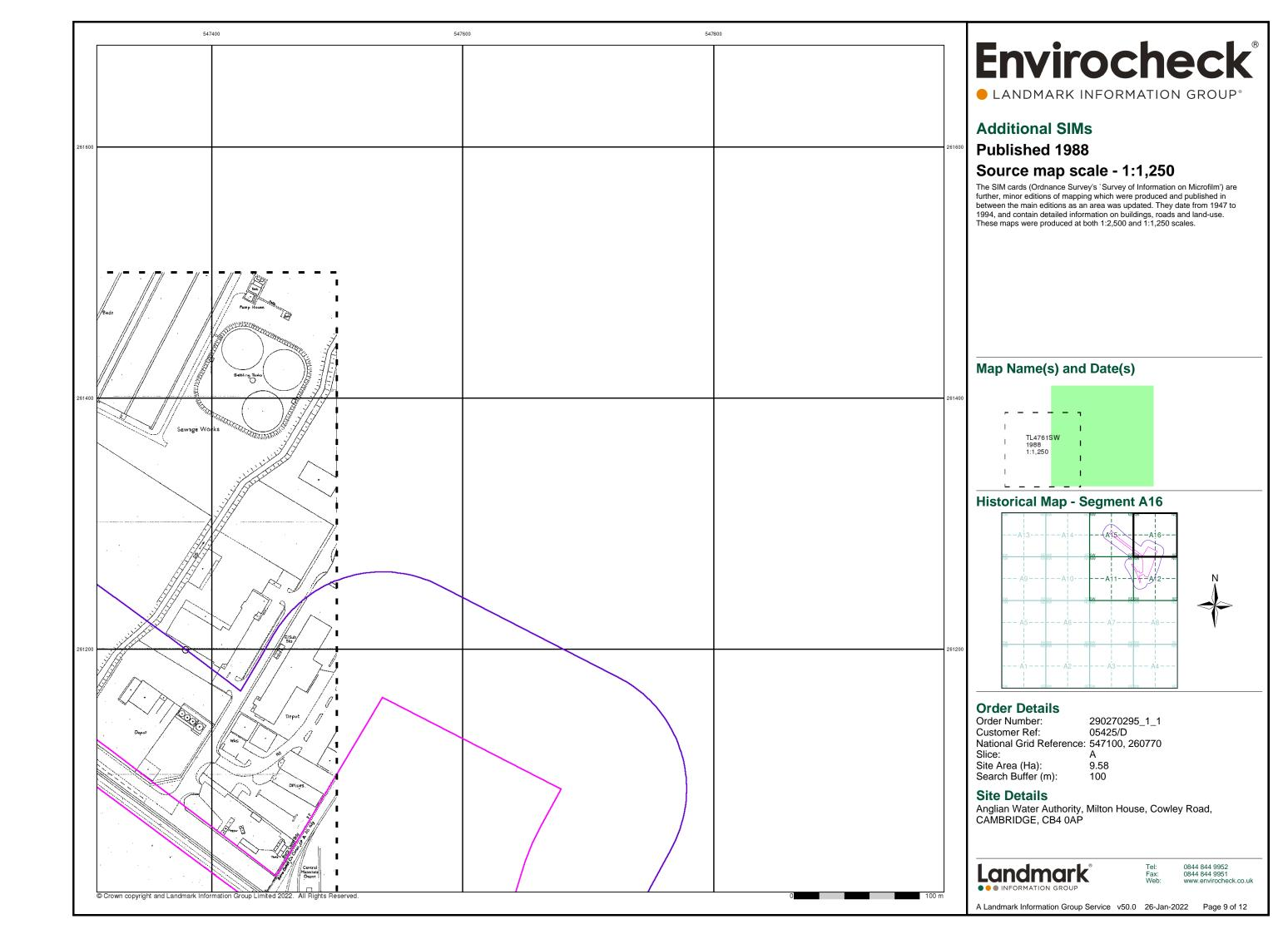
Landmark

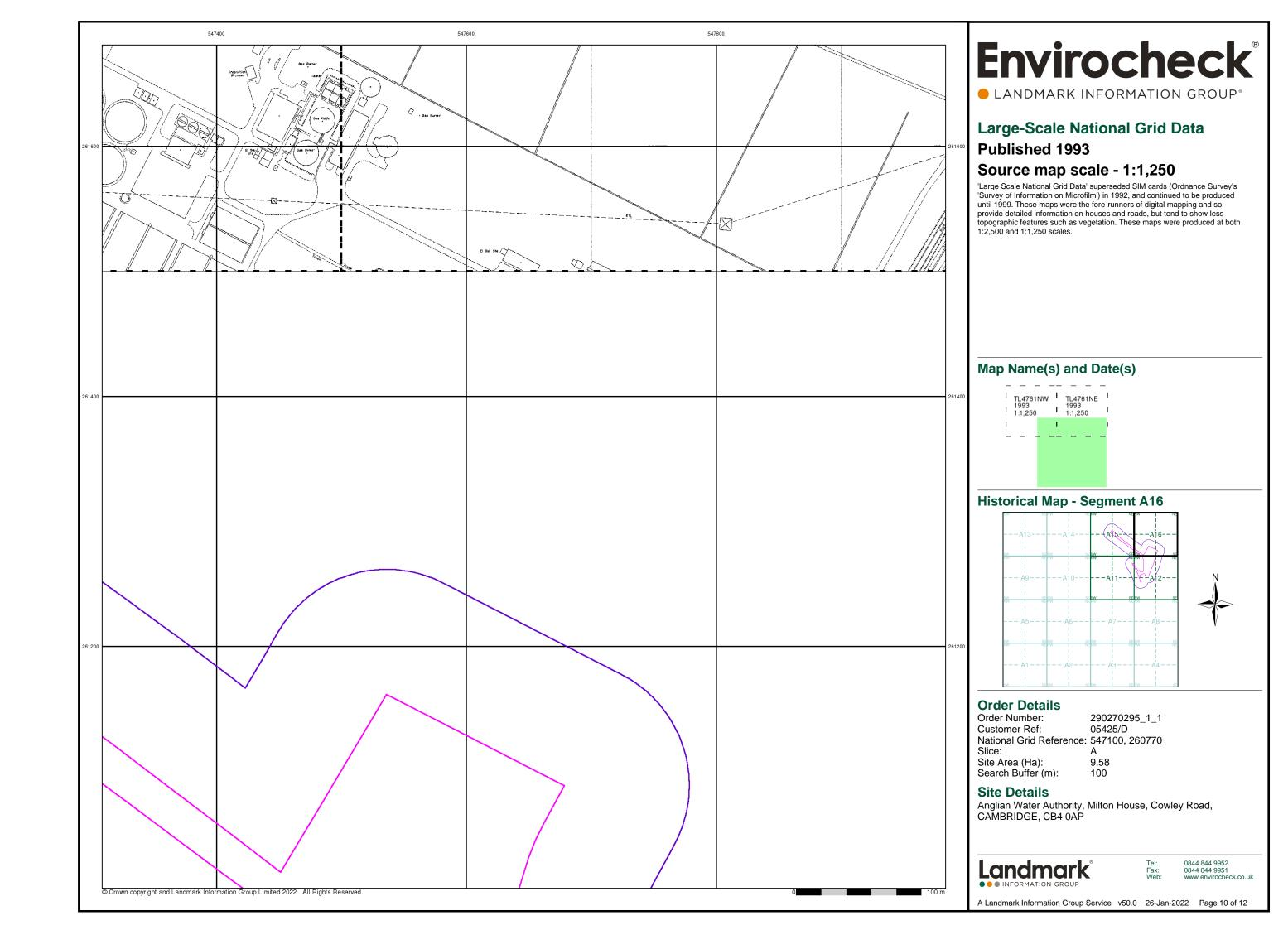
0844 844 9951 www.envirocheck.co.uk

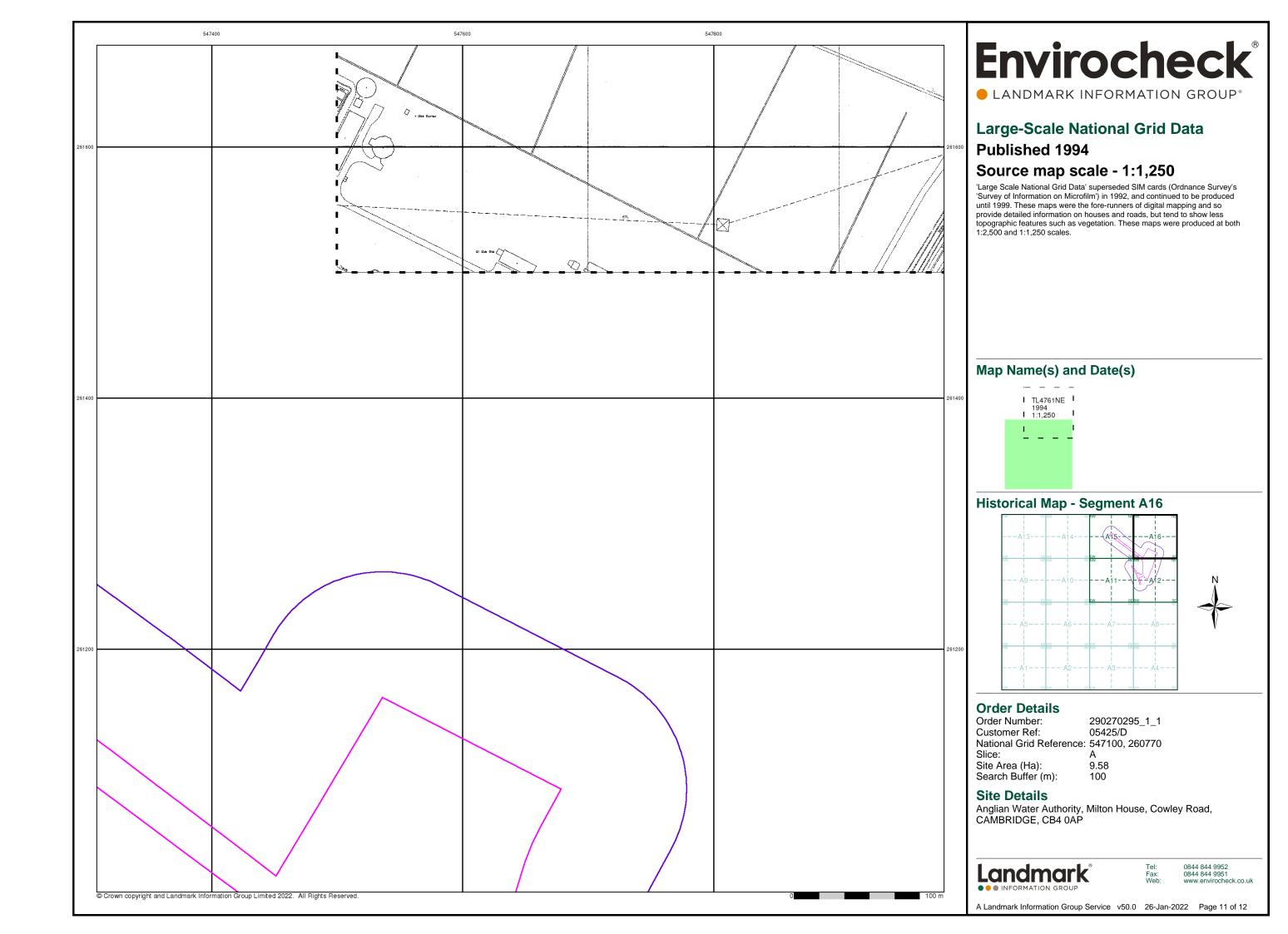
A Landmark Information Group Service v50.0 26-Jan-2022 Page 6 of 12














# **Envirocheck®**

LANDMARK INFORMATION GROUP®

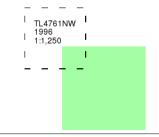
### **Large-Scale National Grid Data**

### **Published 1996**

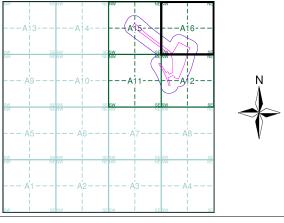
### Source map scale - 1:1,250

'Large Scale National Grid Data' superseded SIM cards (Ordnance Survey's 'Survey of Information on Microfilm') in 1992, and continued to be produced until 1999. These maps were the fore-runners of digital mapping and so provide detailed information on houses and roads, but tend to show less topographic features such as vegetation. These maps were produced at both 1:2,500 and 1:1,250 scales.

### Map Name(s) and Date(s)



### **Historical Map - Segment A16**





Order Number: 290270295\_1\_1 Customer Ref: 05425/D National Grid Reference: 547100, 260770

Slice:

Site Area (Ha): 9.58 Search Buffer (m): 100

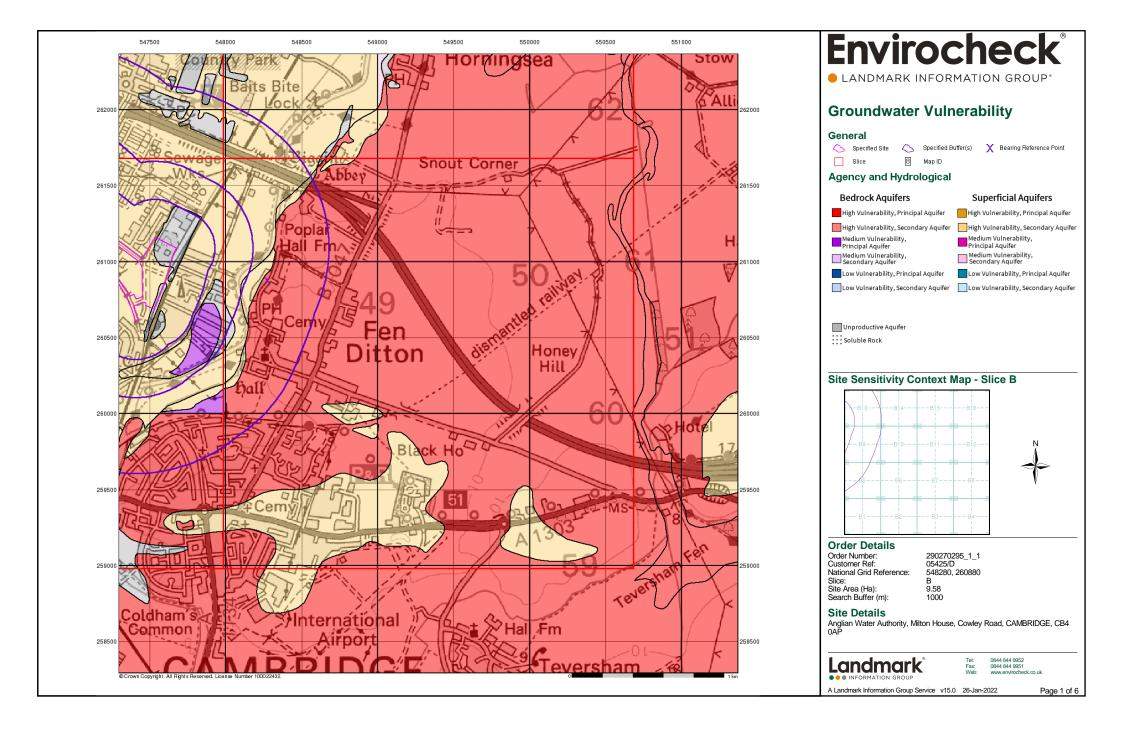
#### **Site Details**

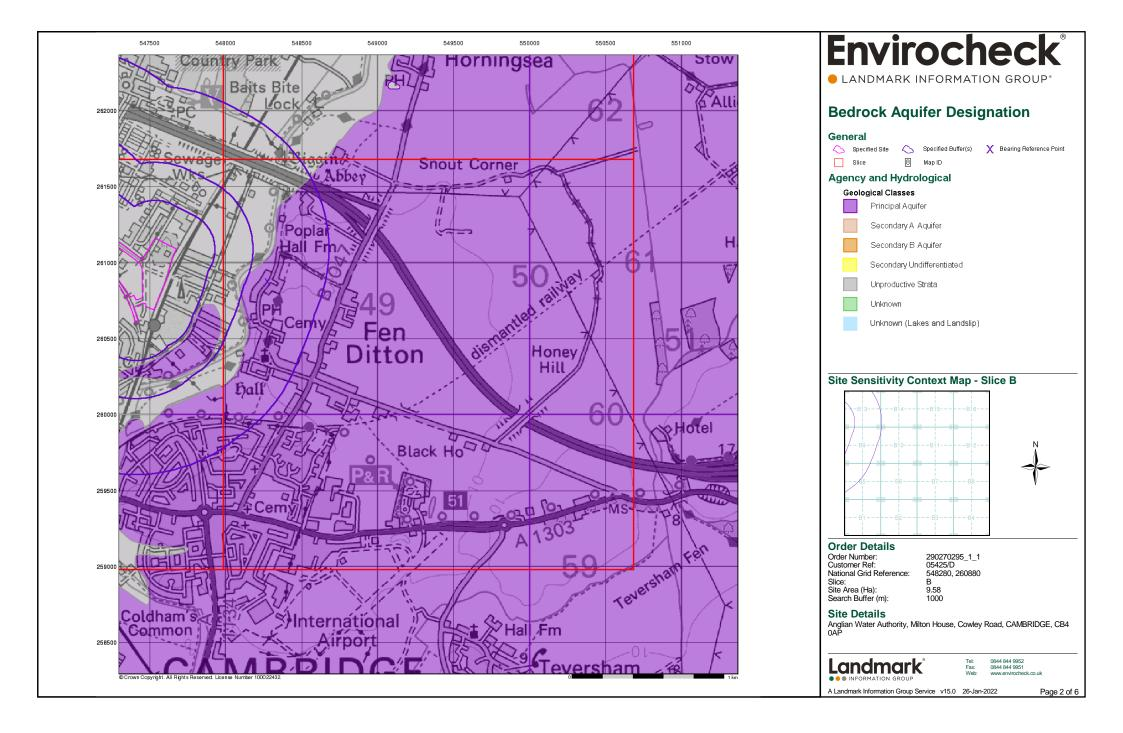
Anglian Water Authority, Milton House, Cowley Road, CAMBRIDGE, CB4 0AP

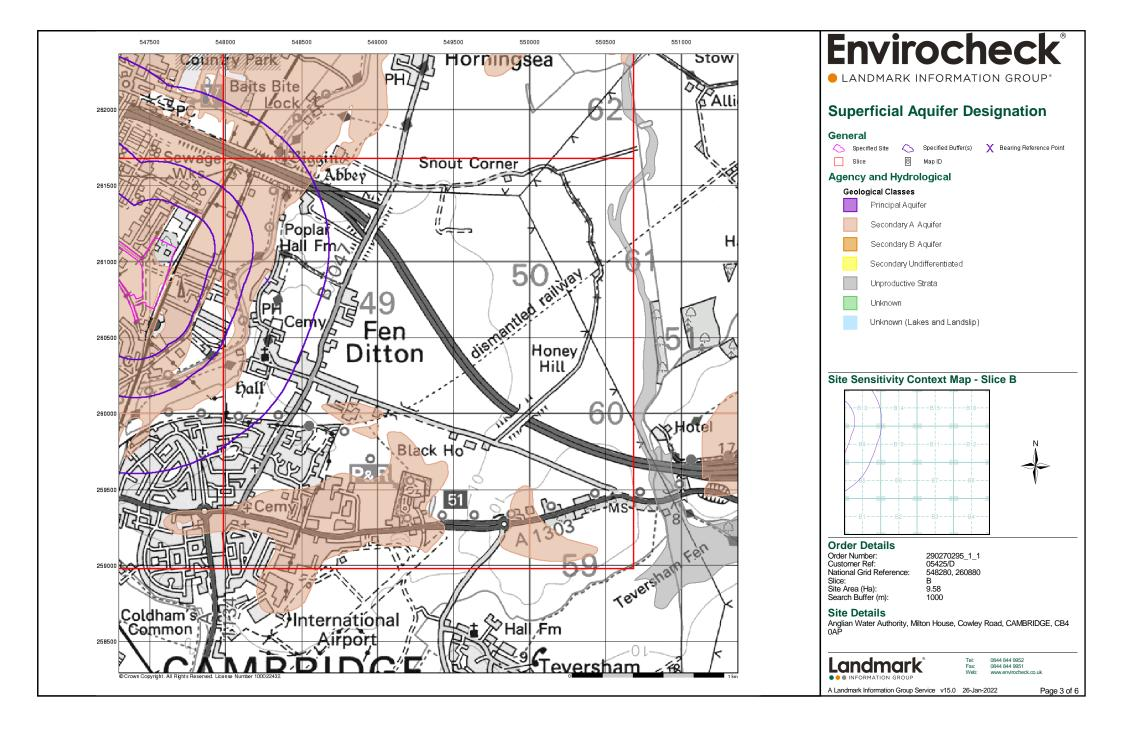


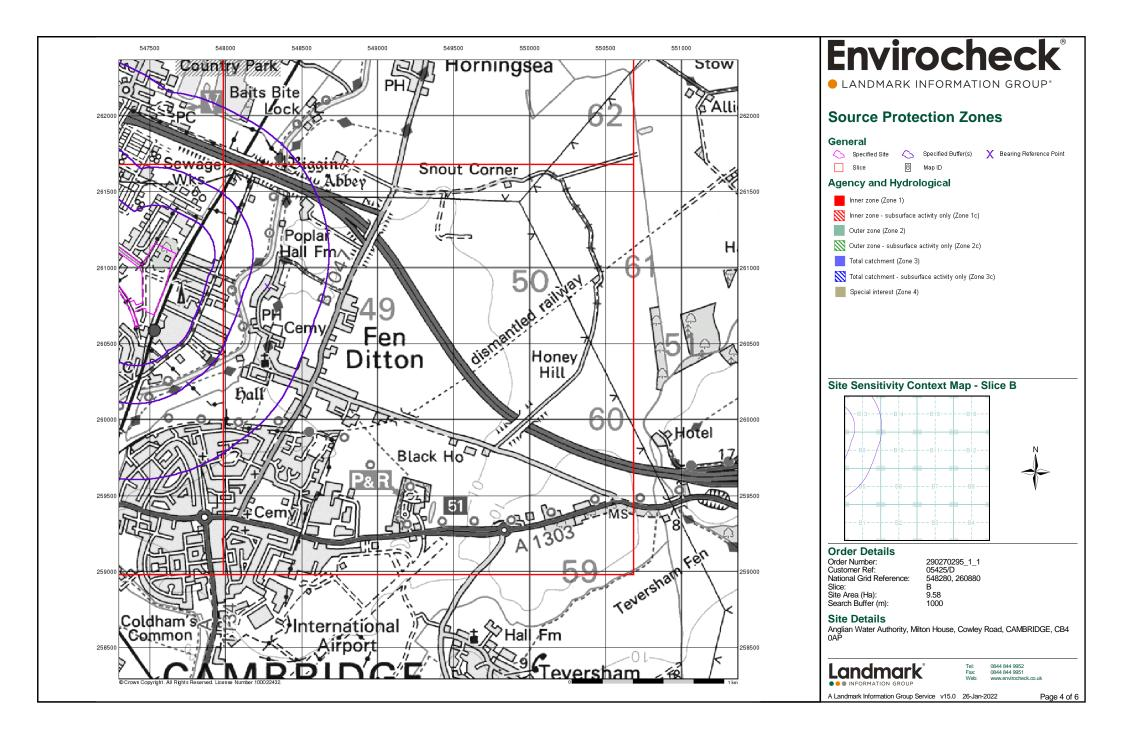
el: 0844 844 9952 ax: 0844 844 9951 'eb: www.envirocheck.co.uk

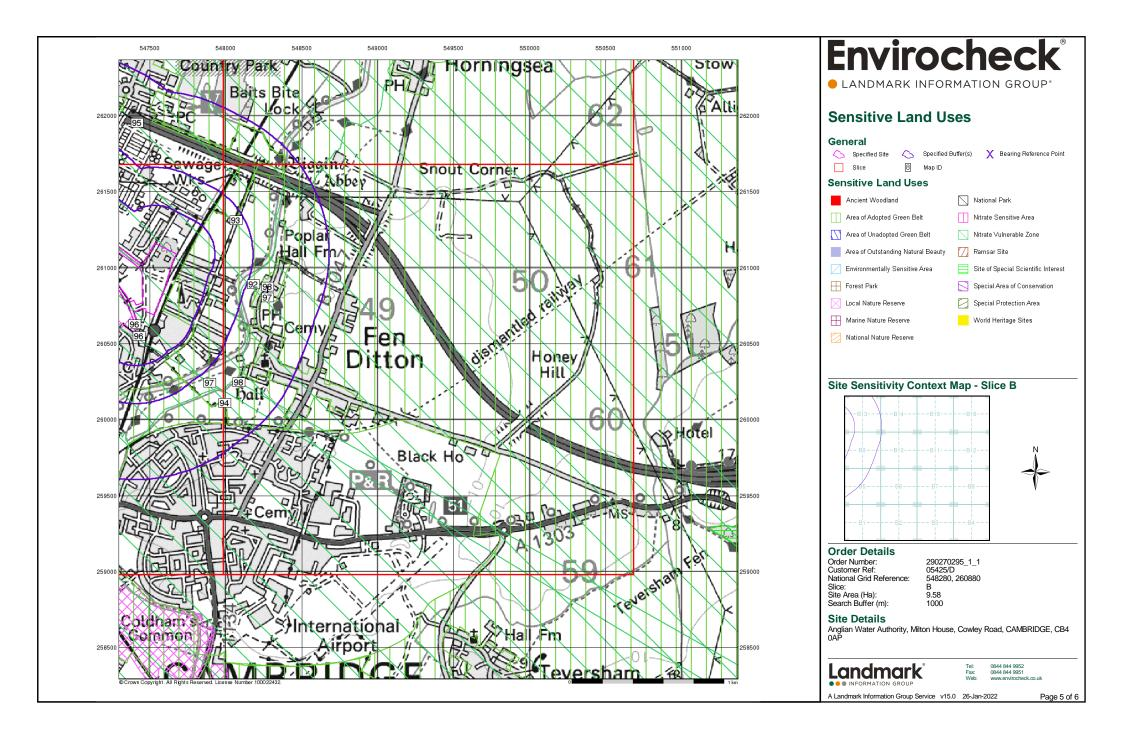
A Landmark Information Group Service v50.0 26-Jan-2022 Page 12 of 12

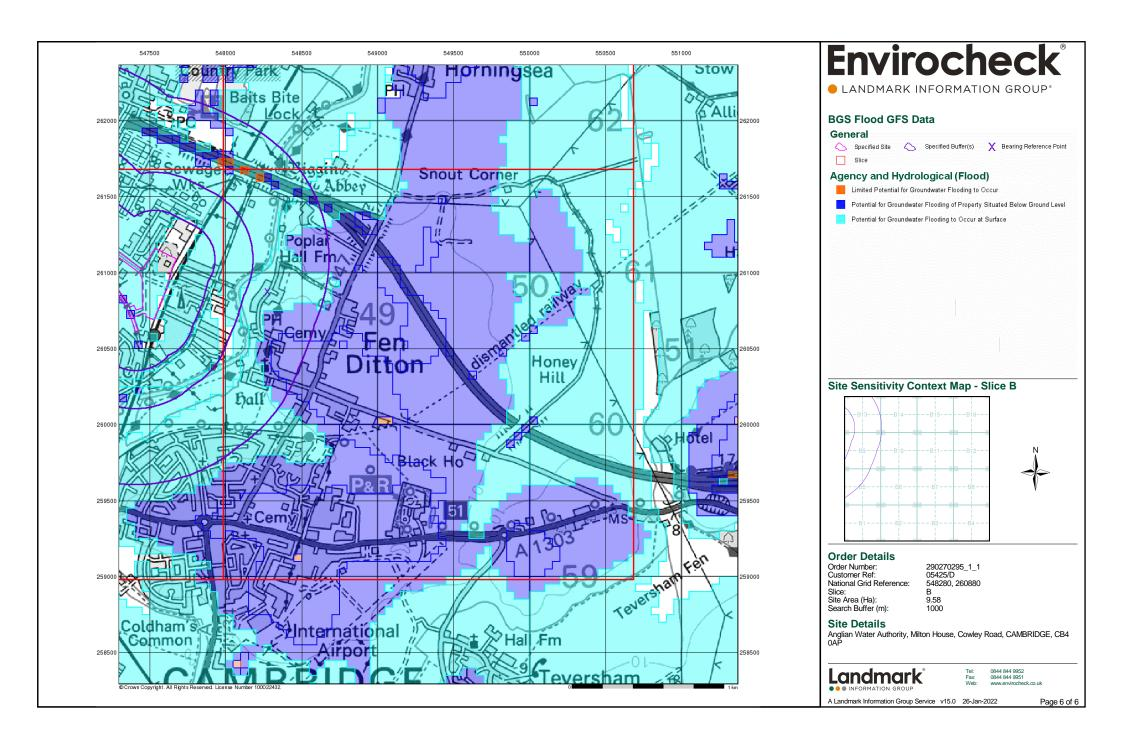














### **Envirocheck® Report:**

### **Datasheet**

#### **Order Details:**

**Order Number:** 

290270295\_1\_1

**Customer Reference:** 

05425/D

**National Grid Reference:** 

548280, 260880

Slice:

В

Site Area (Ha):

9.58

Search Buffer (m):

1000

#### Site Details:

Anglian Water Authority, Milton House Cowley Road CAMBRIDGE CB4 0AP

### **Client Details:**

Ms K McGeoch
PJA Civil Engineering Ltd
Seven House
High Street
Longbridge
Birmingham
B31 2UQ







Report Section	Page Number
Summary	-
Agency & Hydrological	1
Waste	22
Hazardous Substances	-
Geological	23
Industrial Land Use	25
Sensitive Land Use	26
Data Currency	27
Data Suppliers	31
Useful Contacts	32

#### Introduction

The Environment Act 1995 has made site sensitivity a key issue, as the legislation pays as much attention to the pathways by which contamination could spread, and to the vulnerable targets of contamination, as it does the potential sources of contamination.

For this reason, Landmark's Site Sensitivity maps and Datasheet(s) place great emphasis on statutory data provided by the Environment Agency/Natural Resources Wales and the Scottish Environment Protection Agency; it also incorporates data from Natural England (and the Scottish and Welsh equivalents) and Local Authorities; and highlights hydrogeological features required by environmental and geotechnical consultants. It does not include any information concerning past uses of land. The datasheet is produced by querying the Landmark database to a distance defined by the client from a site boundary provided by the client. In this datasheet the National Grid References (NGRs) are rounded to the nearest 10m in accordance with Landmark's agreements with a number of Data Suppliers.

#### **Copyright Notice**

© Landmark Information Group Limited 2022. The Copyright on the information and data and its format as contained in this Envirocheck® Report ("Report") is the property of Landmark Information Group Limited ("Landmark") and several other Data Providers, including (but not limited to) Ordnance Survey, British Geological Survey, the Environment Agency/Natural Resources Wales and Natural England, and must not be reproduced in whole or in part by photocopying or any other method. The Report is supplied under Landmark's Terms and Conditions accepted by the Customer.

A copy of Landmark's Terms and Conditions can be found with the Index Map for this report. Additional copies of the Report may be obtained from Landmark,

subject to Landmark's charges in force from time to time. The Copyright, design rights and any other intellectual rights shall remain the exclusive property of Landmark and /or other Data providers, whose Copyright material has been included in this Report.

© Environment Agency & United Kingdom Research and Innovation 2022. © Natural Resources Wales & United Kingdom Research and Innovation 2022.

#### Natural England Copyright Notice

Site of Special Scientific Interest, National Nature Reserve, Ramsar, Special Protection Area, Special Conservation Area, Marine Nature Reserve data (derived from Ordnance Survey 1:10000 raster) is provided by, and used with the permission of, Natural England who retain the copyright and Intellectual Property Rights for the

#### Scottish Natural Heritage Copyright

Contains SNH information licensed under the Open Government Licence v3.0.

#### Ove Arup Copyright Notice

The Mining Instability data was obtained on licence from Ove Arup & Partners Limited (for further information, contact mining.review@arup.com). No reproduction or further use of such Data is to be made without the prior written consent of Ove Arup & Partners Limited. The supplied Mining Instability data is derived from publicly available records and other third party sources and neither Ove Arup & Partners nor Landmark warrant the accuracy or completeness of such information or data.

#### **Stantec Copyright Notice**

The cavity data presented has been extracted from the PBA (now Stantec UK Ltd) enhanced version of the original DEFRA national cavity databases. Stantec UK Ltd retain the copyright & intellectual property rights in the data. Whilst all reasonable efforts are made to check that the information contained in the cavity databases is accurate we do not warrant that the data is complete or error free. The information is based upon our own researches and those collated from a number of external sources and is continually being augmented and updated by Stantec UK Ltd. In no event shall Stantec UK Ltd or Landmark be liable for any loss or damage including, without limitation, indirect or consequential loss or damage arising from the use of this data.

#### Radon Potential dataset Copyright Notice

Information supplied from a joint dataset compiled by The British Geological Survey and Public Health England.

#### **Natural Resources Wales Copyright Notice**

Contains Natural Resources Wales information © Natural Resources Wales and Database Right. All rights Reserved. Contains Ordnance Survey Data. Ordnance Survey Licence number 100019741. Crown Copyright and Database Right. Contains Natural Resources Wales information © Natural Resources Wales and Database Right. All rights Reserved. Some features of this information are based on digital spatial data licensed from the Centre for Ecology & Hydrology © NERC (CEH). Defra, Met Office and DARD Rivers Agency © Crown copyright. © Cranifield University. © James Hutton Institute. Contains OS data © Crown copyright and database right 2022. Land & Property Services © Crown copyright and database right.

Report Version v53.0



### **Summary**

Data Type	Page Number	On Site	0 to 250m	251 to 500m	501 to 1000m (*up to 2000m)
Agency & Hydrological					
BGS Groundwater Flooding Susceptibility	pg 1	Yes	Yes	Yes	n/a
Contaminated Land Register Entries and Notices					
Discharge Consents	pg 1				32
Prosecutions Relating to Controlled Waters			n/a	n/a	n/a
Enforcement and Prohibition Notices					
Integrated Pollution Controls					
Integrated Pollution Prevention And Control					
Local Authority Integrated Pollution Prevention And Control					
Local Authority Pollution Prevention and Controls					
Local Authority Pollution Prevention and Control Enforcements					
Nearest Surface Water Feature	pg 9			Yes	
Pollution Incidents to Controlled Waters	pg 9			4	8
Prosecutions Relating to Authorised Processes					
Registered Radioactive Substances					
River Quality	pg 11			1	1
River Quality Biology Sampling Points	pg 11				1
River Quality Chemistry Sampling Points					
Substantiated Pollution Incident Register	pg 12			2	1
Water Abstractions					
Water Industry Act Referrals					
Groundwater Vulnerability Map	pg 12	Yes	n/a	n/a	n/a
Groundwater Vulnerability - Soluble Rock Risk	pg 13	1	n/a	n/a	n/a
Bedrock Aquifer Designations	pg 13	Yes	n/a	n/a	n/a
Superficial Aquifer Designations	pg 13	Yes	n/a	n/a	n/a
Source Protection Zones					
Extreme Flooding from Rivers or Sea without Defences	pg 13		Yes	n/a	n/a
Flooding from Rivers or Sea without Defences				n/a	n/a
Areas Benefiting from Flood Defences				n/a	n/a
Flood Water Storage Areas				n/a	n/a
Flood Defences				n/a	n/a
OS Water Network Lines	pg 13			13	54



**Summary** 

Data Type	Page Number	On Site	0 to 250m	251 to 500m	501 to 1000m (*up to 2000m)
Waste					
BGS Recorded Landfill Sites					
Historical Landfill Sites					
Integrated Pollution Control Registered Waste Sites					
Licensed Waste Management Facilities (Landfill Boundaries)					
Licensed Waste Management Facilities (Locations)	pg 22			1	
Local Authority Landfill Coverage	pg 22	3	n/a	n/a	n/a
Local Authority Recorded Landfill Sites					
Registered Landfill Sites					
Registered Waste Transfer Sites					
Registered Waste Treatment or Disposal Sites					
Hazardous Substances					
Control of Major Accident Hazards Sites (COMAH)					
Explosive Sites					
Notification of Installations Handling Hazardous Substances (NIHHS)					
Planning Hazardous Substance Consents					
Planning Hazardous Substance Enforcements					
Geological					
BGS 1:625,000 Solid Geology	pg 23	Yes	n/a	n/a	n/a
BGS Recorded Mineral Sites	pg 23				3
CBSCB Compensation District			n/a	n/a	n/a
Coal Mining Affected Areas			n/a	n/a	n/a
Mining Instability			n/a	n/a	n/a
Man-Made Mining Cavities	pg 23				4
Natural Cavities					
Non Coal Mining Areas of Great Britain				n/a	n/a
Potential for Collapsible Ground Stability Hazards	pg 24	Yes		n/a	n/a
Potential for Compressible Ground Stability Hazards	pg 24		Yes	n/a	n/a
Potential for Ground Dissolution Stability Hazards				n/a	n/a
Potential for Landslide Ground Stability Hazards	pg 24	Yes		n/a	n/a
Potential for Running Sand Ground Stability Hazards	pg 24	Yes	Yes	n/a	n/a
Potential for Shrinking or Swelling Clay Ground Stability Hazards	pg 24	Yes		n/a	n/a
Radon Potential - Radon Affected Areas			n/a	n/a	n/a
Radon Potential - Radon Protection Measures			n/a	n/a	n/a



### **Summary**

Data Type	Page Number	On Site	0 to 250m	251 to 500m	501 to 1000m (*up to 2000m)
Industrial Land Use					
Contemporary Trade Directory Entries	pg 25				2
Fuel Station Entries					
Gas Pipelines					
Underground Electrical Cables					
Sensitive Land Use					
Ancient Woodland					
Areas of Adopted Green Belt	pg 26		1	2	1
Areas of Unadopted Green Belt					
Areas of Outstanding Natural Beauty					
Environmentally Sensitive Areas					
Forest Parks					
Local Nature Reserves	pg 26	1			
Marine Nature Reserves					
National Nature Reserves					
National Parks					
Nitrate Sensitive Areas					
Nitrate Vulnerable Zones	pg 26	1		1	
Ramsar Sites					
Sites of Special Scientific Interest					
Special Areas of Conservation					
Special Protection Areas					
World Heritage Sites					



Order Number: 290270295\_1\_1

# **Agency & Hydrological**

Page 1 of 32

Map ID		Details	Quadrant Reference (Compass Direction)	Estimated Distance From Site	Contact	NGR
	BGS Groundwater Flooding Type:	Flooding Susceptibility Potential for Groundwater Flooding of Property Situated Below Ground Level	(W)	0	1	547350 260850
	BGS Groundwater Flooding Type:	Flooding Susceptibility Potential for Groundwater Flooding of Property Situated Below Ground Level	(W)	0	1	547400 260750
	BGS Groundwater Flooding Type:	Flooding Susceptibility Potential for Groundwater Flooding to Occur at Surface	B9NW	0	1	548200
	BGS Groundwater Flooding Type:	Flooding Susceptibility  Potential for Groundwater Flooding of Property Situated Below Ground Level	(NW)	57	1	260950 547450
	BGS Groundwater Flooding Type:	Flooding Susceptibility  Potential for Groundwater Flooding to Occur at Surface	(SW)	238	1	260550 547950
		Flooding Susceptibility	(011)	200	· ·	260700
	Flooding Type:	Potential for Groundwater Flooding of Property Situated Below Ground Level Flooding Susceptibility	(SW)	357	1	547450 260250
	Flooding Type:	Potential for Groundwater Flooding of Property Situated Below Ground Level	(SW)	411	1	547350 260200
	BGS Groundwater Flooding Type:	Flooding Susceptibility Potential for Groundwater Flooding to Occur at Surface	B9NW (N)	462	1	548276 260876
1	Discharge Consent Operator: Property Type: Location: Authority: Catchment Area: Reference: Permit Version: Effective Date: Issued Date: Revocation Date: Discharge Type: Discharge Environment: Receiving Water: Status: Positional Accuracy:	Smith, Riley Mr WWTW (NOT WATER CO) (NOT STP AT A PRIVATE PREMISES) Newfields Caravan Site Chesterton Fen Road, Milton, Cambs Environment Agency, Anglian Region River Cam (Cambridge) Prcnf04591 1 11th February 1992 11th February 1992 1st February 2011 Sewage Discharges - Final/Treated Effluent - Not Water Company Freshwater Stream/River  Trib River Cam Lapsed (under Environment Act 1995, Schedule 23) Located by supplier to within 100m	B13NW (N)	635	2	548200 261450
2	Discharge Consent Operator: Property Type: Location: Authority: Catchment Area: Reference: Permit Version: Effective Date: Issued Date: Revocation Date: Discharge Type: Discharge Environment: Receiving Water: Status: Positional Accuracy:	A M Fison & Son FARMS (NOT HOUSE)/CROP + ANIMAL REARING/PLANT NURSERY Hall Farm, Fen Ditton Environment Agency, Anglian Region Not Supplied Pr1nfg0494 1 29th October 1962 29th October 1962 29th October 1962 25th July 1991 Agricultural effluents Freshwater Stream/River  Trib River Cam Pre National Rivers Authority Legislation where issue date < 01/09/1989 Located by supplier to within 100m	B5NW (S)	691	2	548100 260300
3	Discharge Consent Operator: Property Type: Location: Authority: Catchment Area: Reference: Permit Version: Effective Date: Issued Date: Revocation Date: Discharge Type: Discharge Environment: Receiving Water: Status: Positional Accuracy:	Ms Caroline Stenner Domestic Property (Single) Red House Close, Green End, Fen Ditton, Cambrideshire, Cb5 8sx Environment Agency, Anglian Region Not Supplied Eprtp3522xe 1 25th May 2012 25th May 2012 Not Supplied Sewage Discharges - Final/Treated Effluent - Not Water Company Freshwater Stream/River  River Cam New issued under EPR 2010 Located by supplier to within 10m	B13SE (N)	702	2	548338 261326



# **Agency & Hydrological**

Map ID		Details	Quadrant Reference (Compass Direction)	Estimated Distance From Site	Contact	NGR
3	Discharge Consent Operator: Property Type: Location: Authority: Catchment Area: Reference: Permit Version: Effective Date: Issued Date: Revocation Date: Discharge Type: Discharge Environment: Receiving Water: Status: Positional Accuracy:	Mr Ray Smith Domestic Property (Single) Red House Close, Green End, Fen Ditton, Cambrideshire, Cb5 8sx Environment Agency, Anglian Region Not Supplied Eprtp3522xe 1 25th May 2012 25th May 2012 Not Supplied Sewage Discharges - Final/Treated Effluent - Not Water Company Freshwater Stream/River  River Cam New issued under EPR 2010 Located by supplier to within 10m	B13SE (N)	702	2	548338 261326
4		Anglian Water Services Limited WWTW/SEWAGE TREATMENT WORKS (WATER COMPANY) Cambridge Water Recycling Centre, Cowley Road, Cambridge, Cambridgeshire, Cb4 0dl Environment Agency, Anglian Region River Cam (Cambridge) Ascnf1033 14 31st March 2018 15th March 2018 Not Supplied Sewage Discharges - Stw Storm Overflow/Storm Tank - Water Company Freshwater Stream/River  The River Cam Varied under EPR 2010 Located by supplier to within 10m	B13NE (N)	804	2	548350 261530
4	Discharge Consent Operator: Property Type: Location:  Authority: Catchment Area: Reference: Permit Version: Effective Date: Issued Date: Revocation Date: Discharge Type: Discharge Type: Discharge Type: Status: Positional Accuracy:	Anglian Water Services Limited WWTW/SEWAGE TREATMENT WORKS (WATER COMPANY) Cambridge Water Recycling Centre, Cowley Road, Cambridge, Cambridgeshire, Cb4 0dl Environment Agency, Anglian Region River Cam (Cambridge) Ascnf1033 14 31st March 2018 15th March 2018 Not Supplied Sewage Discharges - Final/Treated Effluent - Water Company Freshwater Stream/River  The River Cam Varied under EPR 2010 Located by supplier to within 10m	B13NE (N)	804	2	548350 261530
4	Discharge Consent Operator: Property Type: Location:  Authority: Catchment Area: Reference: Permit Version: Effective Date: Issued Date: Revocation Date: Discharge Type: Discharge Type: Discharge Type: Status: Positional Accuracy:	Anglian Water Services Limited WWTW/SEWAGE TREATMENT WORKS (WATER COMPANY) Cambridge Water Recycling Centre, Cowley Road, Cambridge, Cambridgeshire, Cb4 0dl Environment Agency, Anglian Region River Cam (Cambridge) Ascnf1033 13 4th February 2015 4th February 2015 30th March 2018 Sewage Discharges - Final/Treated Effluent - Water Company Freshwater Stream/River  The River Cam Varied under EPR 2010 Located by supplier to within 10m	B13NE (N)	804	2	548350 261530



# **Agency & Hydrological**

Page 3 of 32

Map ID		Details	Quadrant Reference (Compass Direction)	Estimated Distance From Site	Contact	NGR
	Discharge Consent	s				
4	Operator: Property Type: Location:  Authority: Catchment Area: Reference: Permit Version: Effective Date: Issued Date: Revocation Date: Discharge Type: Discharge Environment: Receiving Water: Status: Positional Accuracy:	Anglian Water Services Limited WWTW/SEWAGE TREATMENT WORKS (WATER COMPANY) Cambridge Water Recycling Centre, Cowley Road, Cambridge, Cambridgeshire, Cb4 0dl Environment Agency, Anglian Region River Cam (Cambridge) Ascnf1033 13 4th February 2015 4th February 2015 30th March 2018 Sewage Discharges - Stw Storm Overflow/Storm Tank - Water Company Freshwater Stream/River  The River Cam Varied under EPR 2010 Located by supplier to within 10m	B13NE (N)	804	2	548350 261530
	Discharge Consent	s				
4	-	Anglian Water Services Limited WWTW/SEWAGE TREATMENT WORKS (WATER COMPANY) Cambridge Water Recycling Centre, Cowley Road, Cambridge, Cambridgeshire, Cb4 0dl Environment Agency, Anglian Region River Cam (Cambridge) Ascnf1033 12 26th January 2012 26th January 2012 3rd February 2015 Sewage Discharges - Final/Treated Effluent - Water Company Freshwater Stream/River  River Cam Varied under EPR 2010 Located by supplier to within 10m	B13NE (N)	804	2	548350 261530
	Discharge Consent					
4	-	Anglian Water Services Limited WWTW/SEWAGE TREATMENT WORKS (WATER COMPANY) Cambridge Water Recycling Centre, Cowley Road, Cambridge, Cambridgeshire, Cb4 0dl Environment Agency, Anglian Region River Cam (Cambridge) Ascnf1033 12 26th January 2012 26th January 2012 3rd February 2015 Sewage Discharges - Stw Storm Overflow/Storm Tank - Water Company Freshwater Stream/River River Cam Varied under EPR 2010 Located by supplier to within 10m	B13NE (N)	804	2	548350 261530
	Discharge Consent	S				
4	Operator: Property Type: Location:  Authority: Catchment Area: Reference: Permit Version: Effective Date: Issued Date: Revocation Date: Discharge Type: Discharge Environment: Receiving Water: Status:  Positional Accuracy:	Anglian Water Services Limited WWTW/SEWAGE TREATMENT WORKS (WATER COMPANY) Cambridge Water Recycling Centre, Cowley Road, Cambridge, Cambridgeshire, Cb4 0dl Environment Agency, Anglian Region River Cam (Cambridge) Ascnf1033 11 31st March 2010 31st March 2010 31st March 2010 25th January 2012 Sewage Discharges - Stw Storm Overflow/Storm Tank - Water Company Freshwater Stream/River  River Cam Modified (Water Resources Act 1991, Schedule 10 as amended by Environment Act 1995) Located by supplier to within 10m	B13NE (N)	804	2	548350 261530



Order Number: 290270295\_1\_1

# **Agency & Hydrological**

Page 4 of 32

Map ID		Details	Quadrant Reference (Compass Direction)	Estimated Distance From Site	Contact	NGR
4	Discharge Consent Operator:	Anglian Water Services Limited	B13NE	804	2	548350
	Property Type: Location: Authority: Catchment Area: Reference: Permit Version: Effective Date:	WWTW/SEWAGE TREATMENT WORKS (WATER COMPANY) Cambridge Water Recycling Centre, Cowley Road, Cambridge, Cambridgeshire, Cb4 0dl Environment Agency, Anglian Region River Cam (Cambridge) Ascnf1033 11 31st March 2010	(N)			261530
	Issued Date: Revocation Date: Discharge Type: Discharge Environment: Receiving Water: Status:	31st March 2010 25th January 2012 Sewage Discharges - Final/Treated Effluent - Water Company Freshwater Stream/River  River Cam Modified (Water Resources Act 1991, Schedule 10 as amended by Environment Act 1995)				
	Positional Accuracy:	Located by supplier to within 10m				
4	Discharge Consent Operator: Property Type: Location: Authority: Catchment Area:	Anglian Water Services Limited WWTW/SEWAGE TREATMENT WORKS (WATER COMPANY) Cambridge Water Recycling Centre, Cowley Road, Cambridge, Cambridgeshire, Cb4 0dl Environment Agency, Anglian Region River Cam (Cambridge)	B13NE (N)	804	2	548350 261530
	Reference: Permit Version: Effective Date: Issued Date: Revocation Date: Discharge Type: Discharge	Ascnf1033 10 1st April 2009 14th October 2008 30th March 2010 Sewage Discharges - Final/Treated Effluent - Water Company Freshwater Stream/River				
	Environment: Receiving Water: Status: Positional Accuracy:	River Cam Modified (Water Resources Act 1991, Schedule 10 as amended by Environment Act 1995) Located by supplier to within 10m				
	Discharge Consent					
4	Operator: Property Type: Location: Authority: Catchment Area:	Anglian Water Services Limited WWTW/SEWAGE TREATMENT WORKS (WATER COMPANY) Cambridge Water Recycling Centre, Cowley Road, Cambridge, Cambridgeshire, Cb4 0dl Environment Agency, Anglian Region River Cam (Cambridge)	B13NE (N)	804	2	548350 261530
	Reference: Permit Version: Effective Date: Issued Date: Revocation Date: Discharge Type:	Ascnf1033 10 1st April 2009 14th October 2008 30th March 2010 Sewage Discharges - Stw Storm Overflow/Storm Tank - Water Company				
	Discharge Environment: Receiving Water: Status:	Freshwater Stream/River  River Cam  Modified (Water Resources Act 1991, Schedule 10 as amended by Environment Act 1995)				
	Discharge Consent	Located by supplier to within 10m				
4	Operator: Property Type: Location:	Anglian Water Services Limited WWTW/SEWAGE TREATMENT WORKS (WATER COMPANY) Cambridge Water Recycling Centre, Cowley Road, Cambridge, Cambridgeshire, Cb4 0dl	B13NE (N)	804	2	548350 261530
	Authority: Catchment Area: Reference: Permit Version: Effective Date: Issued Date: Revocation Date:	Environment Agency, Anglian Region River Cam (Cambridge) Ascnf1033 8 1st January 2009 23rd March 2005 31st March 2009				
	Discharge Type: Discharge Environment: Receiving Water: Status:	Sewage Discharges - Stw Storm Overflow/Storm Tank - Water Company Freshwater Stream/River  River Cam  Modified (Water Resources Act 1991, Schedule 10 as amended by Environment Act 1995)				
	Positional Accuracy:	Located by supplier to within 10m				



Order Number: 290270295\_1\_1

# **Agency & Hydrological**

Map ID		Details	Quadrant Reference (Compass Direction)	Estimated Distance From Site	Contact	NGR
	Discharge Consent	s				
4	Operator: Property Type: Location:  Authority: Catchment Area: Reference: Permit Version: Effective Date: Issued Date: Revocation Date: Discharge Type: Discharge Environment: Receiving Water: Status: Positional Accuracy:	Anglian Water Services Limited WWTW/SEWAGE TREATMENT WORKS (WATER COMPANY) Cambridge Water Recycling Centre, Cowley Road, Cambridge, Cambridgeshire, Cb4 0dl Environment Agency, Anglian Region River Cam (Cambridge) Ascnf1033 8 1st January 2009 23rd March 2005 31st March 2009 Sewage Discharges - Final/Treated Effluent - Water Company Freshwater Stream/River  River Cam Modified (Water Resources Act 1991, Schedule 10 as amended by Environment Act 1995) Located by supplier to within 10m	B13NE (N)	804	2	548350 261530
4	-	Anglian Water Services Limited WWTW/SEWAGE TREATMENT WORKS (WATER COMPANY) Cambridge Water Recycling Centre, Cowley Road, Cambridge, Cambridgeshire, Cb4 0dl Environment Agency, Anglian Region River Cam (Cambridge) Ascnf1033 7 5th May 2004 5th May 2004 8th May 2008 Sewage Discharges - Stw Storm Overflow/Storm Tank - Water Company Freshwater Stream/River  River Cam Modified (Water Resources Act 1991, Schedule 10 as amended by Environment Act 1995) Located by supplier to within 10m	B13NE (N)	804	2	548350 261530
4	-	Anglian Water Services Limited WWTW/SEWAGE TREATMENT WORKS (WATER COMPANY) Cambridge Water Recycling Centre, Cowley Road, Cambridge, Cambridgeshire, Cb4 0dl Environment Agency, Anglian Region River Cam (Cambridge) Ascnf1033 7 5th May 2004 5th May 2004 8th May 2008 Sewage Discharges - Final/Treated Effluent - Water Company Freshwater Stream/River  River Cam Modified (Water Resources Act 1991, Schedule 10 as amended by Environment Act 1995) Located by supplier to within 10m	B13NE (N)	804	2	548350 261530
4	Discharge Consent: Operator: Property Type: Location:  Authority: Catchment Area: Reference: Permit Version: Effective Date: Issued Date: Revocation Date: Discharge Type: Discharge Environment: Receiving Water: Status: Positional Accuracy:	Anglian Water Services Limited WWTW/SEWAGE TREATMENT WORKS (WATER COMPANY) Cambridge Water Recycling Centre, Cowley Road, Cambridge, Cambridgeshire, Cb4 0dl Environment Agency, Anglian Region River Cam (Cambridge) Ascnf1033 9 9th May 2008 5th May 2004 31st December 2008 Sewage Discharges - Final/Treated Effluent - Water Company Freshwater Stream/River  River Cam Modified (Water Resources Act 1991, Schedule 10 as amended by Environment Act 1995) Located by supplier to within 10m	B13NE (N)	804	2	548350 261530

Page 5 of 32



Order Number: 290270295\_1\_1

# **Agency & Hydrological**

Map ID		Details	Quadrant Reference (Compass Direction)	Estimated Distance From Site	Contact	NGR
	Discharge Consents					
4	Operator: Property Type: Location:  Authority: Catchment Area: Reference: Permit Version: Effective Date: Issued Date: Revocation Date: Discharge Type: Discharge Environment: Receiving Water: Status: Positional Accuracy:	Anglian Water Services Limited WWTW/SEWAGE TREATMENT WORKS (WATER COMPANY) Cambridge Water Recycling Centre, Cowley Road, Cambridge, Cambridgeshire, Cb4 0dl Environment Agency, Anglian Region River Cam (Cambridge) Ascnf1033 9 9th May 2008 5th May 2004 31st December 2008 Sewage Discharges - Stw Storm Overflow/Storm Tank - Water Company Freshwater Stream/River  River Cam Modified (Water Resources Act 1991, Schedule 10 as amended by Environment Act 1995) Located by supplier to within 10m	B13NE (N)	804	2	548350 261530
	Discharge Consents	<u></u>				
4	Operator: Property Type: Location:  Authority: Catchment Area: Reference: Permit Version: Effective Date: Issued Date: Revocation Date: Discharge Type: Discharge Environment: Receiving Water: Status: Positional Accuracy:	Anglian Water Services Limited WWTW/SEWAGE TREATMENT WORKS (WATER COMPANY) Cambridge Water Recycling Centre, Cowley Road, Cambridge, Cambridgeshire, Cb4 0dl Environment Agency, Anglian Region River Cam (Cambridge) Ascnf1033 5 31st March 2000 31st March 2000 31st March 2001 Sewage Discharges - Final/Treated Effluent - Water Company Freshwater Stream/River River Cam / Land Soakaway Modified (Water Resources Act 1991, Schedule 10 as amended by Environment Act 1995) Located by supplier to within 10m	B13NE (N)	804	2	548350 261530
4	Operator:	Anglian Water Services Limited	B13NE	804	2	548350
	Property Type: Location:  Authority: Catchment Area: Reference: Permit Version: Effective Date: Issued Date: Revocation Date: Discharge Type: Discharge Environment: Receiving Water: Status: Positional Accuracy:	WWTW/SEWAGE TREATMENT WORKS (WATER COMPANY) Cambridge Water Recycling Centre, Cowley Road, Cambridge, Cambridgeshire, Cb4 0dl Environment Agency, Anglian Region River Cam (Cambridge) Ascnf1033 6 1st April 2001 31st March 2000 4th May 2004 Sewage Discharges - Final/Treated Effluent - Water Company Freshwater Stream/River  River Cam Modified (Water Resources Act 1991, Schedule 10 as amended by Environment Act 1995) Located by supplier to within 10m	(N)	337		261530
	Discharge Consents				_	
4	Operator: Property Type: Location:  Authority: Catchment Area: Reference: Permit Version: Effective Date: Issued Date: Revocation Date: Discharge Type: Discharge Environment: Receiving Water: Status:	Anglian Water Services Limited WWTW/SEWAGE TREATMENT WORKS (WATER COMPANY) Cambridge Water Recycling Centre, Cowley Road, Cambridge, Cambridgeshire, Cb4 0dl Environment Agency, Anglian Region River Cam (Cambridge) Ascnf1033 5 31st March 2000 31st March 2000 31st March 2001 Sewage Discharges - Stw Storm Overflow/Storm Tank - Water Company Land/Soakaway River Cam / Land Soakaway Modified (Water Resources Act 1991, Schedule 10 as amended by Environment Act 1995) Located by supplier to within 10m	B13NE (N)	810	2	548350 261540

Page 6 of 32



# **Agency & Hydrological**

Page 7 of 32

Map ID		Details	Quadrant Reference (Compass Direction)	Estimated Distance From Site	Contact	NGR
	Discharge Consent	s				
4	Operator: Property Type: Location:  Authority: Catchment Area: Reference: Permit Version:	Anglian Water Services Limited WWTW/SEWAGE TREATMENT WORKS (WATER COMPANY) Cambridge Water Recycling Centre, Cowley Road, Cambridge, Cambridgeshire, Cb4 0dl Environment Agency, Anglian Region River Cam (Cambridge) Ascnf1033 2	B13NE (N)	810	2	548350 261540
	Effective Date: Issued Date: Revocation Date: Discharge Type: Discharge Environment: Receiving Water: Status: Positional Accuracy:	19th April 1991 19th April 1991 30th November 1991 Sewage Discharges - Stw Storm Overflow/Storm Tank - Water Company Freshwater Stream/River  River Cam  Post National Rivers Authority Legislation where issue date > 31/08/1989 Located by supplier to within 10m				
	Discharge Consent	,				
4	Operator: Property Type: Location: Authority: Catchment Area: Reference:	Anglian Water Services Limited WWTW/SEWAGE TREATMENT WORKS (WATER COMPANY) Cambridge Water Recycling Centre, Cowley Road, Cambridge, Cambridgeshire, Cb4 0dl Environment Agency, Anglian Region River Cam (Cambridge) Ascnf1033	B13NE (N)	810	2	548350 261540
	Permit Version: Effective Date: Issued Date: Revocation Date: Discharge Environment: Receiving Water:	2 19th April 1991 19th April 1991 30th November 1991 Sewage Discharges - Final/Treated Effluent - Water Company Freshwater Stream/River River Cam				
	Status: Positional Accuracy:	Post National Rivers Authority Legislation where issue date > 31/08/1989 Located by supplier to within 10m				
	Discharge Consent	s				
4	Operator: Property Type: Location: Authority: Catchment Area:	Anglian Water Services Limited WWTW/SEWAGE TREATMENT WORKS (WATER COMPANY) Cambridge Water Recycling Centre, Cowley Road, Cambridge, Cambridgeshire, Cb4 0dl Environment Agency, Anglian Region River Cam (Cambridge)	B13NE (N)	810	2	548350 261540
	Reference: Permit Version: Effective Date:	Ascnf1033 3 1st December 1991				
	Issued Date: Revocation Date: Discharge Type: Discharge Environment:	7th November 1989 31st May 1992 Sewage Discharges - Final/Treated Effluent - Water Company Freshwater Stream/River				
	Receiving Water: Status: Positional Accuracy:	River Cam  Post National Rivers Authority Legislation where issue date > 31/08/1989  Located by supplier to within 10m				
	Discharge Consent					
4	Operator: Property Type: Location:	Anglian Water Services Limited WWTW/SEWAGE TREATMENT WORKS (WATER COMPANY) Cambridge Water Recycling Centre, Cowley Road, Cambridge, Cambridgeshire, Cb4 0dl	B13NE (N)	810	2	548350 261540
	Authority: Catchment Area: Reference: Permit Version: Effective Date: Issued Date:	Environment Agency, Anglian Region River Cam (Cambridge) Ascnf1033 3 1st December 1991 7th November 1989				
	Revocation Date: Discharge Type: Discharge Environment: Receiving Water:	31st May 1992 Sewage Discharges - Stw Storm Overflow/Storm Tank - Water Company Freshwater Stream/River  River Cam				
	Status: Positional Accuracy:	Post National Rivers Authority Legislation where issue date > 31/08/1989 Located by supplier to within 10m				



# **Agency & Hydrological**

Page 8 of 32

Map ID		Details	Quadrant Reference (Compass Direction)	Estimated Distance From Site	Contact	NGR
4	Discharge Consent Operator: Property Type:	s Anglian Water Services Limited WWTW/SEWAGE TREATMENT WORKS (WATER COMPANY)	B13NE (N)	810	2	548350 261540
	Location:  Authority:	Cambridge Water Recycling Centre, Cowley Road, Cambridge, Cambridgeshire, Cb4 0dl Environment Agency, Anglian Region	(14)			201040
	Catchment Area: Reference: Permit Version:	River Cam (Cambridge) Ascnf1033 1				
	Effective Date: Issued Date: Revocation Date: Discharge Type:	7th November 1989 7th November 1989 18th April 1991 Sewage Discharges - Final/Treated Effluent - Water Company				
	Discharge Discharge Environment: Receiving Water:	Freshwater Stream/River  River Cam				
	Status: Positional Accuracy:	Post National Rivers Authority Legislation where issue date > 31/08/1989 Located by supplier to within 10m				
4	Discharge Consent		B13NE	040	0	E400E0
4	Operator: Property Type: Location:	Anglian Water Services Limited WWTW/SEWAGE TREATMENT WORKS (WATER COMPANY) Cambridge Water Recycling Centre, Cowley Road, Cambridge, Cambridgeshire, Cb4 0dl	(N)	810	2	548350 261540
	Authority: Catchment Area: Reference: Permit Version:	Environment Agency, Anglian Region River Cam (Cambridge) Ascnf1033 1				
	Effective Date: Issued Date: Revocation Date:	7th November 1989 7th November 1989 18th April 1991				
	Discharge Type: Discharge Environment:	Sewage Discharges - Stw Storm Overflow/Storm Tank - Water Company Freshwater Stream/River				
	Receiving Water: Status: Positional Accuracy:	River Cam  Post National Rivers Authority Legislation where issue date > 31/08/1989  Located by supplier to within 10m				
	Discharge Consent	s				
4	Operator: Property Type: Location:	Anglian Water Services Limited WWTW/SEWAGE TREATMENT WORKS (WATER COMPANY) Cambridge Water Recycling Centre, Cowley Road, Cambridge, Cambridgeshire, Cb4 0dl	B13NE (N)	810	2	548350 261540
	Authority: Catchment Area: Reference:	Environment Agency, Anglian Region River Cam (Cambridge) Ascnf1033 4				
	Permit Version: Effective Date: Issued Date: Revocation Date:	4 1st June 1992 7th November 1989 30th March 2000				
	Discharge Type: Discharge Environment:	Sewage Discharges - Stw Storm Overflow/Storm Tank - Water Company Freshwater Stream/River				
	Receiving Water: Status: Positional Accuracy:	River Cam Post National Rivers Authority Legislation where issue date > 31/08/1989 Located by supplier to within 10m				
	Discharge Consent					
4	Operator: Property Type: Location:	Anglian Water Services Limited WWTW/SEWAGE TREATMENT WORKS (WATER COMPANY) Cambridge Water Recycling Centre, Cowley Road, Cambridge, Cambridgeshire, Cb4 0dl	B13NE (N)	810	2	548350 261540
	Authority: Catchment Area: Reference: Permit Version:	Environment Agency, Anglian Region River Cam (Cambridge) Ascnf1033 4				
	Effective Date: Issued Date: Revocation Date:	1st June 1992 7th November 1989 30th March 2000				
	Discharge Type: Discharge Environment: Receiving Water:	Sewage Discharges - Final/Treated Effluent - Water Company Freshwater Stream/River				
	Receiving Water: Status: Positional Accuracy:	Post National Rivers Authority Legislation where issue date > 31/08/1989 Located by supplier to within 10m				



# **Agency & Hydrological**

Page 9 of 32

Map ID		Details	Quadrant Reference (Compass Direction)	Estimated Distance From Site	Contact	NGR
5	Discharge Consents Operator: Property Type: Location: Authority: Catchment Area: Reference: Permit Version: Effective Date: Issued Date: Revocation Date: Discharge Type: Discharge Environment: Receiving Water: Status: Positional Accuracy:	Mr Peter Almquist Not Supplied Premises At Poplar Hall, Fen Ditton, Cambridgeshire Environment Agency, Anglian Region Not Supplied Prclf02669 1 3rd May 1990 3rd May 1990 7th August 1997 Unknown Onto Land Land Post National Rivers Authority Legislation where issue date > 31/08/1989 Located by supplier to within 10m	B13NE (NE)	872	2	548500 261380
	Nearest Surface Wa	ater Feature	(NW)	284	-	547856 261323
6	Property Type: Location: Authority: Pollutant: Note: Incident Date: Incident Reference: Catchment Area: Receiving Water: Cause of Incident: Incident Severity:	to Controlled Waters  Private Sewage (Non-PLC): Sewage Treatment Works Ely District Environment Agency, Anglian Region Sewage - Treated Effluent Tributary Of River Cam 28th February 1994 2565 Not Given Freshwater Stream/River Unknown Category 3 - Minor Incident Located by supplier to within 100m	B9NW (W)	373	2	548000 260900
6	Property Type: Location: Authority: Pollutant: Note: Incident Date: Incident Reference: Catchment Area: Receiving Water: Cause of Incident: Incident Severity:	to Controlled Waters  Domestic/Residential Ely District Environment Agency, Anglian Region Sewage - Treated Effluent Tributary Of Cam 29th April 1996 3421 Not Given Freshwater Stream/River Poor/Inadequate Maintenance Category 3 - Minor Incident Located by supplier to within 100m	B9NW (W)	375	2	548000 260895
7	Property Type: Location: Authority: Pollutant: Note: Incident Date: Incident Reference: Catchment Area: Receiving Water: Cause of Incident: Incident Severity:	to Controlled Waters  Domestic/Residential Ely District Environment Agency, Anglian Region Sewage - Treated Effluent Unnamed Trackside Ditch 18th March 1996 3380 Not Given Freshwater Stream/River Poor Operational Practice Category 3 - Minor Incident Located by supplier to within 100m	B9NW (W)	400	2	548000 260800
8	Property Type: Location: Authority: Pollutant: Note: Incident Date: Incident Reference: Catchment Area: Receiving Water: Cause of Incident: Incident Severity:	to Controlled Waters  Other General Premises Ely District Environment Agency, Anglian Region Miscellaneous - Natural Unnamed Pond 12th August 1995 3186 Not Given Into And/Or Watercourse Algal Bloom Category 3 - Minor Incident Located by supplier to within 100m	B13NW (NW)	448	2	548000 261400



Order Number: 290270295\_1\_1

# **Agency & Hydrological**

Map ID		Details	Quadrant Reference (Compass Direction)	Estimated Distance From Site	Contact	NGR
9	Property Type: Location: Authority: Pollutant: Note: Incident Date: Incident Reference: Catchment Area: Receiving Water: Cause of Incident: Incident Severity:	Water Company Sewage: Foul Sewer Ely District Environment Agency, Anglian Region Crude Sewage River Cam 28th September 1994 2853 Not Given Freshwater Stream/River Mechanical Failure Category 3 - Minor Incident Located by supplier to within 100m	B9NW (N)	629	2	548300 261000
10	Property Type: Location: Authority: Pollutant: Note: Incident Date: Incident Reference: Catchment Area: Receiving Water: Cause of Incident: Incident Severity:	to Controlled Waters  Sewerage: Other Ely District Environment Agency, Anglian Region Sewage - Treated Effluent Unnamed Ditch (Near River Cam) 5th March 1997 3709 Not Given Freshwater Stream/River Poor Operational Practice Category 3 - Minor Incident Located by supplier to within 100m	B13NW (N)	694	2	548300 261395
10	Property Type: Location: Authority: Pollutant: Note: Incident Date: Incident Reference: Catchment Area: Receiving Water: Cause of Incident: Incident Severity:	to Controlled Waters  Sewerage: Other Ely District Environment Agency, Anglian Region Sewage - Treated Effluent Unnamed Ditch; Near River Cam 5th March 1997 3709 Cam/Wellow Freshwater Stream/River Poor Operational Practice Category 3 - Minor Incident Located by supplier to within 100m	B13NW (N)	696	2	548300 261400
11	Property Type: Location: Authority: Pollutant: Note: Incident Date: Incident Reference: Catchment Area: Receiving Water: Cause of Incident: Incident Severity:	to Controlled Waters  Not Given Ely District Environment Agency, Anglian Region Unknown River Cam 10th June 1993 2214 Not Given Freshwater Stream/River Unknown Category 3 - Minor Incident Located by supplier to within 100m	B13NW (N)	746	2	548300 261500
12	Property Type: Location: Authority: Pollutant: Note: Incident Date: Incident Reference: Catchment Area: Receiving Water: Cause of Incident: Incident Severity:	to Controlled Waters  Not Given Ely District Environment Agency, Anglian Region Unknown River Cam 11th April 1992 1626 Not Given Freshwater Stream/River Unknown Category 3 - Minor Incident Located by supplier to within 100m	B13NE (N)	885	2	548400 261600
13	Property Type: Location: Authority: Pollutant: Note: Incident Date: Incident Reference: Catchment Area: Receiving Water: Cause of Incident: Incident Severity:	to Controlled Waters  Not Given Ely District Environment Agency, Anglian Region Unknown Ditch Tributary Of Cam 16th March 1993 2080 Not Given Freshwater Stream/River Unknown Category 2 - Significant Incident Located by supplier to within 100m	B5SW (S)	916	2	548000 259900

Page 10 of 32



# **Agency & Hydrological**

Page 11 of 32

Map ID		Details	Quadrant Reference (Compass Direction)	Estimated Distance From Site	Contact	NGR
13	Property Type: Location: Authority: Pollutant: Note: Incident Date: Incident Reference: Catchment Area: Receiving Water: Cause of Incident: Incident Severity:	to Controlled Waters  Not Given Ely District Environment Agency, Anglian Region Crude Sewage Tributary Of Coldhams Brook 23rd July 1996 3525 Not Given Freshwater Stream/River Wrong Connection Category 3 - Minor Incident Located by supplier to within 100m	B5SW (S)	920	2	548000 259895
14	Property Type: Location: Authority: Pollutant: Note: Incident Date: Incident Reference: Catchment Area: Receiving Water: Cause of Incident: Incident Severity:	to Controlled Waters  Not Given Kettering District Environment Agency, Anglian Region Oils - Other Oil Brampton Branch 20th September 1994 2165 Not Given Freshwater Stream/River Unknown Category 3 - Minor Incident Located by supplier to within 100m	B13SE (NE)	929	2	548600 261200
	River Quality Name: GQA Grade: Reach: Estimated Distance (km): Flow Rate: Flow Type: Year:	Cam River Quality B Church A45 Rd Bridge 3.2 Flow less than 5 cumecs River 2000	B9NW (NW)	425	2	548228 260969
	River Quality Name: GQA Grade: Reach: Estimated Distance (km): Flow Rate: Flow Type: Year:	Cam River Quality D A45 Road BridgeClayhithe 4  Flow less than 5 cumecs River 2000	B13NE (N)	845	2	548350 261600
15	River Quality Biolog Name: Reach: Estimated Distance:	gy Sampling Points Cam A45 Road Bridge To Clayhithe	B13NE (N)	845	2	548350 261600



# **Agency & Hydrological**

Page 12 of 32

Map ID		Details	Quadrant Reference (Compass Direction)	Estimated Distance From Site	Contact	NGR
	Substantiated Pollu					
16	Authority: Incident Date: Incident Reference: Water Impact: Air Impact: Land Impact:	Environment Agency - Anglian Region, Central Area 3rd March 2006	B9NW (W)	408	2	548047 260914
17	Authority: Incident Date: Incident Reference: Water Impact: Air Impact: Land Impact:	Ition Incident Register  Environment Agency - Anglian Region, Central Area 31st December 2018 1671386 Category 3 - Minor Incident Category 4 - No Impact Category 2 - Significant Incident Located by supplier to within 10m Crude Sewage	B13SW (NW)	473	2	548146 261156
	Substantiated Pollu	ition Incident Register				
18	Authority: Incident Date: Incident Reference: Water Impact: Air Impact: Land Impact: Positional Accuracy: Pollutant:	Environment Agency - Anglian Region, Central Area 26th July 2013 1139285 Category 1 - Major Incident Category 4 - No Impact Category 4 - No Impact Located by supplier to within 10m Pollutant Not Identified: Not Identified	B13NE (N)	816	2	548358 261539
	Groundwater Vulne	rability Map				
	Combined Classification: Combined Vulnerability: Combined Aquifer: Pollutant Speed: Bedrock Flow: Dilution: Baseflow Index: Superficial Patchiness: Superficial Thickness: Superficial Recharge:	Secondary Superficial Aquifer - High Vulnerability  High  Unproductive Bedrock Aquifer, Productive Superficial Aquifer Intermediate  Well Connected Fractures <300 mm/year >70% >90%  <3m  High	B9NW (NW)	0	3	548000 261000
	Groundwater Vulnerability Map					
	Combined Classification: Combined Vulnerability: Combined Aquifer: Pollutant Speed: Bedrock Flow: Dilution: Baseflow Index: Superficial Patchiness: Superficial Thickness: Superficial Recharge:	Secondary Superficial Aquifer - High Vulnerability  High  Unproductive Bedrock Aquifer, Productive Superficial Aquifer Intermediate  Well Connected Fractures <300 mm/year >70% >90%  <3m  High	B9NW (W)	0	3	548000 260876
	Groundwater Vulne	rability Map				
	Combined Classification: Combined Vulnerability: Combined Aquifer: Pollutant Speed: Bedrock Flow: Dilution: Baseflow Index: Superficial Patchiness: Superficial Thickness: Superficial Recharge:	Unproductive Aquifer (may have productive aquifer beneath) Unproductive Unproductive Bedrock Aquifer, No Superficial Aquifer Intermediate Well Connected Fractures <300 mm/year >70% >90% <3m High	(W)	0	3	547704 261000



# **Agency & Hydrological**

Page 13 of 32

Map ID		Details	Quadrant Reference (Compass Direction)	Estimated Distance From Site	Contact	NGR
	Groundwater Vulne	erability Map				
	Combined	Unproductive Aquifer (may have productive aquifer beneath)	(W)	0	3	547611
	Classification: Combined	Unproductive	(**)			260845
	Vulnerability: Combined Aquifer: Pollutant Speed:	Unproductive Bedrock Aquifer, No Superficial Aquifer Intermediate				
	Bedrock Flow: Dilution: Baseflow Index:	Well Connected Fractures <300 mm/year >70%				
	Superficial Patchiness:	>90%				
	Superficial Thickness: Superficial	<3m High				
	Recharge:					
	Groundwater Vulne	erability Map				
	Combined Classification:	Unproductive Aquifer (may have productive aquifer beneath)	(W)	0	3	547743 261090
	Combined Vulnerability: Combined Aquifer:	Unproductive				
	Pollutant Speed: Bedrock Flow:	Unproductive Bedrock Aquifer, No Superficial Aquifer Intermediate Well Connected Fractures				
	Dilution: Baseflow Index: Superficial	<300 mm/year >70% >90%				
	Patchiness: Superficial	<3m				
	Thickness: Superficial Recharge:	High				
	Groundwater Vulne	erability - Soluble Rock Risk				
	Classification:	Significant Risk - Problems Unlikely	B9NW (W)	0	3	548000 260876
	Bedrock Aquifer De Aquifer Designation:	esignations Unproductive Strata	B9NW (NW)	0	3	548199 260962
	Superficial Aquifer Aquifer Designation:	Designations Secondary Aquifer - A	B9NW	0	3	548251
			(NW)	-	_	260893
	Type: Flood Plain Type: Boundary Accuracy:	rom Rivers or Sea without Defences  Extent of Extreme Flooding from Rivers or Sea without Defences Fluvial Models As Supplied	B9NW (W)	106	2	548057 260919
		ers or Sea without Defences				
	None					
	Areas Benefiting from	om Flood Defences				
	Flood Water Storag	ge Areas				
	None Flood Defences					
	None OS Water Network	Lines				
19	Watercourse Form: Watercourse Length	Inland river	(NW)	286	4	547854 261324
	Watercourse Level: Permanent: Watercourse Name:	On ground surface True				
	OS Water Network					
20	Permanent: Watercourse Name:	: 21.4 On ground surface True Not Supplied	B13SW (NW)	290	4	547987 261112
	Catchment Name: Primacy:	Cam Ely Ouse and South Level 2				



Order Number: 290270295\_1\_1

# **Agency & Hydrological**

Page 14 of 32

Map ID	Details	Quadrant Reference (Compass Direction)	Estimated Distance From Site	Contact	NGR
21	OS Water Network Lines  Watercourse Form: Inland river Watercourse Length: 36.5 Watercourse Level: On ground surface Permanent: True Watercourse Name: Not Supplied Catchment Name: Cam Ely Ouse and South Level Primacy: 1	(NW)	294	4	547971 261068
22	OS Water Network Lines  Watercourse Form: Inland river Watercourse Length: 8.1 Watercourse Level: Underground Permanent: True Watercourse Name: Not Supplied Catchment Name: Cam Ely Ouse and South Level Primacy: 1	B13SW (NW)	307	4	547985 261102
23	OS Water Network Lines  Watercourse Form: Inland river Watercourse Level: On ground surface Permanent: True Watercourse Name: Not Supplied Catchment Name: Cam Ely Ouse and South Level Primacy: 1	B13SW (NW)	310	4	547987 261110
24	OS Water Network Lines  Watercourse Form: Inland river Watercourse Length: 1.7 Watercourse Level: Underground True Watercourse Name: Not Supplied Catchment Name: Cam Ely Ouse and South Level Primacy: 2	B13SW (NW)	310	4	547988 261111
25	OS Water Network Lines  Watercourse Form: Inland river Watercourse Length: 177.8 Watercourse Level: On ground surface Permanent: True Watercourse Name: Not Supplied Catchment Name: Cam Ely Ouse and South Level Primacy: 1	B13SW (NW)	311	4	547988 261111
26	OS Water Network Lines  Watercourse Form: Inland river Watercourse Length: 105.5 Watercourse Level: On ground surface Permanent: True Watercourse Name: Not Supplied Catchment Name: Cam Ely Ouse and South Level Primacy: 2	B13SW (NW)	319	4	548028 261269
27	OS Water Network Lines  Watercourse Form: Inland river Watercourse Length: 34.0 Watercourse Level: On ground surface Permanent: True Watercourse Name: Not Supplied Catchment Name: Cam Ely Ouse and South Level Primacy: 2	B9NW (SW)	375	4	547986 260725
28	OS Water Network Lines  Watercourse Form: Inland river Watercourse Length: 119.9 Watercourse Level: On ground surface True Watercourse Name: Not Supplied Catchment Name: Cam Ely Ouse and South Level Primacy: 2	B9NW (SW)	409	4	548097 260680
29	OS Water Network Lines  Watercourse Form: Inland river Watercourse Level: On ground surface Permanent: True Watercourse Name: River Cam Catchment Name: Cam Ely Ouse and South Level Primacy: 1	B9SW (SW)	419	4	548084 260445



Order Number: 290270295\_1\_1

# **Agency & Hydrological**

Page 15 of 32

Map ID	Details	Quadrant Reference (Compass Direction)	Estimated Distance From Site	Contact	NGR
30	OS Water Network Lines  Watercourse Form: Inland river Watercourse Length: 326.0  Watercourse Level: On ground surface Permanent: True Watercourse Name: River Cam Catchment Name: Cam Ely Ouse and South Level Primacy: 1	B9NW (NW)	434	4	548179 260995
31	OS Water Network Lines  Watercourse Form: Inland river Watercourse Length: 387.2 Watercourse Level: On ground surface Permanent: True Watercourse Name: Not Supplied Catchment Name: Cam Ely Ouse and South Level Primacy: 2	B13SW (N)	486	4	548298 261223
32	OS Water Network Lines  Watercourse Form: Inland river Watercourse Level: On ground surface Permanent: True Watercourse Name: Not Supplied Catchment Name: Cam Ely Ouse and South Level Primacy: 2	B9NW (W)	510	4	548233 260889
33	OS Water Network Lines  Watercourse Form: Inland river Watercourse Length: 18.2 Watercourse Level: On ground surface Permanent: True Watercourse Name: River Cam Catchment Name: Cam Ely Ouse and South Level Primacy: 1	B9NW (NW)	510	4	548195 261004
34	OS Water Network Lines  Watercourse Form: Inland river Watercourse Length: 49.0 Watercourse Level: On ground surface Permanent: True Watercourse Name: River Cam Catchment Name: Cam Ely Ouse and South Level Primacy: 1	B9NW (SW)	519	4	548103 260729
35	OS Water Network Lines  Watercourse Form: Inland river Watercourse Length: 12.0 Watercourse Level: On ground surface Permanent: True Watercourse Name: Not Supplied Catchment Name: Cam Ely Ouse and South Level Primacy: 2	B9NW (SW)	519	4	548115 260732
36	OS Water Network Lines  Watercourse Form: Inland river Watercourse Length: 17.3 Watercourse Level: On ground surface Permanent: True Watercourse Name: Not Supplied Catchment Name: Cam Ely Ouse and South Level Primacy: 2	B9NW (NW)	524	4	548202 260988
37	OS Water Network Lines  Watercourse Form: Inland river Watercourse Length: 39.7 Watercourse Level: On ground surface Permanent: True Watercourse Name: River Cam Catchment Name: Cam Ely Ouse and South Level Primacy: 1	B9NW (NW)	524	4	548197 261005
38	OS Water Network Lines  Watercourse Form: Inland river Watercourse Level: Underground Permanent: True Watercourse Name: Catchment Name: Cam Ely Ouse and South Level Primacy: 2	B9NW (SW)	529	4	548103 260679



Order Number: 290270295\_1\_1

# **Agency & Hydrological**

Page 16 of 32

Map ID	Details	Quadrant Reference (Compass Direction)	Estimated Distance From Site	Contact	NGR
39	OS Water Network Lines  Watercourse Form: Inland river Watercourse Length: 47.2 Watercourse Level: On ground surface Permanent: True Watercourse Name: Not Supplied Catchment Name: Cam Ely Ouse and South Level Primacy: 2	B9NW (SW)	530	4	548162 260729
	OS Water Network Lines				
40	Watercourse Form: Inland river Watercourse Length: 11.6 Watercourse Level: On ground surface Permanent: True Watercourse Name: Not Supplied Catchment Name: Cam Ely Ouse and South Level Primacy: 2	B9NW (SW)	535	4	548114 260681
41	OS Water Network Lines  Watercourse Form: Inland river Watercourse Level: On ground surface Permanent: True Watercourse Name: River Cam Catchment Name: Cam Ely Ouse and South Level Primacy: 1	B9NW (SW)	545	4	548114 260681
42	OS Water Network Lines  Watercourse Form: Inland river Watercourse Length: 21.6 Watercourse Level: On ground surface Permanent: True Watercourse Name: Not Supplied Catchment Name: Cam Ely Ouse and South Level Primacy: 2	B13SW (N)	555	4	548241 261006
43	OS Water Network Lines  Watercourse Form: Inland river Watercourse Length: 116.9 Watercourse Level: On ground surface Permanent: True Watercourse Name: River Cam Catchment Name: Cam Ely Ouse and South Level Primacy: 1	B13SW (N)	555	4	548229 261024
44	OS Water Network Lines  Watercourse Form: Inland river Watercourse Length: 235.3 Watercourse Level: On ground surface Permanent: True Watercourse Name: River Cam Catchment Name: Cam Ely Ouse and South Level Primacy: 1	B9SW (SW)	558	4	548119 260658
45	OS Water Network Lines  Watercourse Form: Inland river Watercourse Length: 11.2 Watercourse Level: On ground surface Permanent: True Watercourse Name: Not Supplied Catchment Name: Cam Ely Ouse and South Level Primacy: 2	B9SW (SW)	558	4	548130 260662
46	OS Water Network Lines  Watercourse Form: Inland river Watercourse Length: 15.6  Watercourse Level: On ground surface Permanent: True Watercourse Name: Not Supplied Catchment Name: Cam Ely Ouse and South Level Primacy: 2	B9SW (SW)	567	4	548145 260665
47	OS Water Network Lines  Watercourse Form: Inland river Watercourse Length: 17.3 Watercourse Level: Underground Permanent: True Watercourse Name: Not Supplied Catchment Name: Cam Ely Ouse and South Level Primacy: 2	B9NW (N)	569	4	548248 260991



Order Number: 290270295\_1\_1

# **Agency & Hydrological**

Page 17 of 32

Map ID	Details	Quadrant Reference (Compass Direction)	Estimated Distance From Site	Contact	NGR
48	OS Water Network Lines  Watercourse Form: Inland river Watercourse Length: 43.0  Watercourse Level: On ground surface Permanent: True Watercourse Name: Not Supplied Catchment Name: Cam Ely Ouse and South Level Primacy: 2	B9NW (SW)	578	4	548179 260775
	OS Water Network Lines				
49	Watercourse Form: Inland river Watercourse Length: 60.8 Watercourse Level: On ground surface Permanent: True Watercourse Name: Not Supplied Catchment Name: Cam Ely Ouse and South Level Primacy: 2	B9NW (N)	579	4	548289 260954
50	OS Water Network Lines  Watercourse Form: Inland river Watercourse Level: On ground surface Permanent: True Watercourse Name: Not Supplied Catchment Name: Cam Ely Ouse and South Level Primacy: 2	B5NW (SW)	598	4	548005 260327
51	OS Water Network Lines  Watercourse Form: Inland river Watercourse Length: 14.8 Watercourse Level: On ground surface Permanent: True Watercourse Name: Not Supplied Catchment Name: Cam Ely Ouse and South Level Primacy: 2	B9SW (SW)	605	4	548084 260445
52	OS Water Network Lines  Watercourse Form: Inland river Watercourse Length: 29.6 Watercourse Level: On ground surface Permanent: True Watercourse Name: Not Supplied Catchment Name: Cam Ely Ouse and South Level Primacy: 2	B9SW (S)	618	4	548093 260434
53	OS Water Network Lines  Watercourse Form: Inland river Watercourse Length: 12.1 Watercourse Level: On ground surface Permanent: True Watercourse Name: Not Supplied Catchment Name: Cam Ely Ouse and South Level Primacy: 2	B13SW (N)	624	4	548313 261111
54	OS Water Network Lines  Watercourse Form: Inland river Watercourse Length: 202.7 Watercourse Level: On ground surface Permanent: True Watercourse Name: River Cam Catchment Name: Cam Ely Ouse and South Level Primacy: 1	B13SW (N)	624	4	548301 261114
55	OS Water Network Lines  Watercourse Form: Inland river Watercourse Length: 60.8  Watercourse Level: On ground surface Permanent: True Watercourse Name: Not Supplied Catchment Name: Cam Ely Ouse and South Level Primacy: 2	B13SE (N)	635	4	548345 261065
56	OS Water Network Lines  Watercourse Form: Inland river Watercourse Length: 122.6 Watercourse Level: On ground surface Permanent: True Watercourse Name: Not Supplied Catchment Name: Cam Ely Ouse and South Level Primacy: 2	B5NW (S)	638	4	548036 260253



Order Number: 290270295\_1\_1

# **Agency & Hydrological**

Map ID	Details	Quadrant Reference (Compass Direction)	Estimated Distance From Site	Contact	NGR
57	OS Water Network Lines  Watercourse Form: Inland river Watercourse Length: 8.5 Watercourse Level: On ground surface Permanent: True Watercourse Name: Not Supplied Catchment Name: Cam Ely Ouse and South Level Primacy: 2	B9SW (S)	640	4	548111 260411
	OS Water Network Lines				
58	Watercourse Form: Inland river Watercourse Length: 11.3 Watercourse Level: On ground surface Permanent: True Watercourse Name: Not Supplied Catchment Name: Cam Ely Ouse and South Level Primacy: 2	B9SW (S)	645	4	548111 260411
59	OS Water Network Lines  Watercourse Form: Inland river Watercourse Length: 54.1 Watercourse Level: On ground surface Permanent: True Watercourse Name: Not Supplied Catchment Name: Cam Ely Ouse and South Level Primacy: 2	B9SW (S)	655	4	548117 260402
60	OS Water Network Lines  Watercourse Form: Inland river Watercourse Length: 32.4  Watercourse Level: On ground surface Permanent: True Watercourse Name: Not Supplied Catchment Name: Cam Ely Ouse and South Level Primacy: 2	B9SW (S)	655	4	548122 260402
61	OS Water Network Lines  Watercourse Form: Inland river Watercourse Length: 50.4 Watercourse Level: On ground surface Permanent: True Watercourse Name: Not Supplied Catchment Name: Cam Ely Ouse and South Level Primacy: 2	B5NW (S)	669	4	548071 260248
62	OS Water Network Lines  Watercourse Form: Inland river Watercourse Length: 1.6 Watercourse Level: On ground surface Permanent: True Watercourse Name: Not Supplied Catchment Name: Cam Ely Ouse and South Level Primacy: 2	B5NW (S)	669	4	548037 260254
63	OS Water Network Lines  Watercourse Form: Inland river Watercourse Length: 166.1 Watercourse Level: On ground surface Permanent: True Watercourse Name: Not Supplied Catchment Name: Cam Ely Ouse and South Level Primacy: 1	B13NW (N)	674	4	548058 261663
64	OS Water Network Lines  Watercourse Form: Inland river Watercourse Length: 44.9 Watercourse Level: On ground surface Permanent: True Watercourse Name: Not Supplied Catchment Name: Cam Ely Ouse and South Level Primacy: 1	B13SE (N)	686	4	548365 261295
65	OS Water Network Lines  Watercourse Form: Inland river Watercourse Length: 435.2 Watercourse Level: On ground surface Permanent: True Watercourse Name: River Cam Catchment Name: Cam Ely Ouse and South Level Primacy: 1	B13SE (N)	686	4	548325 261314

Page 18 of 32



# **Agency & Hydrological**

Page 19 of 32

Map ID	Details	Quadrant Reference (Compass Direction)	Estimated Distance From Site	Contact	NGR
66	OS Water Network Lines  Watercourse Form: Inland river Watercourse Length: 7.8 Watercourse Level: On ground surface Permanent: True Watercourse Name: First Public Drain Catchment Name: Cam Ely Ouse and South Level Primacy: 1	B13NW (N)	689	4	548058 261663
67	OS Water Network Lines  Watercourse Form: Inland river Watercourse Length: 7.0 Watercourse Level: Underground Permanent: True Watercourse Name: Not Supplied Catchment Name: Cam Ely Ouse and South Level Primacy: 2	B9SW (S)	693	4	548134 260350
68	OS Water Network Lines  Watercourse Form: Inland river Watercourse Level: On ground surface Permanent: True Watercourse Name: Not Supplied Catchment Name: Cam Ely Ouse and South Level Primacy: 2	B9SW (S)	696	4	548133 260343
69	OS Water Network Lines  Watercourse Form: Inland river Watercourse Level: Underground Permanent: True Watercourse Name: First Public Drain Catchment Name: Cam Ely Ouse and South Level Primacy: 1	B13NW (N)	697	4	548062 261669
70	OS Water Network Lines  Watercourse Form: Inland river Watercourse Length: 130.2 Watercourse Level: On ground surface Permanent: True Watercourse Name: Not Supplied Catchment Name: Cam Ely Ouse and South Level Primacy: 2	B5NW (S)	714	4	548086 260242
71	OS Water Network Lines  Watercourse Form: Inland river Watercourse Length: 113.1 Watercourse Level: On ground surface Permanent: True Watercourse Name: Not Supplied Catchment Name: Cam Ely Ouse and South Level Primacy: 2	B5NW (S)	719	4	548004 260145
72	OS Water Network Lines  Watercourse Form: Inland river Watercourse Length: 189.9 Watercourse Level: On ground surface Permanent: True Watercourse Name: Not Supplied Catchment Name: Cam Ely Ouse and South Level Primacy: 2	B5NW (S)	723	4	548004 260145
73	OS Water Network Lines  Watercourse Form: Inland river Watercourse Length: 139.4 Watercourse Level: On ground surface Permanent: True Watercourse Name: Not Supplied Catchment Name: Cam Ely Ouse and South Level Primacy: 2	B13NE (N)	724	4	548325 261414
74	OS Water Network Lines  Watercourse Form: Inland river Watercourse Level: 55.8 Watercourse Level: Not Supplied Permanent: True Watercourse Name: Not Supplied Catchment Name: Cam Ely Ouse and South Level Primacy: 2	B13NE (N)	814	4	548347 261551



Order Number: 290270295\_1\_1

# **Agency & Hydrological**

Page 20 of 32

Map ID	Details	Quadrant Reference (Compass Direction)	Estimated Distance From Site	Contact	NGR
75	OS Water Network Lines  Watercourse Form: Inland river Watercourse Length: 150.3  Watercourse Level: On ground surface Permanent: True Watercourse Name: Not Supplied Catchment Name: Cam Ely Ouse and South Level Primacy: 2	B13NE (N)	823	4	548361 261649
	OS Water Network Lines				
76	Watercourse Form: Inland river Watercourse Length: 4.8 Watercourse Level: On ground surface Permanent: True Watercourse Name: Not Supplied Catchment Name: Cam Ely Ouse and South Level Primacy: 2	B13NE (N)	854	4	548357 261606
77	OS Water Network Lines  Watercourse Form: Inland river Watercourse Level: On ground surface Permanent: True Watercourse Name: Not Supplied Catchment Name: Cam Ely Ouse and South Level Primacy: 2	B13NE (N)	858	4	548358 261611
78	OS Water Network Lines  Watercourse Form: Inland river Watercourse Length: 92.6 Watercourse Level: On ground surface Permanent: True Watercourse Name: Not Supplied Catchment Name: Cam Ely Ouse and South Level Primacy: 2	B13NE (N)	885	4	548362 261649
79	OS Water Network Lines  Watercourse Form: Inland river Watercourse Length: 8.1 Watercourse Level: On ground surface Permanent: True Watercourse Name: Not Supplied Catchment Name: Cam Ely Ouse and South Level Primacy: 2	B13NE (N)	889	4	548413 261588
80	OS Water Network Lines  Watercourse Form: Inland river Watercourse Length: 52.2 Watercourse Level: Not Supplied Permanent: True Watercourse Name: Not Supplied Catchment Name: Cam Ely Ouse and South Level Primacy: 2	B5SW (S)	891	4	548094 259960
81	OS Water Network Lines  Watercourse Form: Inland river Watercourse Length: 154.5 Watercourse Level: On ground surface Permanent: True Watercourse Name: Not Supplied Catchment Name: Cam Ely Ouse and South Level Primacy: 2	B13NE (NE)	893	4	548546 261526
82	OS Water Network Lines  Watercourse Form: Inland river Watercourse Length: 5.7  Watercourse Level: On ground surface Permanent: True Watercourse Name: Not Supplied Catchment Name: Cam Ely Ouse and South Level Primacy: 2	B13NE (N)	893	4	548413 261595
83	OS Water Network Lines  Watercourse Form: Inland river Watercourse Length: 5.4 Watercourse Level: On ground surface Permanent: True Watercourse Name: Not Supplied Catchment Name: Cam Ely Ouse and South Level Primacy: 2	B13NE (N)	895	4	548412 261601



# **Agency & Hydrological**

Map ID	Details	Quadrant Reference (Compass Direction)	Estimated Distance From Site	Contact	NGR
84	OS Water Network Lines  Watercourse Form: Inland river Watercourse Length: 344.3 Watercourse Level: On ground surface Permanent: True Watercourse Name: Not Supplied Catchment Name: Cam Ely Ouse and South Level Primacy: 2	B13NE (N)	898	4	548412 261607
85	OS Water Network Lines  Watercourse Form: Inland river Watercourse Length: 357.4 Watercourse Level: On ground surface Permanent: True Watercourse Name: Not Supplied Catchment Name: Cam Ely Ouse and South Level Primacy: 2	B5NW (S)	923	4	548191 260038

Order Number: 290270295\_1\_1 Date: 26-Jan-2022 rpr\_ec\_datasheet v53.0 A Landmark Information Group Service Page 21 of 32



### ● LANDMARK INFORMATION GROUP®

Map ID		Details	Quadrant Reference (Compass Direction)	Estimated Distance From Site	Contact	NGR
	Licensed Waste Ma	nagement Facilities (Locations)				
86	Licence Number: Location:  Operator Name: Operator Location: Authority: Site Category: Licence Status: Issued: Last Modified: Expires: Suspended: Revoked: Surrendered: IPPC Reference:	100636 Longacre Farm, Fen Road, Chesterton, Cambridge, Cambridgeshire, CB4 1TU O' Connor Nelson Not Supplied Environment Agency - Anglian Region, Central Area HCI Waste TS + treatment Issued 18th December 2008 Not Supplied Located by supplier to within 10m	B13SW (NW)	416	2	548030 261310
	Local Authority Lan	7 11				
	Name:	South Cambridgeshire District Council - Has supplied landfill data		0	5	548276 260876
	Local Authority Lan	dfill Coverage				
	Name:	Cambridge City Council - Has supplied landfill data		0	6	548069 261315
	Local Authority Lan	dfill Coverage				
	Name:	Cambridgeshire County Council - Has not been able to supply Landfill data		0	7	548276 260876



Page 23 of 32



Map ID		Details	Quadrant Reference (Compass Direction)	Estimated Distance From Site	Contact	NGR
	BGS 1:625,000 Solid	d Geology				
	Description:	Gault Formation And Upper Greensand Formation (Undifferentiated)	B9NW (NW)	0	1	548222 260898
87	BGS Recorded Mine Site Name: Location: Source: Reference: Type: Status: Operator: Operator Location: Periodic Type: Geology: Commodity: Positional Accuracy:	Green End Coprolite Pit Fen Ditton, Cambridge, Cambridgeshire British Geological Survey, National Geoscience Information Service 145307 Opencast Ceased Unknown Operator Not Supplied Cretaceous West Melbury Marly Chalk Formation Coprolite Located by supplier to within 10m	B9NW (S)	659	1	548263 260779
	BGS Recorded Mine					
88	Site Name: Location: Source: Reference: Type: Status: Operator: Operator Location: Periodic Type: Geology: Commodity:	Green End Coprolite Pit Fen Ditton, Cambridge, Cambridgeshire British Geological Survey, National Geoscience Information Service 145304 Opencast Ceased Unknown Operator Not Supplied Cretaceous West Melbury Marly Chalk Formation Coprolite Located by supplier to within 10m	B13SE (NE)	776	1	548454 261081
	BGS Recorded Mine	eral Sites				
89	Periodic Type: Geology: Commodity:	Fen Ditton Shaft Fen Ditton, Cambridge, Cambridgeshire British Geological Survey, National Geoscience Information Service 220517 Underground Ceased Unknown Operator Not Supplied Cretaceous West Melbury Marly Chalk Formation Chalk Located by supplier to within 10m	B5NE (S)	973	1	548407 260270
	Coal Mining Affecte	d Areas				
	In an area that might	not be affected by coal mining				
	Man-Made Mining C Easting: Northing: Distance: Quadrant Reference: Quadrant Reference: Bearing Ref: Cavity Type: Commodity: Solid Geology Detail: Superficial Geology	548300 260800 686 B9 NW S Historical Coprolite Quarry-Potential Mining Coprolite Lower Chalk Formation, Cambridge Greensand, Gault, Lower Greensand, Kimmeridge Clay	B9NW (S)	686	8	548300 260800
	Detail:					
	Man-Made Mining C Easting: Northing: Distance: Quadrant Reference: Quadrant Reference: Bearing Ref: Cavity Type: Commodity: Solid Geology Detail: Superficial Geology Detail:	548300 260700 716 B9 NW S Coprololite Mining-Details unknown Coprollite Lower Chalk Formation, Cambridge Greensand, Gault, Lower Greensand, Kimmeridge Clay	B9NW (S)	716	8	548300 260700





Map ID		Details	Quadrant Reference (Compass Direction)	Estimated Distance From Site	Contact	NGR
	Man-Made Mining C	Man-Made Mining Cavities				
	Easting: Northing: Distance: Quadrant Reference: Quadrant Reference: Bearing Ref: Cavity Type: Commodity: Solid Geology Detail: Superficial Geology Detail:	SE NE Historical Coprolite Quarry-Potential Mining Coprolite Lower Chalk Formation, Cambridge Greensand, Gault, Lower Greensand, Kimmeridge Clay	B13SE (NE)	722	8	548400 261100
	Man-Made Mining C	avities				
	Easting: Northing: Distance: Quadrant Reference: Quadrant Reference: Bearing Ref: Cavity Type: Commodity: Solid Geology Detail: Superficial Geology	548500 261300 849 B13 SE NE Coprololite Mining-Details unknown Coprolite Lower Chalk Formation, Cambridge Greensand, Gault, Lower Greensand, Kimmeridge Clay	B13SE (NE)	849	8	548500 261300
	Non Coal Mining Ar	eas of Great Britain				
		sible Ground Stability Hazards				
	Hazard Potential: Source:	Very Low British Geological Survey, National Geoscience Information Service	(W)	0	1	547981 260838
	Potential for Collap Hazard Potential: Source:	sible Ground Stability Hazards No Hazard British Geological Survey, National Geoscience Information Service	B9NW (NW)	200	1	548251 260893
	Potential for Compr Hazard Potential: Source:	essible Ground Stability Hazards No Hazard British Geological Survey, National Geoscience Information Service	(W)	0	1	547981 260838
	Potential for Compr Hazard Potential: Source:	essible Ground Stability Hazards  Moderate  British Geological Survey, National Geoscience Information Service	B9NW (NW)	200	1	548251 260893
	Potential for Ground Hazard Potential: Source:	d Dissolution Stability Hazards  No Hazard  British Geological Survey, National Geoscience Information Service	B9NW (N)	0	1	548276 260876
	Potential for Lands Hazard Potential: Source:	ide Ground Stability Hazards  Very Low  British Geological Survey, National Geoscience Information Service	B9NW (NW)	0	1	548251 260893
	Potential for Runnin Hazard Potential: Source:	ng Sand Ground Stability Hazards  Very Low  British Geological Survey, National Geoscience Information Service	(W)	0	1	547977 260867
	Potential for Runnin Hazard Potential: Source:	ng Sand Ground Stability Hazards Low British Geological Survey, National Geoscience Information Service	B9NW (NW)	200	1	548251 260893
	Potential for Shrink	ing or Swelling Clay Ground Stability Hazards				
	Hazard Potential: Source:	Moderate British Geological Survey, National Geoscience Information Service	B9NW (NW)	0	1	548199 260962
	Radon Potential - R Affected Area: Source:	adon Affected Areas  The property is in a Lower probability radon area (less than 1% of homes are estimated to be at or above the Action Level).  British Geological Survey, National Geoscience Information Service	B9NW (N)	0	1	548276 260876
		adon Protection Measures  No radon protective measures are necessary in the construction of new dwellings or extensions  British Geological Survey, National Geoscience Information Service	B9NW (N)	0	1	548276 260876



## **Industrial Land Use**

Map ID		Details	Quadrant Reference (Compass Direction)	Estimated Distance From Site	Contact	NGR
00	Contemporary Trad	•	DONINA	047		540040
90	Name: Location: Classification: <b>Status:</b> Positional Accuracy:	M W Hinchliffe Green End, Fen Ditton, Cambridge, Cambridgeshire, CB5 8SX Refrigeration Equipment - Commercial Active Manually positioned to the road within the address or location	B9NW (SW)	617	-	548212 260754
	Contemporary Trad	e Directory Entries				
91	Name: Location: Classification: <b>Status:</b> Positional Accuracy:	Sureclean 68, Howard Road, CAMBRIDGE, CB5 8QP Commercial Cleaning Services Inactive Automatically positioned to the address	B5SW (S)	914	-	548018 259918

Order Number: 290270295\_1\_1 Date: 26-Jan-2022 rpr\_ec\_datasheet v53.0 A Landmark Information Group Service Page 25 of 32



## **Sensitive Land Use**

Map ID		Details	Quadrant Reference (Compass Direction)	Estimated Distance From Site	Contact	NGR
	Areas of Adopted	Green Belt				
92	Authority: Plan Name: Status: Plan Date:	South Cambridgeshire District Council South Cambridgeshire Local Plan Adopted 27th September 2018	B9NW (W)	41	5	548234 260891
	Areas of Adopted	Green Belt				
93	Authority: Plan Name: Status: Plan Date:	Cambridge City Council Proposal Map <b>Adopted</b> 18th October 2018	B13SW (NW)	372	9	548069 261311
	Areas of Adopted	Green Belt				
94	Authority: Plan Name: Status: Plan Date:	Cambridge City Council Proposal Map <b>Adopted</b> 18th October 2018	B5NW (S)	402	9	547994 260108
	Areas of Adopted	Green Belt				
95	Authority: Plan Name: <b>Status:</b> Plan Date:	Cambridge City Council Proposal Map <b>Adopted</b> 18th October 2018	(NW)	707	9	547318 262024
	Local Nature Rese	erves				
96	Name: Multiple Area: Area (m2): Source: Designation Date:	Bramblefields Y 20759.04 Natural England 30th June 2003	(W)	0	10	547402 260627
	Nitrate Vulnerable	Zones				
97	Name: Description: Source:	Ely Ouse And Cut-Off Channel Nvz Surface Water Environment Agency, Head Office	B9NW (N)	0	3	548276 260876
	Nitrate Vulnerable	Zones				
98	Name: Description: Source:	Anglian Chalk Groundwater Environment Agency, Head Office	B9NW (N)	484	3	548276 260876

Order Number: 290270295\_1\_1 Date: 26-Jan-2022 rpr\_ec\_datasheet v53.0 A Landmark Information Group Service



Environment Agency - Head Office Cambridge Gifty Council - Environmental Health And Protection Catcher 2017 Annual Rolling Upda Cambridge Gifty Council - Environmental Health Department October 2017 Annual Rolling Upda Annual Rolling Upda Cottober 2017 Annual Rolling Upda Cottober 2017 Annual Rolling Upda Annual Rolling Upda Cottober 2017 Quarterly Environment Agency - Anglian Region Cottober 2021 Cottobe	Cambridge City Council - Environmental Health Department South Cambridgeshire District Council - Environmental Health Department South Cambridgeshire District Council - Environmental Health Department South Cambridgeshire District Council Discharge Consents Chrivmonnert Agency - Anglian Region Cotober 2017 Cotober 2021 Counterly Enforcement and Prohibition Notices Environment Agency - Anglian Region March 2013 Environment Agency - Anglian Region March 2013 March 2014 Variable Cotober 2014 Variable Cotober 2014 Variable Cotober 2014 March 2013 March 2014 March 2015 March 2014 March 2014 March 2015 March 2014 March 2015 March 2014 March 2014 March 2014 March 2014 March 2014 March 2015 March 2014 March 2015 March 2014 March 2014 March 2015 March 2014 March 2015 March 2014 March 2015 March 2014 March 2015 March 2014 March 2013 March 2014 March 2013 March 2013 March 2013 March 2013 March 2013 March 2015 March 2014 March 2015 March 2014 March 2015 March 2017 M	Agency & Hydrological	Version	Update Cycle
Cambridge City Council - Environmental Health And Protection South Cambridgeshire District Council - Environmental Health Department South Cambridgeshire District Council - Environmental Health Department South Cambridgeshire District Council - Environmental Health Department South Cambridgeshire District Council - Environmental Region Cotober 2017 Annual Rolling Upda Discharge Consents Controlled March 2013 Cotober 2021 Council - Cotober 2021 Cotober 202	Cambridge City Council - Environmental Health Department October 2017 Annual Rolling Up Annual Rolling Up Citober 2017 Annual Rolling Up Citober 2018 Discharge Consense Citober 2018 Annual Rolling Up Citober 2018 Annual Rolling Up Citober 2018 Annual Rolling Up Citober 2014 Annual Rolling Up Cambridge City Council - Environmental Health Department October 2014 Annual Rolling Up Cambridge City Council - Environmental Health Department October 2014 Annual Rolling Up Cambridge City Council - Environmental Health Department October 2014 Annual Rolling Up Cambridge City Council - Environmental Health Department October 2014 Annual Rolling Up Cambridge City Council - Environmental Health Department October 2014 Annual Rolling Up Cambridge City Council - Environmental Health Department October 2014 Annual Rolling Up Cambridge City Council - Environmental Health Department October 2014 Annual Rolling Up Cambridge City Council - Environmental Health Department October 2014 Annual Rolling Up Cambridge City Council - Environmental Health Department October 2014 Annual Rolling Up Cambridge Solity Council - Environmental Health Department October 2014 Annual Rolling Up Cambridge Solity Council - Environmental Health Department October 2014 Annual Rolling Up Cambri	Contaminated Land Register Entries and Notices		
East Cambridgeshire District Council - Environmental Health Department October 2017 Annual Rolling Upda Discharge Consents Environment Agency - Anglian Region October 2021 Quarterly Environment Agency - Anglian Region March 2013  Integrated Pollution Controls Environment Agency - Anglian Region March 2013  Integrated Pollution Prevention And Control East Cambridgeshire District Council - Environmental Health Department October 2014 Variable Coal Authority Integrated Pollution Prevention And Control East Cambridgeshire District Council - Environmental Health Department South Cambridgeshire District Council - Environmental Health Department October 2014 Variable Coal Authority Pollution Prevention And Control East Cambridge City Council - Environmental Health Department October 2014 Variable Coal Authority Pollution Prevention And Control East Cambridge City Council - Environmental Health Department October 2014 Variable Coal Authority Pollution Prevention and Control East Cambridge City Council - Environmental Health Department October 2014 Variable Coal Authority Pollution Prevential Health And Protection October 2014 Variable Coal Authority Pollution Prevential Health And Protection October 2014 Variable Coal Authority Pollution Prevential Health Department October 2014 Annual Rolling Upda Annual Rolling	East Cambridgeshire District Council - Environmental Health Department South Cambridgeshire District Council - Environmental Health Department South Cambridgeshire District Council - Environmental Realth Department South Cambridgeshire District Council - Environmental Realth Department South Cambridgeshire District Council - Environmental Realth Department Coctober 2014  Quarterly  Coctober 2017  Quarterly  Council - Environment Agency - Anglian Region Integrated Pollution Prevention And Control Environment Agency - Anglian Region Integrated Pollution Prevention And Control East Cambridgeshire District Council - Environmental Health Department Coctober 2014 Coctober 2015 Coctober	Environment Agency - Head Office	June 2020	Annually
South Cambridgeshire District Council Environmental Health Department October 2014 Variable Cambridgeshire District Council - Environmental Health And Protection South Cambridgeshire District Council - Environmental Health Department October 2014 Variable Cambridgeshire District Council - Environmental Health Department October 2014 Variable Cambridgeshire District Council - Environmental Health Department October 2014 Variable Cambridgeshire District Council - Environmental Health Department October 2014 Variable Cambridgeshire District Council - Environmental Health Department October 2014 Variable Cambridgeshire District Council - Environmental Health Department October 2014 Variable Cambridgeshire District Council - Environmental Health Department October 2014 Variable Cambridge City Council - Environmental Health Department October 2014 Variable Cambridge City Council - Environmental Health Department October 2014 Variable Cambridge City Council - Environmental Health Department October 2014 Variable Cambridge City Council - Environmental Health Department October 2014 Variable September 2014 Variable Cambridge City Council - Environmental Health Department October 2014 Variable September 2014 Variable Cambridge City Council - Environmental Health Department October 2014 Variable Variable South Cambridges City Council - Environmental Health Department October 2014 Variable Variable October 2014 Variable South Cambridge City Council - Environmental Health Department October 2014 Variable O	South Cambridgeshire District Council Environmental Health Department October 2014 Ouralefly United Council Environmental Health And Protection September 2014 Ouralefly United Council Environmental Health And Protection September 2014 Ouralefly United Council Environmental Health Department October 2014 Ouralefly O	Cambridge City Council - Environmental Health And Protection	October 2017	Annual Rolling Update
Discharge Consents Environment Agency - Anglian Region Cotober 21  Quarterly Local Authority Integrated Pollution Prevention And Control East Cambridgeshire District Council - Environmental Health Department Cotober 2014 Cotober 2015 Cotober 2015 Cotober 2015 Cotober 2017 Cotober 2017 Cotober 2017 Cotober 2017 Cotober 2	Discharge Consents Environment Agency - Anglian Region Environment Agency - Anglian Region Environment Agency - Anglian Region Integrated Pollution Controls Environment Agency - Anglian Region Integrated Pollution Prevention And Control Environment Agency - Anglian Region Integrated Pollution Prevention And Control Environment Agency - Anglian Region Integrated Pollution Prevention And Control Environment Agency - Anglian Region Integrated Pollution Prevention And Control East Cambridgeshire District Council - Environmental Health Department Coal Authority Integrated Pollution Prevention And Control East Cambridgeshire District Council - Environmental Health Department Combridge City Council - Environmental Health Department Combridge City Council - Environmental Health Department Combridge City Council - Environmental Health Department Coarbidge City Council - Environmental Health Coarbidge City Council - Environmental Hea	East Cambridgeshire District Council - Environmental Health Department	October 2017	Annual Rolling Update
Environment Agency - Anglian Region  Environment Agency - Anglian Region  March 2013  March 2014  March 2015  March 2014  March 2015  March 2014  March 2015  March 2014  March 2015  March 2014  March 2015  March 2015  March 2014  March 2015  March 2015  March 2014  March 2015  March 2016  March 2015  March 2016  March 2015  March 2016  Marc	Environment Agency - Anglian Region  Enforcement and Prohibition Notices Environment Agency - Anglian Region  Integrated Pollution Controls Environment Agency - Anglian Region  Integrated Pollution Prevention And Control Environment Agency - Anglian Region  Environment Agency - Anglian Region  Integrated Pollution Prevention And Control Environment Agency - Anglian Region  Local Authority Integrated Pollution Prevention And Control East Cambridgeshire District Council - Environmental Health Department South Cambridgeshire District Council - Environmental Health Department Cambridge City Council - Environmental Health Department Cambridge City Council - Environmental Health Department Catober 2014 Cambridge City Council - Environmental Health Department Catober 2014 Cambridge City Council - Environmental Health Department Catober 2014 Cambridge City Council - Environmental Health Department Catober 2014 Cambridge City Council - Environmental Health Department Catober 2014 Cambridge City Council - Environmental Health Department Catober 2014 Cambridge City Council - Environmental Health Department Catober 2014 Cambridge City Council - Environmental Health Department Catober 2014 Cambridge City Council - Environmental Health Department Catober 2014 Cambridge City Council - Environmental Health Department Cambridge City Council - Environmental Health Catober Catober 2014 Cambridge City Council - Envi	South Cambridgeshire District Council	October 2017	Annual Rolling Update
Enforcement and Prohibition Notices Environment Agency - Anglian Region  Integrated Pollution Controls Environment Agency - Anglian Region  Integrated Pollution Controls Environment Agency - Anglian Region  October 21  Quarterly  Local Authority Integrated Pollution Prevention And Control East Cambridgeshire District Council - Environmental Health Department South Cambridgeshire District Council - Environmental Health Department Combridges City Council - Environmental Health Popartment Conclad Authority Pollution Prevention and Control  East Cambridges City Council - Environmental Health Department Council Authority Pollution Prevention and Controls  East Cambridgeshire District Council - Environmental Health Department Council Authority Pollution Prevention and Controls  East Cambridgeshire District Council - Environmental Health Department Council Authority Pollution Prevention and Controls  East Cambridgeshire District Council - Environmental Health Department Council Authority Pollution Prevention and Control September 2014 Council Environmental Health Popartment Council - Environmental Health Protection  Local Authority Pollution Prevention and Control Enforcements  East Cambridgeshire District Council - Environmental Health Department Council - Environmental Health Popartment Council - Environmental Healt	Enforcement and Prohibition Notices Environment Agency - Anglian Region Integrated Pollution Controls Environment Agency - Anglian Region Integrated Pollution Controls Environment Agency - Anglian Region Integrated Pollution Prevention And Control Environment Agency - Anglian Region Cotober 21  Counterly Local Authority Integrated Pollution Prevention And Control East Cambridgeshire District Council - Environmental Health Department Cotober 2014 Council - Environmental Health Department Cotober 2014 Council - Environmental Health Department Cotober 2014 Corabidge City Council - Environmental Health Department Cotober 2014 Cotober 2014 Corabidge City Council - Environmental Health Department Cotober 2014 Corabidge City Council - Environmental Health Department Cotober 2014 Cotober 2015 Cotober 2015 Cotober 2015 Cotober 2015 Cotober 2017 Co	Discharge Consents		
Environment Agency - Anglian Region Integrated Pollution Controls Environment Agency - Anglian Region Integrated Pollution Prevention And Control Environment Agency - Anglian Region Integrated Pollution Prevention And Control Environment Agency - Anglian Region Cacal Authority Integrated Pollution Prevention And Control East Cambridgeshire District Council - Environmental Health Department Cambridgeshire District Council - Environmental Health Department Cambridge City Council - Environmental Health Department Cambridge City Council - Environmental Health Department Cambridge City Council - Environmental Health Department Cacal Authority Pollution Prevention and Controls East Cambridgeshire District Council - Environmental Health Department Cambridge City Council - Environmental Health Department Carabridge City Council - Environmental Health Carabridge City Council - Environment Carabridge City Council -	Environment Agency - Anglian Region Integrated Pollution Controls Environment Agency - Anglian Region Integrated Pollution Prevention And Control Environment Agency - Anglian Region Integrated Pollution Prevention And Control Environment Agency - Anglian Region Coctober 21 Quarterly Local Authority Integrated Pollution Prevention And Control East Cambridgeshire District Council - Environmental Health Department Coctober 2014 Council - Environmental Health Department Coctober 2014 Council - Environmental Health Department Coctober 2014 Council - Environmental Health And Protection September 2014 Coctober 2014 Council - Environmental Health Department Coctober 2014 Coctober 2014 Council - Environmental Health Department Coctober 2014 Council - Environmental Health Council - Environmental Health Coctober 2014 Council - Environmental Health Council - Environmental Health Coctober 2014 Council - Environment Agency - Anglian Region Controlled Waters Environment Agency - Anglian Region March 2013 Council - Environment Agency - Anglian Region Coctober 2021 Council - Environment Agency - Anglian Region Coctober 2021 Council - Environ	Environment Agency - Anglian Region	October 2021	Quarterly
Integrated Poliution Controls Environment Agency - Anglian Region Integrated Poliution Prevention And Control Environment Agency - Anglian Region October 21 Quarterly Local Authority Integrated Poliution Prevention And Control Environment Agency - Anglian Region October 2014 Variable South Cambridgeshire District Council - Environmental Health Department October 2014 Variable South Cambridgeshire District Council - Environmental Health Department October 2014 Variable Local Authority Poliution Prevention and Controls East Cambridgeshire District Council - Environmental Health Department October 2014 Annual Rolling Upda South Cambridgeshire District Council - Environmental Health Department October 2014 Annual Rolling Upda Cambridge City Council - Environmental Health Department October 2014 Annual Rolling Upda Cambridge City Council - Environmental Health Department October 2014 Annual Rolling Upda Cambridge City Council - Environmental Health Department October 2014 Not Applicable Local Authority Poliution Prevention and Control Enforcements East Cambridgeshire District Council - Environmental Health Department October 2014 Variable South Cambridgeshire District Council - Environmental Health Department October 2014 Variable South Cambridgeshire Ostrict Council - Environmental Health Department October 2014 Variable October 2014 Variable Nearest Surface Water Feature Ordinance Survey November 2021 Pollution Incidents to Controlled Waters Environment Agency - Anglian Region September 1999 Prosecutions Relating to Authorised Processes Environment Agency - Anglian Region June 2016 As notified River Quality Environment Agency - Maglian Region June 2016 As notified River Quality Biology Sampling Points Environment Agency - Head Office April 2012 Annually River Quality Chemistry Sampling Points Environment Agency - Anglian Region October 2021 Quarterly Water Abstractions Environment Agency - Anglian Region October 2021 Quarterly Water Abstractions Environment Agency - Anglian Region October 2017 Groundwater Vulnerab	Integrated Pollution Controls Environment Agency - Anglian Region Integrated Pollution Prevention And Control Environment Agency - Anglian Region Integrated Pollution Prevention And Control Environment Agency - Anglian Region October 21 Quarterly Local Authority Integrated Pollution Prevention And Control East Cambridgeshire District Council - Environmental Health Department South Cambridgeshire District Council - Environmental Health Department Coctober 2014 Carabidge City Council - Environmental Health And Protection East Cambridgeshire District Council - Environmental Health Department Coctober 2014 Carabidgeshire District Council - Environmental Health Department Coctober 2014 Canbridgeshire District Council - Environmental Health Department Coctober 2014 Carabridgeshire District Council - Environmental Health Department Coctober 2014 Carabridgeshire District Council - Environmental Health Coctober 2014 Carabridge City Council - Environmental Health Department Coctober 2014 Carabridge City Council - Environmental Health Department Coctober 2014 Carabridge City Council - Environmental Health And Protection November 2021 Cordanace Survey Pollution Incidents to Controlled Waters Environment Agency - Anglian Region September 1999 Prosecutions Relating to Authorised Processes Environment Agency - Anglian Region July 2015  Prosecutions Relating to Controlled Waters Environment Agency - Anglian Region July 2016 As notified River Quality Environment Agency - Head Office April 2012 Annually River Quality Chemistry Sampling Points Environment Agency - Head Office April 2012 Annually Water Abstractions Env	Enforcement and Prohibition Notices		
Environment Agency - Anglian Region Integrated Pollution Prevention And Control Environment Agency - Anglian Region October 21 Quarterly Local Authority Integrated Pollution Prevention And Control East Cambridgeshire District Council - Environmental Health Department October 2014 Variable South Cambridgeshire District Council - Environmental Health Department October 2014 Variable Cambridge City Council - Environmental Health Department Cambridge City Council - Environmental Health And Protection East Cambridgeshire District Council - Environmental Health Department Cambridge City Council - Environmental Health Department Cottober 2014 Annual Rolling Upda South Cambridgeshire District Council - Environmental Health Department Cottober 2014 Annual Rolling Upda Cambridge City Council - Environmental Health Pepartment Cottober 2014 Annual Rolling Upda Cambridge City Council - Environmental Health Department Cottober 2014 Annual Rolling Upda Cambridge City Council - Environmental Health Department Cottober 2014 Variable Cambridge City Council - Environmental Health Department Cottober 2014 Variable Cambridge City Council - Environmental Health Department Cottober 2014 Variable Cambridge City Council - Environmental Health Department Cottober 2014 Variable Cambridge City Council - Environmental Health Department Cottober 2014 Variable Cambridge City Council - Environmental Health Department Cottober 2014 Variable Cambridge City Council - Environmental Health Department Cottober 2014 Variable Cambridge City Council - Environmental Health Department Cottober 2014 Variable Cambridge City Council - Environmental Health Department Cottober 2014 Variable Cambridge City Council - Environmental Health Department Cottober 2014 Variable Cambridge City Council - Environmental Health Department Cottober 2014 Variable Cambridge City Council - Environmental Health Order Council Medical Council - Environment Agency - Anglian Region Cottober 2015 Cambridgeshire District Council - Environmental Health Order Council Medical Council -	Environment Agency - Anglian Region Integrated Pollution Prevention And Control East Cambridgeshire District Council - Environmental Health Department Canthoridy Pollution Prevention and Control East Cambridgeshire District Council - Environmental Health Department Council - Environmental Health And Protection September 2014 Carbridge City Council - Environmental Health Department Council - Environmental Health And Protection September 2014 Carbridge City Council - Environmental Health Department Council - Environmental Health And Protection Council - Environmental Health And Protection Council - Environmental Health And Protection Council - Environmental Health Department Council - Environment Department Council - Environmental Health Department Council - Environment Department Council - Environment Department Council - Environment Department Council - Envi	Environment Agency - Anglian Region	March 2013	
Environment Agency - Anglian Region Integrated Pollution Prevention And Control Environment Agency - Anglian Region October 21 Quarterly Local Authority Integrated Pollution Prevention And Control East Cambridgeshire District Council - Environmental Health Department October 2014 Variable South Cambridgeshire District Council - Environmental Health Department October 2014 Variable Cambridge City Council - Environmental Health Department Cambridge City Council - Environmental Health And Protection East Cambridgeshire District Council - Environmental Health Department Cambridge City Council - Environmental Health Department Cottober 2014 Annual Rolling Upda South Cambridgeshire District Council - Environmental Health Department Cottober 2014 Annual Rolling Upda Cambridge City Council - Environmental Health Pepartment Cottober 2014 Annual Rolling Upda Cambridge City Council - Environmental Health Department Cottober 2014 Annual Rolling Upda Cambridge City Council - Environmental Health Department Cottober 2014 Variable Cambridge City Council - Environmental Health Department Cottober 2014 Variable Cambridge City Council - Environmental Health Department Cottober 2014 Variable Cambridge City Council - Environmental Health Department Cottober 2014 Variable Cambridge City Council - Environmental Health Department Cottober 2014 Variable Cambridge City Council - Environmental Health Department Cottober 2014 Variable Cambridge City Council - Environmental Health Department Cottober 2014 Variable Cambridge City Council - Environmental Health Department Cottober 2014 Variable Cambridge City Council - Environmental Health Department Cottober 2014 Variable Cambridge City Council - Environmental Health Department Cottober 2014 Variable Cambridge City Council - Environmental Health Department Cottober 2014 Variable Cambridge City Council - Environmental Health Order Council Medical Council - Environment Agency - Anglian Region Cottober 2015 Cambridgeshire District Council - Environmental Health Order Council Medical Council -	Environment Agency - Anglian Region Integrated Pollution Prevention And Control East Cambridgeshire District Council - Environmental Health Department Canthoridy Pollution Prevention and Control East Cambridgeshire District Council - Environmental Health Department Council - Environmental Health And Protection September 2014 Carbridge City Council - Environmental Health Department Council - Environmental Health And Protection September 2014 Carbridge City Council - Environmental Health Department Council - Environmental Health And Protection Council - Environmental Health And Protection Council - Environmental Health And Protection Council - Environmental Health Department Council - Environment Department Council - Environmental Health Department Council - Environment Department Council - Environment Department Council - Environment Department Council - Envi	Integrated Pollution Controls		
Environment Agency - Anglian Region  Local Authority Integrated Pollution Prevention And Control East Cambridgeshire District Council - Environmental Health Department South Cambridgeshire District Council - Environmental Health Department Cambridge City Council - Environmental Health Department Cambridge City Council - Environmental Health Department Cambridge City Council - Environmental Health And Protection  East Cambridgeshire District Council - Environmental Health Department Cotal Authority Pollution Prevention and Controls Cambridge City Council - Environmental Health And Protection Cambridge City Council - Environmental Health And Protection Cambridge City Council - Environmental Health And Protection Cambridge City Council - Environmental Health Department Cotal Authority Pollution Prevention and Control Enforcements Cast Cambridgeshire District Council - Environmental Health Department Council Cambridge City Council - Environmental Health Department Council Cambridge City Council - Environmental Health And Protection Council Cambridge City Council - Environmental Health And Protection Council Cambridgeshire District Council - Environmental Health Department Council Cambridgeshire District Council - Environment Agency - Anglian Region Council Cambridgeshire District Council - Environment Agency - Head Office Council Cambridgeshire District Council - Environment Agency - Anglian Region Council Cambridgeshire District Coun	Environment Agency - Anglian Region October 21 Quarterly Local Authority Integrated Pollution Prevention And Control East Cambridgeshire District Council - Environmental Health Department October 2014 Variable South Cambridgeshire District Council - Environmental Health Department October 2014 Variable Cambridges City Council - Environmental Health And Protection September 2014 Variable Local Authority Pollution Prevention and Controls East Cambridgeshire District Council - Environmental Health Department October 2014 Annual Rolling Up Annual Rolling Up Cambridgeshire District Council - Environmental Health Department October 2014 October 2014 Annual Rolling Up Cambridgeshire District Council - Environmental Health Department October 2014 October 20		January 2009	
Environment Agency - Anglian Region  Local Authority Integrated Pollution Prevention And Control East Cambridgeshire District Council - Environmental Health Department South Cambridgeshire District Council - Environmental Health Department Cambridge City Council - Environmental Health Department Cambridge City Council - Environmental Health Department Cambridge City Council - Environmental Health And Protection  East Cambridgeshire District Council - Environmental Health Department Cotober 2014 Cambridge City Council - Environmental Health And Protection Cambridge City Council - Environmental Health Department Cotober 2014 Cambridge City Council - Environmental Health Department Cotober 2014 Cambridge City Council - Environmental Health Department Cotober 2014 Cambridge City Council - Environmental Health Department Cotober 2014 Cambridge City Council - Environmental Health Department Cotober 2014 Cambridge City Council - Environmental Health Department Cotober 2014 Cambridge City Council - Environmental Health Popartment Cotober 2014 Cambridge City Council - Environmental Health Department Cotober 2014 Cambridge City Council - Environmental Health And Protection September 2014 Cambridge City Council - Environmental Health Popartment Cotober 2014 Cambridge City Council - Environmental Health Popartment Cotober 2014 Cambridge City Council - Environmental Health Popartment Cotober 2014 Cambridge City Council - Environmental Health Popartment Cotober 2014 Cambridge City Council - Environmental Health Popartment Cotober 2014 Cambridge City Council - Environmental Health Popartment Cotober 2014 Cambridge City Council - Environment Agency - Anglian Region Cotober 2015 Cambridge City Council - Environment Agency - Head Office Cotober 2015 Cambridge City Council - Environment Agency - Anglian Region Cotober 2014 Cambridge City Council - En	Environment Agency - Anglian Region October 21 Quarterly Local Authority Integrated Pollution Prevention And Control East Cambridgeshire District Council - Environmental Health Department October 2014 Variable South Cambridgeshire District Council - Environmental Health Department October 2014 Variable Cambridges City Council - Environmental Health And Protection September 2014 Variable Local Authority Pollution Prevention and Controls East Cambridgeshire District Council - Environmental Health Department October 2014 Annual Rolling Up Annual Rolling Up Cambridgeshire District Council - Environmental Health Department October 2014 October 2014 Annual Rolling Up Cambridgeshire District Council - Environmental Health Department October 2014 Not Applicable Local Authority Pollution Prevention and Control Enforcements East Cambridgeshire District Council - Environmental Health Department October 2014 Octob	Integrated Pollution Prevention And Control		
Local Authority Integrated Pollution Prevention And Control East Cambridgeshire District Council - Environmental Health Department South Cambridgeshire District Council - Environmental Health Department Cambridge City Council - Environmental Health Department Cambridge City Council - Environmental Health And Protection  Local Authority Pollution Prevention and Controls East Cambridgeshire District Council - Environmental Health Department Council Environmental Health Department Cotober 2014 Council - Environmental Health Department Cotober 2014 Council - Environmental Health Department Cotober 2014 Council - Environmental Health And Protection Council - Environmental Health Department Cotober 2014 Variable Cotober 2014 Variable September 2014 Variable Cotober 2014 Cotober 2014 Variable Cotober 2015 Variab	Local Authority Integrated Pollution Prevention And Control East Cambridgeshire District Council - Environmental Health Department Cambridge City Council - Environmental Health And Protection Cambridge City Council - Environmental Health And Protection September 2014 Variable Cambridge City Council - Environmental Health And Protection September 2014 Variable Cand Authority Pollution Prevention and Controls East Cambridgeshire District Council - Environmental Health Department Council Cambridgeshire District Council - Environmental Health Department Cambridge City Council - Environmental Health And Protection Cambridge City Council - Environmental Health And Protection Cambridgeshire District Council - Environmental Health Department Cambridgeshire District Council - Environmental Health Department Coctober 2014 Cambridgeshire District Council - Environmental Health Department Coctober 2014 Cambridgeshire District Council - Environmental Health Department Coctober 2014 Cambridgeshire District Council - Environmental Health Department Coctober 2014 Council - Environmental Health And Protection Cambridge City Council - Environmental Health And Protection Cambridge City Council - Environmental Health And Protection Cambridge City Council - Environmental Health And Protection Coctober 2014 Coctober 2015 Coctober 2017 Coctober 20		October 21	Quarterly
East Cambridgeshire District Council - Environmental Health Department Coctober 2014 Contrologoshire District Council - Environmental Health Department Coctober 2014 Contrologoshire District Council - Environmental Health And Protection Cash Authority Pollution Prevention and Controls East Cambridgeshire District Council - Environmental Health Contrologoshire District Council - Environment Agency - Anglian Region  Prosecutions Relating to Controlled Waters Environment Agency - Anglian Region  March 2013  March 2013  March 2013  March 2014  Annual Rolling Upda  An	East Cambridgeshire District Council - Environmental Health Department South Cambridgeshire District Council - Environmental Health Department Cambridge City Council - Environmental Health Department Cambridge City Council - Environmental Health Department East Cambridgeshire District Council - Environmental Health Department Cambridge Shire District Council - Environmental Health Department Cambridge City Council - Environmental Health Department Cotober 2014 Cambridge City Council - Environmental Health Department Cotober 2014 Cambridge City Council - Environmental Health Department Cotober 2014 Cambridge City Council - Environmental Health And Protection Cambridge City Council - Environmental Health Department Cotober 2014 Cambridge City Council - Environmental Health Department Cotober 2014 Cambridge City Council - Environmental Health Department Cotober 2014 Cambridge City Council - Environmental Health Department Cotober 2014 Cambridge City Council - Environmental Health Department Cotober 2014 Cambridge City Council - Environmental Health Department Cotober 2014 Cambridge City Council - Environmental Health And Protection Cordinance Survey November 2021 Cordinance Survey November 2021  Pollution Incidents to Controlled Waters Environment Agency - Anglian Region September 1999 Prosecutions Relating to Controlled Waters Environment Agency - Anglian Region July 2015  Prosecutions Relating to Controlled Waters Environment Agency - Anglian Region March 2013  Registered Radioactive Substances Environment Agency - Head Office November 2021 Not Applicable River Quality Chemistry Sampling Points Environment Agency - Head Office April 2012 Annually River Quality Chemistry Sampling Points Environment Agency - Head Office April 2012 Annually Water Abstractions Environment Agency - Anglian Region October 2021 Quarterly Water Abstractions Environment Agency - Anglian Region October 2021 Counterly Water Industry Act Referrals Environment Agency - Anglian Region			,
South Cambridgeshire District Council - Environmental Health Department Cambridge City Council - Environmental Health And Protection September 2014 Variable Cambridge City Council - Environmental Health And Protection Cocal Authority Pollution Prevention and Controls  East Cambridgeshire District Council - Environmental Health Department October 2014 Annual Rolling Upda Cambridgeshire District Council - Environmental Health Department October 2014 Annual Rolling Upda Cambridge Stiry Council - Environmental Health And Protection September 2014 Variable Local Authority Pollution Prevention and Control Enforcements  East Cambridgeshire District Council - Environmental Health Department October 2014 Variable South Cambridgeshire District Council - Environmental Health Department October 2014 Variable Cambridge City Council - Environmental Health Department October 2014 Variable Cambridge City Council - Environmental Health Department October 2014 Variable Cambridge City Council - Environmental Health Department October 2014 Variable Cambridge City Council - Environmental Health Popartment October 2014 Variable Cambridge City Council - Environmental Health Popartment October 2014 Variable Cambridge City Council - Environmental Health Department October 2014 Variable Cambridge City Council - Environmental Popartment October 2014 Variable Cambridge City Council - Environmental Health Department October 2014 Variable Cambridge City Council - Environmental Health Department Cambridge City Council - Environment Popartment Popartment Region September 2014 Variable Variable Cambridge Cambrid	South Cambridgeshire District Council - Environmental Health Department September 2014 Variable Cambridge City Council - Environmental Health And Protection  East Cambridgeshire District Council - Environmental Health Department October 2014 Annual Rolling Up South Cambridgeshire District Council - Environmental Health Department October 2014 Annual Rolling Up Cambridgeshire District Council - Environmental Health Department October 2014 Not Applicabil Coambridgeshire District Council - Environmental Health Department October 2014 Not Applicabil Coambridgeshire District Council - Environmental Health Department October 2014 Variable South Cambridgeshire District Council - Environmental Health Department October 2014 Variable October 2014 Variable Cambridgeshire District Council - Environmental Health Department October 2014 Variable October 2017 Vater October 2017 Oct	• •	October 2014	Variable
Cambridge City Council - Environmental Health And Protection  Local Authority Pollution Prevention and Controls East Cambridgeshire District Council - Environmental Health Department South Cambridgeshire District Council - Environmental Health Department Cambridge City Council - Environmental Health And Protection September 2014 Cambridge City Council - Environmental Health And Protection Cambridges City Council - Environmental Health And Protection Cambridgeshire District Council - Environmental Health Department Coctober 2014 Card Annual Rolling Upda Not Applicable Cord Annual Rolling Upda Not Applicable Coctober 2014 Cyariable Cotober 2014 Cyariable Cyariable Cotober 2014 Cyariable Cyariable Cotober 2014 Cyariable Cyariable Cyariable Cotober 2014 Cyariable Cyar	Cambridge City Council - Environmental Health And Protection  Local Authority Pollution Prevention and Controls East Cambridgeshire District Council - Environmental Health Department South Cambridgeshire District Council - Environmental Health Department Cambridge City Council - Environmental Health Department Cambridge City Council - Environmental Health Department Cambridge City Council - Environmental Health And Protection Cambridge City Council - Environmental Health Department Cambridge City Council - Environmental Health Department Cotober 2014 Cotober 2017 Cotober			
Local Authority Pollution Prevention and Controls East Cambridgeshire District Council - Environmental Health Department Cambridge City Council - Environmental Health Department Cambridge City Council - Environmental Health Department Cambridge City Council - Environmental Health And Protection September 2014 Not Applicable  October 2014 Variable Cambridge City Council - Environmental Health Department Cotober 2014 Cambridge City Council - Environmental Health Department Cambridge City Council - Environmental Health And Protection  Notember 2014  Not Applicable  Not Applicable  Variable Cotober 2014 Variable Cotober 2015 Variable Cotober 2017 Variable Cotober 2018 Variable Cotober 2017 Variable Cotober 2017 Variable Cotober 2018 V	Local Authority Pollution Prevention and Controls East Cambridgeshire District Council - Environmental Health Department Cambridgeshire District Council - Environmental Health Department Cambridgeshire District Council - Environmental Health Department Cambridge City Council - Environmental Health And Protection Cambridge City Council - Environmental Health And Protection Cast Cambridgeshire District Council - Environmental Health Department Catober 2014 Cotober 2015 Cotober 2017 C	•		
East Cambridgeshire District Council - Environmental Health Department South Cambridgeshire District Council - Environmental Health Department South Cambridgeshire District Council - Environmental Health Department Scambridge City Council - Environmental Health And Protection September 2014 Not Applicable Local Authority Pollution Prevention and Control Enforcements East Cambridgeshire District Council - Environmental Health Department October 2014 Cambridgeshire District Council - Environmental Health Department Cambridgeshire District Council - Environmental Health Department Cambridge City Council - Environmental Health Department Cambridge City Council - Environmental Health And Protection September 2014 Variable Variable Nearest Surface Water Feature Ordnance Survey November 2021 Pollution Incidents to Controlled Waters Environment Agency - Anglian Region Prosecutions Relating to Authorised Processes Environment Agency - Anglian Region Prosecutions Relating to Controlled Waters Environment Agency - Anglian Region March 2013 Registered Radioactive Substances Environment Agency - Anglian Region March 2013 Registered Radioactive Substances Environment Agency - Head Office November 2001 Not Applicable River Quality Environment Agency - Head Office November 2001 Not Applicable River Quality Biology Sampling Points Environment Agency - Head Office April 2012 Annually Substantiated Pollution Incident Register Environment Agency - Anglian Region - Central Area October 2021 Quarterly Water Abstractions Environment Agency - Anglian Region October 2021 Quarterly Water Industry Act Referrals Environment Agency - Anglian Region October 2017 Groundwater Vulnerability Map Environment Agency - Anglian Region October 2018 As notified Groundwater Vulnerability - Soluble Rock Risk	East Cambridgéshire District Council - Environmental Health Department South Cambridgeshire District Council - Environmental Health Department Cotambridgeshire District Council - Environmental Health Department September 2014 Annual Rolling Up Cambridge City Council - Environmental Health And Protection September 2014 Not Applicable Local Authority Pollution Prevention and Control Enforcements East Cambridgeshire District Council - Environmental Health Department Cotaber 2014 South Cambridgeshire District Council - Environmental Health Department Cotambridge City Council - Environmental Health Department South Cambridgeshire District Council - Environmental Health Department September 2014 Variable Variable Variable Variable Nearest Surface Water Feature Ordnance Survey November 2021 Pollution Incidents to Controlled Waters Environment Agency - Anglian Region Prosecutions Relating to Authorised Processes Environment Agency - Anglian Region July 2015 Prosecutions Relating to Controlled Waters Environment Agency - Anglian Region Ageistered Radioactive Substances Environment Agency - Head Office November 2001 Not Applicable River Quality Environment Agency - Head Office November 2001 Not Applicable River Quality Biology Sampling Points Environment Agency - Head Office April 2012 Annually Substantiated Pollution Incident Register Environment Agency - Anglian Region October 2021 Quarterly Water Abstractions Environment Agency - Anglian Region October 2021 Quarterly Water Industry Act Referrals Environment Agency - Anglian Region October 2017 Groundwater Vulnerability Map			
South Cambridgeshire District Council - Environmental Health Department Cambridge City Council - Environmental Health And Protection September 2014 September 2014 Not Applicable  Local Authority Pollution Prevention and Control Enforcements East Cambridgeshire District Council - Environmental Health Department Cottober 2014 Council - Environmental Health Department Cottober 2014 Cottober 2015 Cottober 2016 Cottober 2017 Cottober 2018 Cottober 2017 Cottober 2017 Cottober 2017 Cottober 2017 Cottober 2017 Cottober 2018 Cottober 2018 Cottober 2018 Cottober 201	South Cambridgeshire District Council - Environmental Health Department Cambridge City Council - Environmental Health And Protection Cambridge City Council - Environmental Health And Protection Cambridge City Council - Environmental Health And Protection Cathematic Council - Environmental Health Department Cathematic Council - Environmental Health Department Cathematic Council - Environmental Health Department Cambridge City Council - Environmental Health Department Cambridge City Council - Environmental Health Department Cambridge City Council - Environmental Health And Protection Cambridge City Council - Environment Agency - Anglian Region Cambridge City Council - Environment Agency - Anglian Region Cambridge City Council - Environment Agency - Anglian Region Cambridge City Council - Environment Agency - Head Office Cambridge City Council - Environment Agency - Head Office Cambridge City Council - Environment Agency - Head Office Cambridge City Council - Environment Agency - Anglian Region - Central Area Cotober 2021 Cauarterly Cauarterly Cathematic Agency - Anglian Region - Central Area Cotober 2021 Cauarterly Cathematic Agency - Anglian Region Cotober 2021 Cathematic Agency - Angli	•	October 2014	Annual Rolling Undat
Cambridge City Council - Environmental Health And Protection  Local Authority Pollution Prevention and Control Enforcements East Cambridgeshire District Council - Environmental Health Department South Cambridgeshire District Council - Environmental Health Department Cotober 2014 Cambridge City Council - Environmental Health Department Cambridge City Council - Environmental Health And Protection  Nearest Surface Water Feature Ordnance Survey November 2021 Pollution Incidents to Controlled Waters Environment Agency - Anglian Region Prosecutions Relating to Authorised Processes Environment Agency - Anglian Region Prosecutions Relating to Controlled Waters Environment Agency - Anglian Region  Prosecutions Relating to Controlled Waters Environment Agency - Anglian Region  Prosecutions Relating to Controlled Waters Environment Agency - Anglian Region  Prosecutions Relating to Controlled Waters Environment Agency - Anglian Region  Age gistered Radioactive Substances Environment Agency - Head Office  River Quality Environment Agency - Head Office  November 2001  Not Applicable  River Quality Biology Sampling Points Environment Agency - Head Office  April 2012  Annually  River Quality Chemistry Sampling Points Environment Agency - Head Office  April 2012  Annually  Substantiated Pollution Incident Register Environment Agency - Head Office  Cotober 2021  Quarterly  Water Abstractions Environment Agency - Anglian Region  October 2021  Quarterly  Water Industry Act Referals Environment Agency - Anglian Region  October 2017  Groundwater Vulnerability Map Environment Agency - Head Office  June 2018  As notified  Groundwater Vulnerability - Soluble Rock Risk	Cambridge City Council - Environmental Health And Protection  Local Authority Pollution Prevention and Control Enforcements  East Cambridgeshire District Council - Environmental Health Department  South Cambridgeshire District Council - Environmental Health Department  Cotober 2014  Variable  Variable  Variable  Variable  Cambridge City Council - Environmental Health And Protection  Nearest Surface Water Feature  Ordnance Survey  November 2021  Pollution Incidents to Controlled Waters  Environment Agency - Anglian Region  Prosecutions Relating to Authorised Processes  Environment Agency - Anglian Region  Prosecutions Relating to Controlled Waters  Environment Agency - Anglian Region  March 2013  Registered Radioactive Substances  Environment Agency - Anglian Region  River Quality  Environment Agency - Head Office  November 2001  Not Applicable  River Quality Biology Sampling Points  Environment Agency - Head Office  April 2012  Annually  River Quality Chemistry Sampling Points  Environment Agency - Head Office  April 2012  Annually  Substantiated Pollution Incident Register  Environment Agency - Anglian Region - Central Area  October 2021  Quarterly  Water Abstractions  Environment Agency - Anglian Region  October 2021  Quarterly  Water Abstractions  Environment Agency - Anglian Region  October 2021  Quarterly  Water Industry Act Referals  Environment Agency - Anglian Region  October 2017  Groundwater Vulnerability Map			
Local Authority Pollution Prevention and Control Enforcements East Cambridgeshire District Council - Environmental Health Department Cambridgeshire District Council - Environmental Health Department Cambridgeshire District Council - Environmental Health Department Cambridge City Council - Environmental Health And Protection September 2014 Variable Variable Nearest Surface Water Feature Ordnance Survey November 2021 Pollution Incidents to Controlled Waters Environment Agency - Anglian Region Prosecutions Relating to Authorised Processes Environment Agency - Anglian Region Prosecutions Relating to Controlled Waters Environment Agency - Anglian Region March 2013 Registered Radioactive Substances Environment Agency - Anglian Region As notified River Quality Environment Agency - Head Office River Quality Environment Agency - Head Office River Quality Chemistry Sampling Points Environment Agency - Head Office April 2012 Annually River Quality Chemistry Sampling Points Environment Agency - Head Office April 2012 Annually Substantiated Pollution Incident Register Environment Agency - Anglian Region October 2021 Quarterly Water Abstractions Environment Agency - Anglian Region October 2021 Quarterly Water Industry Act Referrals Environment Agency - Anglian Region As notified Groundwater Vulnerability - Soluble Rock Risk	Local Authority Pollution Prevention and Control Enforcements  East Cambridgeshire District Council - Environmental Health Department Cambridgeshire District Council - Environmental Health Department Cambridgeshire District Council - Environmental Health Department Cambridge City Council - Environmental Health And Protection  Nearest Surface Water Feature Ordnance Survey Pollution Incidents to Controlled Waters Environment Agency - Anglian Region Prosecutions Relating to Authorised Processes Environment Agency - Anglian Region  Prosecutions Relating to Controlled Waters Environment Agency - Anglian Region  March 2013  Registered Radioactive Substances Environment Agency - Anglian Region  Registered Radioactive Substances Environment Agency - Head Office River Quality Environment Agency - Head Office River Quality Biology Sampling Points Environment Agency - Head Office April 2012 Annually Substantiated Pollution Incident Register Environment Agency - Anglian Region - Central Area  October 2021 Quarterly Water Abstractions Environment Agency - Anglian Region October 2021 Quarterly Water Industry Act Referrals Environment Agency - Anglian Region October 2017 Groundwater Vulnerability Map			
East Cambridgeshire District Council - Environmental Health Department South Cambridgeshire District Council - Environmental Health Department Cotober 2014 September 2014 Variable Variable Variable Variable September 2014 Variable September 2014 Variable Variable Variable Variable September 2014 Variable Var	East Cambridgeshire District Council - Environmental Health Department South Cambridgeshire District Council - Environmental Health Department October 2014 Variable Cambridge City Council - Environmental Health And Protection September 2014 Variable Nearest Surface Water Feature Ordnance Survey November 2021 Pollution Incidents to Controlled Waters Environment Agency - Anglian Region Prosecutions Relating to Authorised Processes Environment Agency - Anglian Region March 2013 Registered Radioactive Substances Environment Agency - Anglian Region March 2013 Registered Radioactive Substances Environment Agency - Head Office River Quality Environment Agency - Head Office River Quality Biology Sampling Points Environment Agency - Head Office April 2012 Annually River Quality Chemistry Sampling Points Environment Agency - Head Office Council Agency - Head Office April 2012 Annually Substantiated Pollution Incident Register Environment Agency - Anglian Region October 2021 Quarterly Water Abstractions Environment Agency - Anglian Region October 2021 Quarterly Water Abstractions Environment Agency - Anglian Region October 2021 Guarterly Water Industry Act Referals Environment Agency - Anglian Region October 2017 Groundwater Vulnerability Map		Coptombol 2011	110t7tppilodbio
South Cambridgeshire District Council - Environmental Health Department Cambridge City Council - Environmental Health And Protection  Nearest Surface Water Feature Ordnance Survey November 2021  Pollution Incidents to Controlled Waters Environment Agency - Anglian Region  Prosecutions Relating to Authorised Processes Environment Agency - Anglian Region  March 2013  Registered Radioactive Substances Environment Agency - Anglian Region  River Quality Environment Agency - Head Office  River Quality Biology Sampling Points Environment Agency - Head Office  River Quality Chemistry Sampling Points Environment Agency - Head Office  Substantiated Pollution Incident Register Environment Agency - Head Office  October 2021  Quarterly  Water Abstractions Environment Agency - Anglian Region  October 2021  Quarterly  Water Abstractions Environment Agency - Anglian Region  October 2021  Quarterly  Water Abstractions Environment Agency - Anglian Region  October 2021  Quarterly  Water Abstractions Environment Agency - Anglian Region  October 2021  Quarterly  Water Abstractions Environment Agency - Anglian Region  October 2021  Quarterly  Water Abstractions Environment Agency - Anglian Region  October 2021  Quarterly  Water Abstractions Environment Agency - Anglian Region  October 2021  Quarterly  Water Abstractions Environment Agency - Anglian Region  October 2021  Quarterly  Water Abstractions Environment Agency - Anglian Region  October 2021  Quarterly  Water Abstractions Environment Agency - Anglian Region  October 2021  Annually  As notified  Groundwater Vulnerability Map Environment Agency - Head Office  June 2018  As notified	South Cambridgeshire District Council - Environmental Health Department Cambridge City Council - Environmental Health And Protection September 2014 September 2014 September 2014 Variable Nearest Surface Water Feature Ordnance Survey Pollution Incidents to Controlled Waters Environment Agency - Anglian Region Prosecutions Relating to Authorised Processes Environment Agency - Anglian Region July 2015 Prosecutions Relating to Controlled Waters Environment Agency - Anglian Region March 2013 Registered Radioactive Substances Environment Agency - Anglian Region June 2016 As notified River Quality Environment Agency - Head Office November 2001 Not Applicable River Quality Biology Sampling Points Environment Agency - Head Office April 2012 Annually River Quality Chemistry Sampling Points Environment Agency - Head Office April 2012 Annually River Quality Chemistry Sampling Points Environment Agency - Head Office April 2012 Annually Substantiated Pollution Incident Register Environment Agency - Anglian Region - Central Area October 2021 Quarterly Water Abstractions Environment Agency - Anglian Region October 2021 Quarterly Water Industry Act Referrals Environment Agency - Anglian Region October 2017 Groundwater Vulnerability Map	•	Octobor 2014	Variable
Cambridge City Council - Environmental Health And Protection  Nearest Surface Water Feature Ordnance Survey November 2021  Pollution Incidents to Controlled Waters Environment Agency - Anglian Region Prosecutions Relating to Authorised Processes Environment Agency - Anglian Region Prosecutions Relating to Controlled Waters Environment Agency - Anglian Region March 2013  Registered Radioactive Substances Environment Agency - Anglian Region June 2016 As notified  River Quality Environment Agency - Head Office November 2001 Not Applicable  River Quality Biology Sampling Points Environment Agency - Head Office April 2012 Annually  Substantiated Pollution Incident Register Environment Agency - Anglian Region October 2021 Quarterly  Water Abstractions Environment Agency - Anglian Region October 2021 Quarterly  Water Industry Act Referrals Environment Agency - Anglian Region June 2018 As notified  As notified  June 2018 As notified  April 2012 Annually  Annually  Annually  April 2012 Annually  Annually  April 2012 Annually  Annually  April 2012 Annually  April 2012 Annually  Annually  April 2012 Annually  April	Cambridge City Council - Environmental Health And Protection  Nearest Surface Water Feature Ordnance Survey November 2021  Pollution Incidents to Controlled Waters Environment Agency - Anglian Region Prosecutions Relating to Authorised Processes Environment Agency - Anglian Region  July 2015  Prosecutions Relating to Controlled Waters Environment Agency - Anglian Region  March 2013  Registered Radioactive Substances Environment Agency - Anglian Region  As notified River Quality Environment Agency - Head Office November 2001  Not Applicable River Quality Biology Sampling Points Environment Agency - Head Office April 2012  Annually River Quality Chemistry Sampling Points Environment Agency - Head Office  Substantiated Pollution Incident Register Environment Agency - Anglian Region - Central Area  Water Abstractions Environment Agency - Anglian Region October 2021  Quarterly Water Industry Act Referrals Environment Agency - Anglian Region October 2017  Groundwater Vulnerability Map			
Nearest Surface Water Feature Ordnance Survey November 2021  Pollution Incidents to Controlled Waters Environment Agency - Anglian Region Prosecutions Relating to Authorised Processes Environment Agency - Anglian Region July 2015  Prosecutions Relating to Controlled Waters Environment Agency - Anglian Region March 2013  Registered Radioactive Substances Environment Agency - Anglian Region June 2016 As notified River Quality Environment Agency - Head Office November 2001 Not Applicable River Quality Environment Agency - Head Office April 2012 Annually River Quality Chemistry Sampling Points Environment Agency - Head Office April 2012 Annually Substantiated Pollution Incident Register Environment Agency - Anglian Region - Central Area October 2021 Quarterly Water Abstractions Environment Agency - Anglian Region October 2021 Quarterly Water Industry Act Referrals Environment Agency - Anglian Region October 2017 Groundwater Vulnerability Map Environment Agency - Head Office June 2018 As notified Groundwater Vulnerability - Soluble Rock Risk	Nearest Surface Water Feature Ordnance Survey November 2021 Pollution Incidents to Controlled Waters Environment Agency - Anglian Region Prosecutions Relating to Authorised Processes Environment Agency - Anglian Region  Prosecutions Relating to Controlled Waters Environment Agency - Anglian Region  March 2013  Registered Radioactive Substances Environment Agency - Anglian Region  March 2016  As notified River Quality Environment Agency - Head Office River Quality Biology Sampling Points Environment Agency - Head Office River Quality Chemistry Sampling Points Environment Agency - Head Office Substantiated Pollution Incident Register Environment Agency - Anglian Region - Central Area  October 2021 Quarterly Water Abstractions Environment Agency - Anglian Region October 2021 Quarterly Water Industry Act Referrals Environment Agency - Anglian Region October 2017 Groundwater Vulnerability Map			
Ordnance Survey  Pollution Incidents to Controlled Waters Environment Agency - Anglian Region  Prosecutions Relating to Authorised Processes Environment Agency - Anglian Region  Prosecutions Relating to Controlled Waters Environment Agency - Anglian Region  Prosecutions Relating to Controlled Waters Environment Agency - Anglian Region  Registered Radioactive Substances Environment Agency - Anglian Region  River Quality Environment Agency - Head Office  November 2001  Not Applicable River Quality Biology Sampling Points Environment Agency - Head Office  April 2012  Annually  River Quality Chemistry Sampling Points Environment Agency - Head Office  April 2012  Annually  Substantiated Pollution Incident Register Environment Agency - Anglian Region - Central Area  Water Industry Act Referrals Environment Agency - Anglian Region  October 2021  Quarterly  Water Industry Act Referrals Environment Agency - Anglian Region  October 2017  Groundwater Vulnerability Map Environment Agency - Head Office  June 2018  As notified  Groundwater Vulnerability - Soluble Rock Risk	Ordnance Survey  Pollution Incidents to Controlled Waters Environment Agency - Anglian Region  Prosecutions Relating to Authorised Processes Environment Agency - Anglian Region  Prosecutions Relating to Controlled Waters Environment Agency - Anglian Region  Prosecutions Relating to Controlled Waters Environment Agency - Anglian Region  March 2013  Registered Radioactive Substances Environment Agency - Anglian Region  June 2016  As notified  River Quality Environment Agency - Head Office  November 2001  Not Applicable  River Quality Biology Sampling Points Environment Agency - Head Office  April 2012  Annually  River Quality Chemistry Sampling Points Environment Agency - Head Office  Substantiated Pollution Incident Register Environment Agency - Anglian Region - Central Area  October 2021  Quarterly  Water Abstractions Environment Agency - Anglian Region  October 2021  Quarterly  Water Industry Act Referrals Environment Agency - Anglian Region  October 2017  Groundwater Vulnerability Map		September 2014	Valiable
Pollution Incidents to Controlled Waters Environment Agency - Anglian Region  Prosecutions Relating to Authorised Processes Environment Agency - Anglian Region  July 2015  Prosecutions Relating to Controlled Waters Environment Agency - Anglian Region  March 2013  Registered Radioactive Substances Environment Agency - Anglian Region  River Quality Environment Agency - Head Office  River Quality Biology Sampling Points Environment Agency - Head Office  River Quality Chemistry Sampling Points Environment Agency - Head Office  River Quality Chemistry Sampling Points Environment Agency - Head Office  Substantiated Pollution Incident Register Environment Agency - Anglian Region - Central Area  Water Abstractions Environment Agency - Anglian Region  October 2021  Quarterly  Water Industry Act Referrals Environment Agency - Anglian Region  October 2017  Groundwater Vulnerability Map Environment Agency - Head Office  June 2018  As notified  Groundwater Vulnerability - Soluble Rock Risk	Pollution Incidents to Controlled Waters Environment Agency - Anglian Region  Prosecutions Relating to Authorised Processes Environment Agency - Anglian Region  Prosecutions Relating to Controlled Waters Environment Agency - Anglian Region  Prosecutions Relating to Controlled Waters Environment Agency - Anglian Region  Registered Radioactive Substances Environment Agency - Anglian Region  River Quality Environment Agency - Head Office  River Quality Biology Sampling Points Environment Agency - Head Office  River Quality Chemistry Sampling Points Environment Agency - Head Office  River Quality Chemistry Sampling Points Environment Agency - Head Office  April 2012  Annually  River Quality Chemistry Sampling Points Environment Agency - Head Office  April 2012  Annually  Substantiated Pollution Incident Register Environment Agency - Anglian Region - Central Area  October 2021  Quarterly  Water Abstractions Environment Agency - Anglian Region  October 2021  Quarterly  Water Industry Act Referrals Environment Agency - Anglian Region  October 2017  Groundwater Vulnerability Map		November 2021	
Environment Agency - Anglian Region Prosecutions Relating to Authorised Processes Environment Agency - Anglian Region Prosecutions Relating to Controlled Waters Environment Agency - Anglian Region Prosecutions Relating to Controlled Waters Environment Agency - Anglian Region March 2013 Registered Radioactive Substances Environment Agency - Anglian Region June 2016 As notified River Quality Environment Agency - Head Office November 2001 Not Applicable River Quality Biology Sampling Points Environment Agency - Head Office April 2012 Annually River Quality Chemistry Sampling Points Environment Agency - Head Office April 2012 Annually Substantiated Pollution Incident Register Environment Agency - Anglian Region - Central Area October 2021 Quarterly Water Abstractions Environment Agency - Anglian Region October 2021 Quarterly Water Industry Act Referrals Environment Agency - Anglian Region October 2017 Groundwater Vulnerability Map Environment Agency - Head Office June 2018 As notified Groundwater Vulnerability - Soluble Rock Risk	Environment Agency - Anglian Region  Prosecutions Relating to Authorised Processes Environment Agency - Anglian Region  July 2015  Prosecutions Relating to Controlled Waters Environment Agency - Anglian Region  March 2013  Registered Radioactive Substances Environment Agency - Anglian Region  June 2016  As notified  River Quality Environment Agency - Head Office  November 2001  Not Applicable  River Quality Biology Sampling Points Environment Agency - Head Office  April 2012  Annually  River Quality Chemistry Sampling Points Environment Agency - Head Office  April 2012  Annually  Substantiated Pollution Incident Register Environment Agency - Anglian Region - Central Area  October 2021  Quarterly  Water Abstractions Environment Agency - Anglian Region October 2021  Quarterly  Water Industry Act Referrals Environment Agency - Anglian Region October 2017  Groundwater Vulnerability Map		14040111501 2021	
Prosecutions Relating to Authorised Processes Environment Agency - Anglian Region  Prosecutions Relating to Controlled Waters Environment Agency - Anglian Region  Registered Radioactive Substances Environment Agency - Anglian Region  Registered Radioactive Substances Environment Agency - Anglian Region  River Quality Environment Agency - Head Office  River Quality Biology Sampling Points Environment Agency - Head Office  River Quality Chemistry Sampling Points Environment Agency - Head Office  River Quality Chemistry Sampling Points Environment Agency - Head Office  Substantiated Pollution Incident Register Environment Agency - Anglian Region - Central Area  October 2021  Quarterly  Water Abstractions Environment Agency - Anglian Region  October 2021  Quarterly  Water Industry Act Referrals Environment Agency - Anglian Region  October 2017  Groundwater Vulnerability Map Environment Agency - Head Office  June 2018  As notified  Groundwater Vulnerability - Soluble Rock Risk	Prosecutions Relating to Authorised Processes Environment Agency - Anglian Region  Prosecutions Relating to Controlled Waters Environment Agency - Anglian Region  Registered Radioactive Substances Environment Agency - Anglian Region  River Quality Environment Agency - Head Office River Quality Biology Sampling Points Environment Agency - Head Office River Quality Chemistry Sampling Points Environment Agency - Head Office River Quality Chemistry Sampling Points Environment Agency - Head Office River Quality Chemistry Sampling Points Environment Agency - Head Office River Quality Chemistry Sampling Points Environment Agency - Anglian Region - Central Area  October 2021  Quarterly Water Abstractions Environment Agency - Anglian Region October 2021  Quarterly Water Industry Act Referrals Environment Agency - Anglian Region October 2017  Groundwater Vulnerability Map		Contombor 1000	
Environment Agency - Anglian Region  Prosecutions Relating to Controlled Waters Environment Agency - Anglian Region  Registered Radioactive Substances Environment Agency - Anglian Region  Registered Radioactive Substances Environment Agency - Anglian Region  June 2016  As notified  As notified  River Quality Environment Agency - Head Office  River Quality Biology Sampling Points Environment Agency - Head Office  River Quality Chemistry Sampling Points Environment Agency - Head Office  River Quality Chemistry Sampling Points Environment Agency - Head Office  Substantiated Pollution Incident Register Environment Agency - Anglian Region - Central Area  October 2021  Quarterly  Water Abstractions Environment Agency - Anglian Region  October 2021  Quarterly  Water Industry Act Referrals Environment Agency - Anglian Region  October 2017  Groundwater Vulnerability Map Environment Agency - Head Office  June 2018  As notified  Groundwater Vulnerability - Soluble Rock Risk	Environment Agency - Anglian Region  Prosecutions Relating to Controlled Waters Environment Agency - Anglian Region  Registered Radioactive Substances Environment Agency - Anglian Region  River Quality Environment Agency - Head Office River Quality Biology Sampling Points Environment Agency - Head Office River Quality Chemistry Sampling Points Environment Agency - Head Office River Quality Chemistry Sampling Points Environment Agency - Head Office River Quality Chemistry Sampling Points Environment Agency - Head Office April 2012 Annually  Substantiated Pollution Incident Register Environment Agency - Anglian Region - Central Area October 2021 Quarterly  Water Abstractions Environment Agency - Anglian Region October 2021 Quarterly  Water Industry Act Referrals Environment Agency - Anglian Region October 2017  Groundwater Vulnerability Map		September 1999	
Prosecutions Relating to Controlled Waters Environment Agency - Anglian Region  Registered Radioactive Substances Environment Agency - Anglian Region  River Quality Environment Agency - Head Office  River Quality Biology Sampling Points Environment Agency - Head Office  River Quality Chemistry Sampling Points Environment Agency - Head Office  River Quality Chemistry Sampling Points Environment Agency - Head Office  April 2012  Annually  River Quality Chemistry Sampling Points Environment Agency - Head Office  April 2012  Annually  Substantiated Pollution Incident Register Environment Agency - Anglian Region - Central Area  October 2021  Quarterly  Water Abstractions Environment Agency - Anglian Region  October 2021  Quarterly  Water Industry Act Referrals Environment Agency - Anglian Region  October 2017  Groundwater Vulnerability Map Environment Agency - Head Office  Groundwater Vulnerability - Soluble Rock Risk	Prosecutions Relating to Controlled Waters Environment Agency - Anglian Region  Registered Radioactive Substances Environment Agency - Anglian Region  River Quality Environment Agency - Head Office River Quality Biology Sampling Points Environment Agency - Head Office River Quality Biology Sampling Points Environment Agency - Head Office River Quality Chemistry Sampling Points Environment Agency - Head Office April 2012 Annually River Quality Chemistry Sampling Points Environment Agency - Head Office April 2012 Annually  Muster Abstractions Environment Agency - Anglian Region - Central Area October 2021 Quarterly  Water Abstractions Environment Agency - Anglian Region October 2021 Quarterly  Water Industry Act Referrals Environment Agency - Anglian Region October 2017  Groundwater Vulnerability Map	_		
Environment Agency - Anglian Region  Registered Radioactive Substances Environment Agency - Anglian Region  River Quality Environment Agency - Head Office  River Quality Biology Sampling Points Environment Agency - Head Office  River Quality Biology Sampling Points Environment Agency - Head Office  River Quality Chemistry Sampling Points Environment Agency - Head Office  River Quality Chemistry Sampling Points Environment Agency - Head Office  April 2012  Annually  River Quality Chemistry Sampling Points Environment Agency - Head Office  April 2012  Annually  Substantiated Pollution Incident Register Environment Agency - Anglian Region - Central Area  October 2021  Quarterly  Water Abstractions Environment Agency - Anglian Region  October 2021  Quarterly  Water Industry Act Referrals Environment Agency - Anglian Region  October 2017  Groundwater Vulnerability Map Environment Agency - Head Office  June 2018  As notified  Groundwater Vulnerability - Soluble Rock Risk	Environment Agency - Anglian Region  Registered Radioactive Substances Environment Agency - Anglian Region  River Quality Environment Agency - Head Office River Quality Biology Sampling Points Environment Agency - Head Office River Quality Chemistry Sampling Points Environment Agency - Head Office River Quality Chemistry Sampling Points Environment Agency - Head Office River Quality Chemistry Sampling Points Environment Agency - Head Office River Quality Chemistry Sampling Points Environment Agency - Anglian Region - Central Area  October 2021  Quarterly  Water Abstractions Environment Agency - Anglian Region October 2021  Quarterly  Water Industry Act Referrals Environment Agency - Anglian Region October 2017  Groundwater Vulnerability Map	Environment Agency - Anglian Region	July 2015	
Registered Radioactive Substances Environment Agency - Anglian Region  River Quality Environment Agency - Head Office River Quality Biology Sampling Points Environment Agency - Head Office River Quality Biology Sampling Points Environment Agency - Head Office April 2012 Annually River Quality Chemistry Sampling Points Environment Agency - Head Office April 2012 Annually  Substantiated Pollution Incident Register Environment Agency - Anglian Region - Central Area October 2021 Quarterly  Water Abstractions Environment Agency - Anglian Region October 2021 Quarterly  Water Industry Act Referrals Environment Agency - Anglian Region October 2017  Groundwater Vulnerability Map Environment Agency - Head Office June 2018 As notified  Groundwater Vulnerability - Soluble Rock Risk	Registered Radioactive Substances Environment Agency - Anglian Region  River Quality Environment Agency - Head Office River Quality Biology Sampling Points Environment Agency - Head Office River Quality Chemistry Sampling Points Environment Agency - Head Office April 2012 Annually River Quality Chemistry Sampling Points Environment Agency - Head Office April 2012 Annually Substantiated Pollution Incident Register Environment Agency - Anglian Region - Central Area October 2021 Quarterly Water Abstractions Environment Agency - Anglian Region October 2021 Quarterly Water Industry Act Referrals Environment Agency - Anglian Region October 2017 Groundwater Vulnerability Map	_		
Environment Agency - Anglian Region  River Quality Environment Agency - Head Office  River Quality Biology Sampling Points Environment Agency - Head Office  River Quality Biology Sampling Points Environment Agency - Head Office  River Quality Chemistry Sampling Points Environment Agency - Head Office  April 2012  Annually  River Quality Chemistry Sampling Points Environment Agency - Head Office  April 2012  Annually  Substantiated Pollution Incident Register Environment Agency - Anglian Region - Central Area  October 2021  Quarterly  Water Abstractions Environment Agency - Anglian Region  October 2021  Quarterly  Water Industry Act Referrals Environment Agency - Anglian Region  October 2017  Groundwater Vulnerability Map Environment Agency - Head Office  Groundwater Vulnerability - Soluble Rock Risk	Environment Agency - Anglian Region  River Quality Environment Agency - Head Office  River Quality Biology Sampling Points Environment Agency - Head Office  River Quality Chemistry Sampling Points Environment Agency - Head Office  River Quality Chemistry Sampling Points Environment Agency - Head Office  River Quality Chemistry Sampling Points Environment Agency - Head Office  River Quality Chemistry Sampling Points Environment Agency - Head Office  River Quality Chemistry Sampling Points Environment Agency - Anglian Register Environment Agency - Anglian Region - Central Area  October 2021  Quarterly  Water Abstractions Environment Agency - Anglian Region  October 2021  Quarterly  Water Industry Act Referrals Environment Agency - Anglian Region  October 2017  Groundwater Vulnerability Map	Environment Agency - Anglian Region	March 2013	
River Quality Environment Agency - Head Office River Quality Biology Sampling Points Environment Agency - Head Office April 2012 Annually River Quality Chemistry Sampling Points Environment Agency - Head Office April 2012 Annually Substantiated Pollution Incident Register Environment Agency - Anglian Region - Central Area October 2021 Quarterly Water Abstractions Environment Agency - Anglian Region October 2021 Quarterly Water Industry Act Referrals Environment Agency - Anglian Region October 2017 Groundwater Vulnerability Map Environment Agency - Head Office Groundwater Vulnerability - Soluble Rock Risk	River Quality Environment Agency - Head Office November 2001 Not Applicable River Quality Biology Sampling Points Environment Agency - Head Office April 2012 Annually River Quality Chemistry Sampling Points Environment Agency - Head Office April 2012 Annually Substantiated Pollution Incident Register Environment Agency - Anglian Region - Central Area October 2021 Quarterly Water Abstractions Environment Agency - Anglian Region October 2021 Quarterly Water Industry Act Referrals Environment Agency - Anglian Region October 2017 Groundwater Vulnerability Map	Registered Radioactive Substances		
Environment Agency - Head Office November 2001 Not Applicable  River Quality Biology Sampling Points Environment Agency - Head Office April 2012 Annually  River Quality Chemistry Sampling Points Environment Agency - Head Office April 2012 Annually  Substantiated Pollution Incident Register Environment Agency - Anglian Region - Central Area October 2021 Quarterly  Water Abstractions Environment Agency - Anglian Region October 2021 Quarterly  Water Industry Act Referrals Environment Agency - Anglian Region October 2017  Groundwater Vulnerability Map Environment Agency - Head Office June 2018 As notified  Groundwater Vulnerability - Soluble Rock Risk	Environment Agency - Head Office November 2001 Not Applicable  River Quality Biology Sampling Points Environment Agency - Head Office April 2012 Annually  River Quality Chemistry Sampling Points Environment Agency - Head Office April 2012 Annually  Substantiated Pollution Incident Register Environment Agency - Anglian Region - Central Area October 2021 Quarterly  Water Abstractions Environment Agency - Anglian Region October 2021 Quarterly  Water Industry Act Referrals Environment Agency - Anglian Region October 2017  Groundwater Vulnerability Map	Environment Agency - Anglian Region	June 2016	As notified
River Quality Biology Sampling Points Environment Agency - Head Office April 2012 Annually  River Quality Chemistry Sampling Points Environment Agency - Head Office April 2012 Annually  Substantiated Pollution Incident Register Environment Agency - Anglian Region - Central Area October 2021 Quarterly  Water Abstractions Environment Agency - Anglian Region October 2021 Quarterly  Water Industry Act Referrals Environment Agency - Anglian Region October 2017  Groundwater Vulnerability Map Environment Agency - Head Office June 2018 As notified  Groundwater Vulnerability - Soluble Rock Risk	River Quality Biology Sampling Points  Environment Agency - Head Office April 2012 Annually  River Quality Chemistry Sampling Points  Environment Agency - Head Office April 2012 Annually  Substantiated Pollution Incident Register  Environment Agency - Anglian Region - Central Area October 2021 Quarterly  Water Abstractions  Environment Agency - Anglian Region October 2021 Quarterly  Water Industry Act Referrals  Environment Agency - Anglian Region October 2017  Groundwater Vulnerability Map	River Quality		
Environment Agency - Head Office April 2012 Annually  River Quality Chemistry Sampling Points Environment Agency - Head Office April 2012 Annually  Substantiated Pollution Incident Register Environment Agency - Anglian Region - Central Area October 2021 Quarterly  Water Abstractions Environment Agency - Anglian Region October 2021 Quarterly  Water Industry Act Referrals Environment Agency - Anglian Region October 2017  Groundwater Vulnerability Map Environment Agency - Head Office June 2018 As notified  Groundwater Vulnerability - Soluble Rock Risk	Environment Agency - Head Office April 2012 Annually  River Quality Chemistry Sampling Points  Environment Agency - Head Office April 2012 Annually  Substantiated Pollution Incident Register  Environment Agency - Anglian Region - Central Area October 2021 Quarterly  Water Abstractions  Environment Agency - Anglian Region  October 2021 Quarterly  Water Industry Act Referrals  Environment Agency - Anglian Region  October 2017  Groundwater Vulnerability Map	Environment Agency - Head Office	November 2001	Not Applicable
River Quality Chemistry Sampling Points Environment Agency - Head Office April 2012 Annually  Substantiated Pollution Incident Register Environment Agency - Anglian Region - Central Area October 2021 Quarterly  Water Abstractions Environment Agency - Anglian Region October 2021 Quarterly  Water Industry Act Referrals Environment Agency - Anglian Region October 2017  Groundwater Vulnerability Map Environment Agency - Head Office June 2018 As notified  Groundwater Vulnerability - Soluble Rock Risk	River Quality Chemistry Sampling Points  Environment Agency - Head Office  Substantiated Pollution Incident Register  Environment Agency - Anglian Region - Central Area  October 2021  Quarterly  Water Abstractions  Environment Agency - Anglian Region  October 2021  Quarterly  Water Industry Act Referrals  Environment Agency - Anglian Region  October 2017  Groundwater Vulnerability Map	River Quality Biology Sampling Points		
Environment Agency - Head Office April 2012 Annually  Substantiated Pollution Incident Register  Environment Agency - Anglian Region - Central Area October 2021 Quarterly  Water Abstractions  Environment Agency - Anglian Region October 2021 Quarterly  Water Industry Act Referrals  Environment Agency - Anglian Region October 2017  Groundwater Vulnerability Map  Environment Agency - Head Office June 2018 As notified  Groundwater Vulnerability - Soluble Rock Risk	Environment Agency - Head Office April 2012 Annually  Substantiated Pollution Incident Register  Environment Agency - Anglian Region - Central Area October 2021 Quarterly  Water Abstractions  Environment Agency - Anglian Region October 2021 Quarterly  Water Industry Act Referrals  Environment Agency - Anglian Region October 2017  Groundwater Vulnerability Map	Environment Agency - Head Office	April 2012	Annually
Environment Agency - Head Office April 2012 Annually  Substantiated Pollution Incident Register  Environment Agency - Anglian Region - Central Area October 2021 Quarterly  Water Abstractions  Environment Agency - Anglian Region October 2021 Quarterly  Water Industry Act Referrals  Environment Agency - Anglian Region October 2017  Groundwater Vulnerability Map  Environment Agency - Head Office June 2018 As notified  Groundwater Vulnerability - Soluble Rock Risk	Environment Agency - Head Office April 2012 Annually  Substantiated Pollution Incident Register  Environment Agency - Anglian Region - Central Area October 2021 Quarterly  Water Abstractions  Environment Agency - Anglian Region October 2021 Quarterly  Water Industry Act Referrals  Environment Agency - Anglian Region October 2017  Groundwater Vulnerability Map	River Quality Chemistry Sampling Points		
Substantiated Pollution Incident Register Environment Agency - Anglian Region - Central Area  Water Abstractions Environment Agency - Anglian Region  October 2021  Quarterly  Water Industry Act Referrals Environment Agency - Anglian Region  October 2017  Groundwater Vulnerability Map Environment Agency - Head Office  Groundwater Vulnerability - Soluble Rock Risk	Substantiated Pollution Incident Register  Environment Agency - Anglian Region - Central Area  October 2021  Quarterly  Water Abstractions  Environment Agency - Anglian Region  October 2021  Quarterly  Water Industry Act Referrals  Environment Agency - Anglian Region  October 2017  Groundwater Vulnerability Map		April 2012	Annually
Environment Agency - Anglian Region - Central Area  Water Abstractions Environment Agency - Anglian Region October 2021 Quarterly  Water Industry Act Referrals Environment Agency - Anglian Region October 2017  Groundwater Vulnerability Map Environment Agency - Head Office Groundwater Vulnerability - Soluble Rock Risk	Environment Agency - Anglian Region - Central Area  Water Abstractions  Environment Agency - Anglian Region  October 2021  Quarterly  Water Industry Act Referrals  Environment Agency - Anglian Region  October 2017  Groundwater Vulnerability Map	Substantiated Pollution Incident Register	·	
Water Abstractions Environment Agency - Anglian Region  Water Industry Act Referrals Environment Agency - Anglian Region  October 2021  Quarterly  October 2021  October 2017  Groundwater Vulnerability Map Environment Agency - Head Office  June 2018  As notified  Groundwater Vulnerability - Soluble Rock Risk	Water Abstractions Environment Agency - Anglian Region  Water Industry Act Referrals Environment Agency - Anglian Region  October 2021  Quarterly  October 2017  Groundwater Vulnerability Map	•	October 2021	Quarterly
Environment Agency - Anglian Region  Water Industry Act Referrals  Environment Agency - Anglian Region  October 2021  Quarterly  October 2021  October 2017  Groundwater Vulnerability Map  Environment Agency - Head Office  June 2018  As notified  Groundwater Vulnerability - Soluble Rock Risk	Environment Agency - Anglian Region  Water Industry Act Referrals  Environment Agency - Anglian Region  October 2021  Quarterly  October 2021  October 2017  Groundwater Vulnerability Map			,
Water Industry Act Referrals Environment Agency - Anglian Region  Groundwater Vulnerability Map Environment Agency - Head Office  Groundwater Vulnerability - Soluble Rock Risk  October 2017  June 2018  As notified	Water Industry Act Referrals Environment Agency - Anglian Region  Groundwater Vulnerability Map		October 2021	Quarterly
Environment Agency - Anglian Region  Groundwater Vulnerability Map  Environment Agency - Head Office  Groundwater Vulnerability - Soluble Rock Risk  October 2017  June 2018  As notified	Environment Agency - Anglian Region October 2017  Groundwater Vulnerability Map		O01000G1 2021	Quarterly
Groundwater Vulnerability Map Environment Agency - Head Office June 2018 As notified Groundwater Vulnerability - Soluble Rock Risk	Groundwater Vulnerability Map	•	O-4-b 0047	
Environment Agency - Head Office June 2018 As notified  Groundwater Vulnerability - Soluble Rock Risk			October 2017	
Groundwater Vulnerability - Soluble Rock Risk	Environment Agency - Head Office June 2018 As notified	, ·		
		Environment Agency - Head Office	June 2018	As notified
	Groundwater Vulnerability - Soluble Rock Risk	Groundwater Vulnerability - Soluble Rock Risk		

Order Number: 290270295\_1\_1 Date: 26-Jan-2022 rpr\_ec\_datasheet v53.0 A Landmark Information Group Service Page 27 of 32



Agency & Hydrological	Version	Update Cycle
Bedrock Aquifer Designations		
Environment Agency - Head Office	January 2018	Annually
Superficial Aquifer Designations		
Environment Agency - Head Office	January 2018	Annually
Source Protection Zones		
Environment Agency - Head Office	May 2021	Bi-Annually
Extreme Flooding from Rivers or Sea without Defences		
Environment Agency - Head Office	November 2021	Quarterly
Flooding from Rivers or Sea without Defences		
Environment Agency - Head Office	November 2021	Quarterly
Areas Benefiting from Flood Defences		
Environment Agency - Head Office	September 2021	Quarterly
Flood Water Storage Areas		
Environment Agency - Head Office	September 2021	Quarterly
Flood Defences		
Environment Agency - Head Office	September 2021	Quarterly
OS Water Network Lines		-
Ordnance Survey	October 2021	Quarterly
BGS Groundwater Flooding Susceptibility		
British Geological Survey - National Geoscience Information Service	May 2013	Annually
Trailoria Coccognia Carroy (Validria) Coccosionico micrimation Corrido	may 2010	7 unidany
Waste	Version	Update Cycle
BGS Recorded Landfill Sites		
British Geological Survey - National Geoscience Information Service	November 2002	Not Applicable
Historical Landfill Sites		
Environment Agency - Head Office	May 2021	Quarterly
Integrated Pollution Control Registered Waste Sites		
Environment Agency - Anglian Region	January 2009	Not Applicable
Licensed Waste Management Facilities (Landfill Boundaries)		
Environment Agency - Anglian Region - Central Area	October 2021	Quarterly
Licensed Waste Management Facilities (Locations)		
Environment Agency - Anglian Region - Central Area	October 2021	Quarterly
Local Authority Landfill Coverage		
	February 2003	Not Applicable
Cambridge City Council	February 2003 February 2003	Not Applicable Not Applicable
Cambridge City Council Cambridgeshire County Council	-	1
Cambridge City Council Cambridgeshire County Council East Cambridgeshire District Council - Environmental Health Department	February 2003	Not Applicable
Cambridge City Council Cambridgeshire County Council East Cambridgeshire District Council - Environmental Health Department South Cambridgeshire District Council	February 2003 February 2003	Not Applicable Not Applicable
Cambridge City Council Cambridgeshire County Council East Cambridgeshire District Council - Environmental Health Department South Cambridgeshire District Council Local Authority Recorded Landfill Sites	February 2003 February 2003	Not Applicable Not Applicable
Cambridge City Council Cambridgeshire County Council East Cambridgeshire District Council - Environmental Health Department South Cambridgeshire District Council  Local Authority Recorded Landfill Sites Cambridge City Council	February 2003 February 2003 February 2003	Not Applicable Not Applicable
Local Authority Landfill Coverage Cambridge City Council Cambridgeshire County Council East Cambridgeshire District Council - Environmental Health Department South Cambridgeshire District Council  Local Authority Recorded Landfill Sites Cambridge City Council Cambridgeshire County Council East Cambridgeshire District Council - Environmental Health Department	February 2003 February 2003 February 2003 October 2018	Not Applicable Not Applicable
Cambridge City Council Cambridgeshire County Council East Cambridgeshire District Council - Environmental Health Department South Cambridgeshire District Council  Local Authority Recorded Landfill Sites Cambridge City Council Cambridgeshire County Council East Cambridgeshire District Council - Environmental Health Department	February 2003 February 2003 February 2003 October 2018 October 2018	Not Applicable Not Applicable
Cambridge City Council Cambridgeshire County Council East Cambridgeshire District Council - Environmental Health Department South Cambridgeshire District Council  Local Authority Recorded Landfill Sites Cambridge City Council Cambridgeshire County Council East Cambridgeshire District Council - Environmental Health Department South Cambridgeshire District Council  Registered Landfill Sites	February 2003 February 2003 February 2003  October 2018 October 2018 October 2018	Not Applicable Not Applicable
Cambridge City Council Cambridgeshire County Council East Cambridgeshire District Council - Environmental Health Department South Cambridgeshire District Council  Local Authority Recorded Landfill Sites Cambridge City Council Cambridgeshire County Council East Cambridgeshire District Council - Environmental Health Department South Cambridgeshire District Council  Registered Landfill Sites	February 2003 February 2003 February 2003  October 2018 October 2018 October 2018	Not Applicable Not Applicable
Cambridge City Council Cambridgeshire County Council East Cambridgeshire District Council - Environmental Health Department South Cambridgeshire District Council  Local Authority Recorded Landfill Sites Cambridge City Council Cambridgeshire County Council East Cambridgeshire District Council - Environmental Health Department South Cambridgeshire District Council Registered Landfill Sites Environment Agency - Anglian Region - Central Area	February 2003 February 2003 February 2003  October 2018 October 2018 October 2018 October 2018	Not Applicable Not Applicable Not Applicable
Cambridge City Council Cambridgeshire County Council East Cambridgeshire District Council - Environmental Health Department South Cambridgeshire District Council  Local Authority Recorded Landfill Sites Cambridge City Council Cambridgeshire County Council	February 2003 February 2003 February 2003  October 2018 October 2018 October 2018 October 2018	Not Applicable Not Applicable Not Applicable
Cambridge City Council Cambridgeshire County Council East Cambridgeshire District Council - Environmental Health Department South Cambridgeshire District Council  Local Authority Recorded Landfill Sites Cambridge City Council Cambridgeshire County Council East Cambridgeshire District Council - Environmental Health Department South Cambridgeshire District Council Registered Landfill Sites Environment Agency - Anglian Region - Central Area Registered Waste Transfer Sites	February 2003 February 2003 February 2003  October 2018 October 2018 October 2018 October 2018 March 2006	Not Applicable Not Applicable Not Applicable

Order Number: 290270295\_1\_1 Date: 26-Jan-2022 rpr\_ec\_datasheet v53.0 A Landmark Information Group Service Page 28 of 32



Bi-Annually  Annually  Variable  Variable  Variable  Variable  Variable
Annually  Variable  Variable  Variable
Variable Variable Variable
Variable Variable Variable
Variable Variable
Variable Variable
Variable Variable
Variable Variable
Variable
Variable
Variable
Variable
Variable
Variable
odate Cycle
-
Not Applicable
Not Applicable
B: A
Bi-Annually
As notified
ual Rolling Updat
Not Applicable
Not Applicable
Bi-Annually
Bi-Annually
2.7
Bi-Annually
Di-Ailitually
Ri Appuallu
Bi-Annually
Bi-Annually
Bi-Annually
Annually
Annually

Order Number: 290270295\_1\_1 Date: 26-Jan-2022 rpr\_ec\_datasheet v53.0 A Landmark Information Group Service Page 29 of 32



Industrial Land Use	Version	Update Cycle
Contemporary Trade Directory Entries		
Thomson Directories	October 2021	Quarterly
Fuel Station Entries		
Catalist Ltd - Experian	November 2021	Quarterly
Gas Pipelines		
National Grid	October 2021	Bi-Annually
Underground Electrical Cables		
National Grid	May 2021	Bi-Annually
Sensitive Land Use	Version	Update Cycle
Ancient Woodland		
Natural England	February 2021	Bi-Annually
Areas of Adopted Green Belt		
Cambridge City Council	October 2020	Quarterly
East Cambridgeshire District Council - Planning Department	October 2020	Quarterly
South Cambridgeshire District Council	October 2020	Quarterly
Areas of Unadopted Green Belt		
Cambridge City Council	October 2020	Quarterly
East Cambridgeshire District Council - Planning Department	October 2020	Quarterly
South Cambridgeshire District Council	October 2020	Quarterly
Areas of Outstanding Natural Beauty		
Natural England	January 2021	Bi-Annually
Environmentally Sensitive Areas		
Natural England	January 2017	
Forest Parks		
Forestry Commission	April 1997	Not Applicable
Local Nature Reserves		
Natural England	February 2021	Bi-Annually
Marine Nature Reserves		
Natural England	July 2019	Bi-Annually
National Nature Reserves		
Natural England	January 2021	Bi-Annually
National Parks		
Natural England	February 2018	Bi-Annually
Nitrate Sensitive Areas	,	,
Natural England	April 2016	Not Applicable
Nitrate Vulnerable Zones		
Department for Environment, Food and Rural Affairs (DEFRA - formerly FRCA)	April 2016	
Environment Agency - Head Office	June 2017	Bi-Annually
Ramsar Sites		
Natural England	August 2020	Bi-Annually
	August 2020	Di Ailidally
Sites of Special Scientific Interest Natural England	February 2021	Bi-Annually
-	r colludiy 2021	Di-Allilually
Special Areas of Conservation	I10000	D: A
Natural England	July 2020	Bi-Annually
Special Protection Areas		
Natural England	February 2021	Bi-Annually

Order Number: 290270295\_1\_1 Date: 26-Jan-2022 rpr\_ec\_datasheet v53.0 A Landmark Information Group Service Page 30 of 32





A selection of organisations who provide data within this report

Data Supplier	Data Supplier Logo
Ordnance Survey	Map data
Environment Agency	Environment Agency
Scottish Environment Protection Agency	SEPA Scottish Environment Protection Agency
The Coal Authority	The Coal Authority
British Geological Survey	British Geological Survey NATURAL ENVIRONMENT RESEARCH COUNCIL
Centre for Ecology and Hydrology	Centre for Ecology & Hydrology  NATURAL ENVIRONMENT RESEARCH COUNCIL
Natural Resources Wales	Cyfoeth Naturiol Cymru Natural Resources Wales
Scottish Natural Heritage	SCOTTISH NATURAL HERITAGE
Natural England	NATURAL ENGLAND
Public Health England	Public Health England
Ove Arup	ARUP
Stantec UK Ltd	Stantec



## **Useful Contacts**

Contact	Name and Address	Contact Details
1	British Geological Survey - Enquiry Service  British Geological Survey, Environmental Science Centre, Keyworth, Nottingham, Nottinghamshire, NG12 5GG	Telephone: 0115 936 3143 Fax: 0115 936 3276 Email: enquiries@bgs.ac.uk Website: www.bgs.ac.uk
2	Environment Agency - National Customer Contact Centre (NCCC) PO Box 544, Templeborough, Rotherham, S60 1BY	Telephone: 03708 506 506 Email: enquiries@environment-agency.gov.uk
3	Environment Agency - Head Office  Rio House, Waterside Drive, Aztec West, Almondsbury, Bristol, Avon, BS32 4UD	Telephone: 01454 624400 Fax: 01454 624409
4	Ordnance Survey Adanac Drive, Southampton, Hampshire, SO16 0AS	Telephone: 03456 05 05 05 Email: customerservices@ordnancesurvey.co.uk Website: www.ordnancesurvey.gov.uk
5	South Cambridgeshire District Council  South Cambridgeshire Hall, Cambourne Business Park, Cambourne, Cambridgeshire, CB23 6EA	Telephone: 08450 450 500 Website: www.scambs.gov.uk
6	Cambridge City Council The Guildhall, Cambridge, Cambridgeshire, CB2 3QJ	Telephone: 01223 457000 Fax: 01223 463214 Website: www.cambridge.gov.uk
7	Cambridgeshire County Council Shire Hall, Castle Hill, Cambridge, Cambridgeshire, CB3 OAP	Telephone: 01223 717111 Fax: 01223 717201 Website: www.camcnty.gov.uk
8	Stantec UK Ltd Caversham Bridge House, Waterman Place, Reading, RG1 8DN	Telephone: 0118 950 0761 Email: pba.reading@stantec.com Website: www.stantec.com
9	Cambridge City Council The Guildhall, Cambridge, Cambridgeshire, CB2 3QJ	Telephone: 01223 457000 Fax: 01223 463214 Website: www.cambridge.gov.uk
10	Natural England County Hall, Spetchley Road, Worcester, WR5 2NP	Telephone: 0300 060 3900 Email: enquiries@naturalengland.org.uk Website: www.naturalengland.org.uk
-	Public Health England - Radon Survey, Centre for Radiation, Chemical and Environmental Hazards Chilton, Didcot, Oxfordshire, OX11 0RQ	Telephone: 01235 822622 Fax: 01235 833891 Email: radon@phe.gov.uk Website: www.ukradon.org
-	Landmark Information Group Limited Imperium, Imperial Way, Reading, Berkshire, RG2 0TD	Telephone: 0844 844 9952 Fax: 0844 844 9951 Email: customerservices@landmarkinfo.co.uk Website: www.landmarkinfo.co.uk

 $Please\ note\ that\ the\ Environment\ Agency\ /\ Natural\ Resources\ Wales\ /\ SEPA\ have\ a\ charging\ policy\ in\ place\ for\ enquiries.$ 

# **Historical Mapping Legends**

### **Ordnance Survey County Series 1:10,560** Gravel Pit Other Orchard Mixed Wood Deciduous Brushwood Furze Rough Pasture Arrow denotes Trigonometrical flow of water Station Bench Mark Site of Antiquities Pump, Guide Post, Well, Spring, Signal Post **Boundary Post** ·285 Surface Level Sketched Instrumental Contour Contour Fenced Main Roads Minor Roads Un-Fenced Raised Road Sunken Road Railway over Road over Railway Ri∨er Railway over Level Crossing Road over Road over Road over County Boundary (Geographical) County & Civil Parish Boundary Administrative County & Civil Parish Boundary County Borough Boundary (England) Co. Boro. Bdy. County Burgh Boundary (Scotland) Rural District Boundary RD. Bdy.

····· Civil Parish Boundary

### Ordnance Survey Plan 1:10,000

E	Chalk Pit, Clary	ay Pit	Gravel Pit
	Sand Pit		Disused Pit or Quarry
	Refuse or Slag Heap		Lake, Loch or Pond
	Dunes	000	Boulders
<b>* *</b> ;	Coniferous Trees	$A \wedge A$	Non-Coniferous Trees
ቀ ቀ	P Orchard Ω	∩_ Scrub	∖Yn/ Coppice
។ ជា	Bracken	Heath	, , , , , , Rough Grassland
<u> </u>	- Marsh 🕠	V//, Reeds	그 <u>노</u> Saltings
		Direction of Flow	of Water
	Building	1/	Shingle
		**************************************	
<b>223</b>	Glasshouse		Sand
2555	Glassilouse	D. J	
		Pylon	Electricity
<del>toma</del>	Classia a Managan		Transmission
	Sloping Masonr	y Pole	Line
		• -	
Cutting		bankment	
	***************	***************************************	
	11 //	\\	Waltiple Track
Road '	''□''' Road	Level Fo	Standard Gauge Single Track
Under	Over	Crossing Brid	lge
			Siding, Tramway or Mineral Line
	<del></del>	<del></del>	+ Narrow Gauge
	Geograph	ical County	
	Administr	ative County, Coun of City	ty Borough
		Borough, Urban or District Council	Rural District,
		Burgh or County C when not coincident w	
	Civil Paris		ce of boundaries occurs
BP, BS	Boundary Post or S	tone Pol Sta	Police Station
Ch	Church	PO	Post Office
СН	Club House	PC	Public Convenience
F E Sta	Fire Engine Station	PH	Public House
FB En	Foot Bridge	SB	Signal Box
Fn GP	Fountain Guide Post	Spr TCB	Spring Telephone Call Box
MP	Mile Post	TCP	Telephone Call Post
		· <del>- ·</del>	

### 1:10,000 Raster Mapping

	Gravel Pit		Refuse tip or slag heap
	Rock	3 3	Rock (scattered)
	Boulders	0 0	Boulders (scattered)
	Shingle	Mud	Mud
Sand	Sand		Sand Pit
*********	Slopes		Top of cliff
	General detail		Underground detail
	- Overhead detail		Narrow gauge railway
	Multi-track railway		Single track railway
	County boundary (England only)	• • • • • •	Civil, parish or community boundary
	District, Unitary, Metropolitan, London Borough boundary		Constituency boundary
۵ <sup>۵</sup>	Area of wooded vegetation	م م م	Non-coniferous trees
۵ ۵	Non-coniferous trees (scattered)	**	Coniferous trees
* *	Coniferous trees (scattered)	Ö	Positioned tree
4 4 4 4	Orchard	* *	Coppice or Osiers
alle.	Rough Grassland	www.	Heath
0n_	Scrub	7 <u>√</u> /۲	Marsh, Salt Marsh or Reeds
5	Water feature	<b>←</b>	Flow arrows
MHW(S)	Mean high water (springs)	MLW(S)	Mean low water (springs)
	Telephone line (where shown)	<b></b>	Electricity transmission lin (with poles)
← BM 123.45 m	Bench mark (where shown)	Δ	Triangulation station
	Point feature (e.g. Guide Post or Mile Stone)	$\boxtimes$	Pylon, flare stad or lighting tower
•‡•	Site of (antiquity)		Glasshouse
	General Building		Important Building

Building

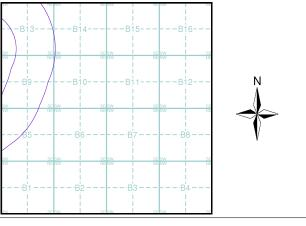
# **Envirocheck**®

LANDMARK INFORMATION GROUP®

### **Historical Mapping & Photography included:**

Mapping Type	Scale	Date	Pg
Cambridgeshire & Isle Of Ely	1:10,560	1886 - 1888	2
Cambridgeshire & Isle Of Ely	1:10,560	1904	3
Cambridgeshire & Isle Of Ely	1:10,560	1927	4
Cambridgeshire & Isle Of Ely	1:10,560	1938	5
Cambridgeshire & Isle Of Ely	1:10,560	1952	6
Ordnance Survey Plan	1:10,000	1958 - 1959	7
Ordnance Survey Plan	1:10,000	1960 - 1966	8
Ordnance Survey Plan	1:10,000	1970 - 1975	9
Ordnance Survey Plan	1:10,000	1974	10
Ordnance Survey Plan	1:10,000	1981 - 1985	11
Ordnance Survey Plan	1:10,000	1992	12
10K Raster Mapping	1:10,000	2000	13
Street View	Variable		14

### **Historical Map - Slice B**



### **Order Details**

Order Number: 290270295\_1\_1
Customer Ref: 05425/D
National Grid Reference: 548280, 260880
Slice: B
Site Area (Ha): 0.58

Site Area (Ha): 9.58 Search Buffer (m): 1000

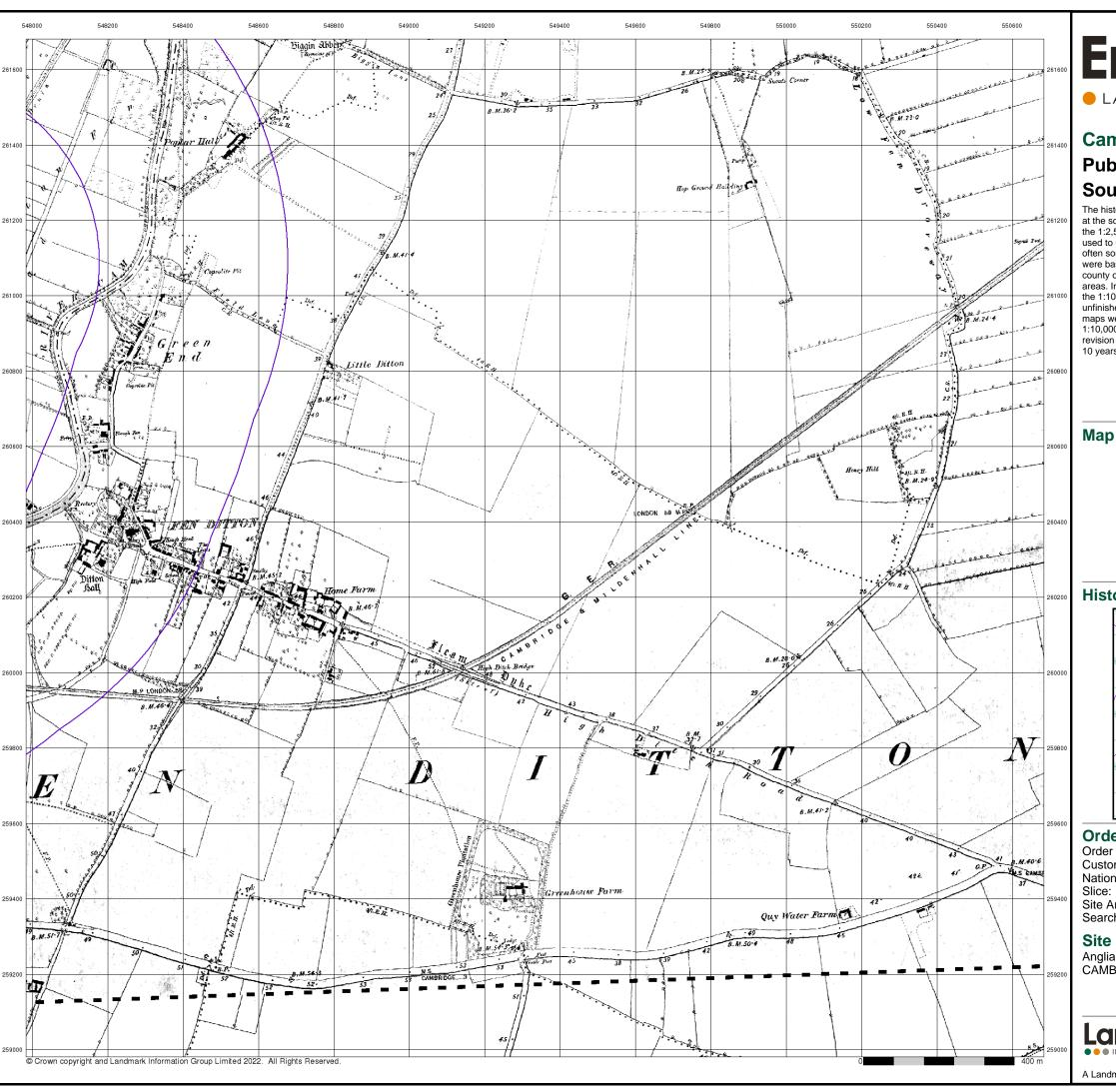
Site Details

Anglian Water Authority, Milton House, Cowley Road, CAMBRIDGE, CB4 0AP



el: 0844 844 9952 tx: 0844 844 9951 eb: www.envirocheck.co.uk

A Landmark Information Group Service v50.0 26-Jan-2022 Page 1 of 14



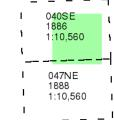
LANDMARK INFORMATION GROUP®

# **Cambridgeshire & Isle Of Ely**

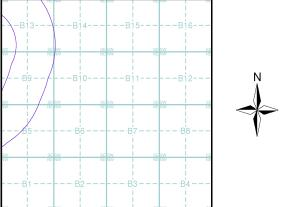
## **Published 1886 - 1888** Source map scale - 1:10,560

The historical maps shown were reproduced from maps predominantly held at the scale adopted for England, Wales and Scotland in the 1840's. In 1854 the 1:2,500 scale was adopted for mapping urban areas; these maps were used to update the 1:10,560 maps. The published date given therefore is often some years later than the surveyed date. Before 1938, all OS maps were based on the Cassini Projection, with independent surveys of a single county or group of counties, giving rise to significant inaccuracies in outlying areas. In the late 1940's, a Provisional Edition was produced, which updated the 1:10,560 mapping from a number of sources. The maps appear unfinished - with all military camps and other strategic sites removed. These maps were initially overprinted with the National Grid. In 1970, the first 1:10,000 maps were produced using the Transverse Mercator Projection. The revision process continued until recently, with new editions appearing every 10 years or so for urban areas.

### Map Name(s) and Date(s)



### **Historical Map - Slice B**



### **Order Details**

Order Number: 290270295\_1\_1 Customer Ref: 05425/D National Grid Reference: 548280, 260880

Site Area (Ha): Search Buffer (m): 9.58 1000

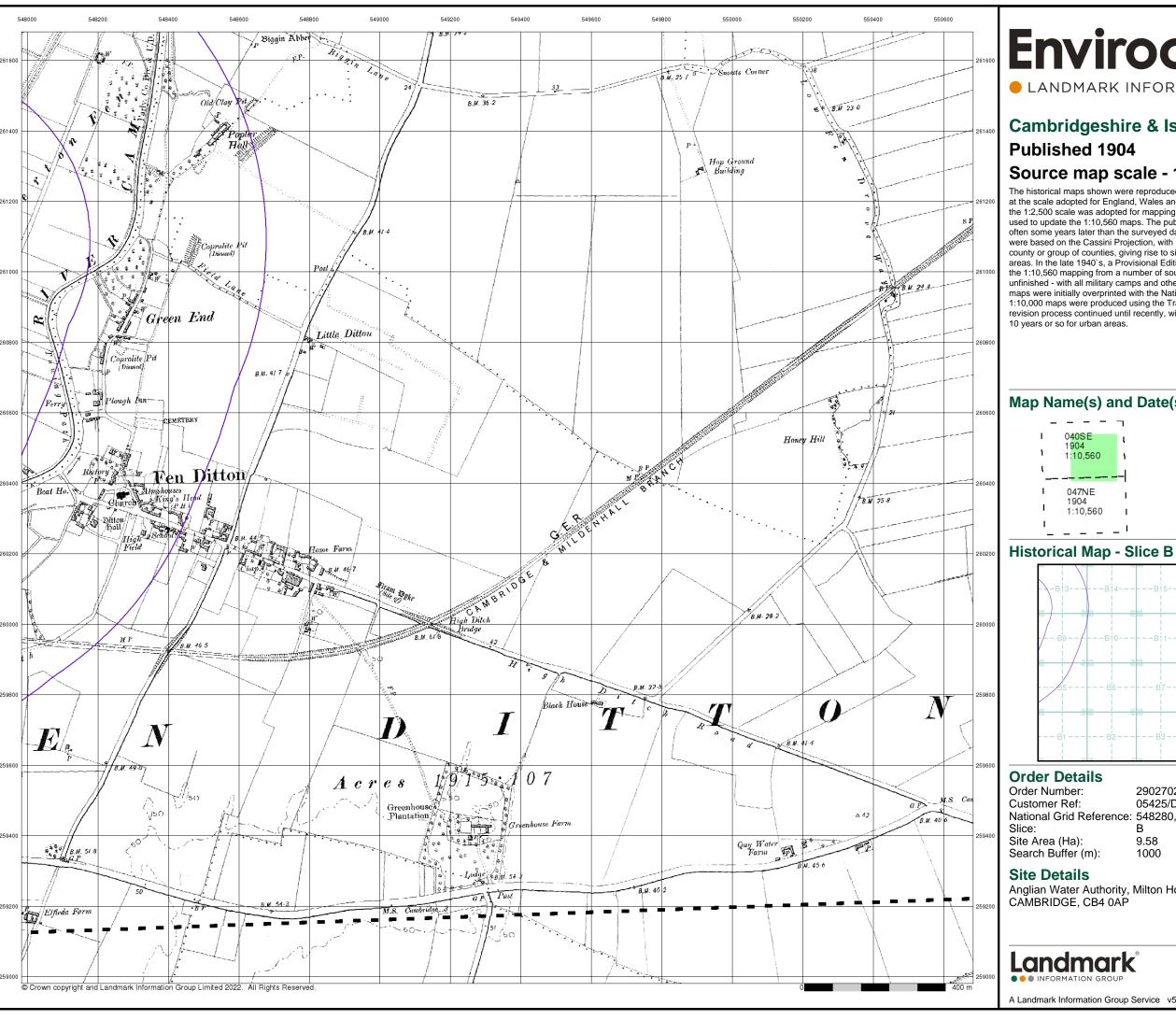
### **Site Details**

Anglian Water Authority, Milton House, Cowley Road, CAMBRIDGE, CB4 0AP



0844 844 9951 www.envirocheck.co.uk

A Landmark Information Group Service v50.0 26-Jan-2022 Page 2 of 14



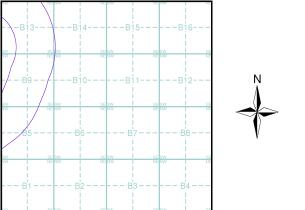
LANDMARK INFORMATION GROUP

# **Cambridgeshire & Isle Of Ely**

### Source map scale - 1:10,560

The historical maps shown were reproduced from maps predominantly held at the scale adopted for England, Wales and Scotland in the 1840's. In 1854 the 1:2,500 scale was adopted for mapping urban areas; these maps were used to update the 1:10,560 maps. The published date given therefore is often some years later than the surveyed date. Before 1938, all OS maps were based on the Cassini Projection, with independent surveys of a single county or group of counties, giving rise to significant inaccuracies in outlying areas. In the late 1940's, a Provisional Edition was produced, which updated the 1:10,560 mapping from a number of sources. The maps appear unfinished - with all military camps and other strategic sites removed. These maps were initially overprinted with the National Grid. In 1970, the first 1:10,000 maps were produced using the Transverse Mercator Projection. The revision process continued until recently, with new editions appearing every

### Map Name(s) and Date(s)



290270295\_1\_1 05425/D National Grid Reference: 548280, 260880


9.58 1000

Anglian Water Authority, Milton House, Cowley Road,

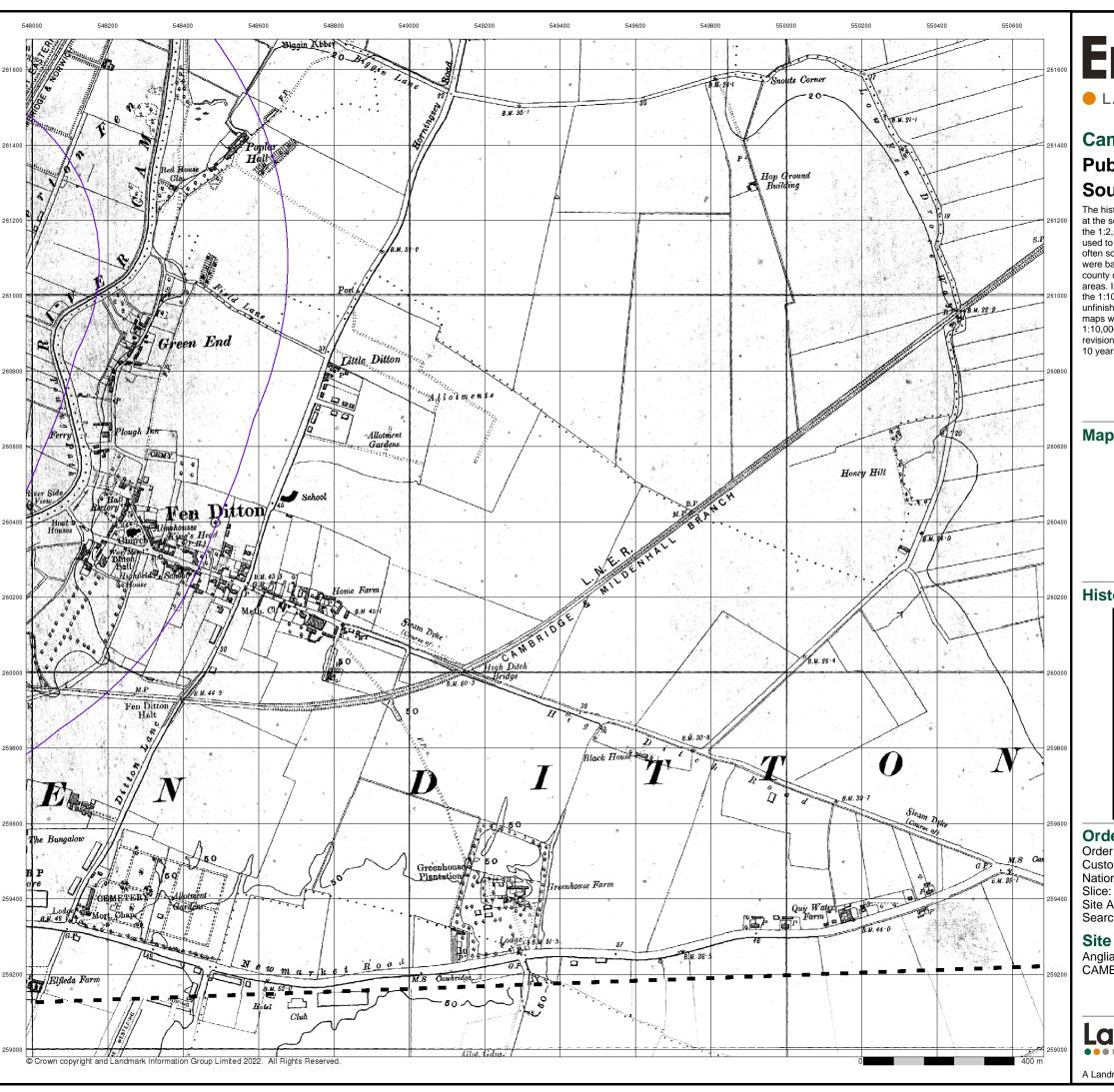


0844 844 9951 www.envirocheck.co.uk

A Landmark Information Group Service v50.0 26-Jan-2022 Page 3 of 14



0844 844 9951 www.envirocheck.co.uk



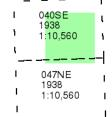
LANDMARK INFORMATION GROUP®

## **Cambridgeshire & Isle Of Ely Published 1938**

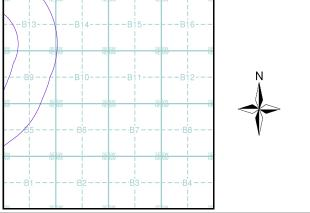
### Source map scale - 1:10,560

The historical maps shown were reproduced from maps predominantly held at the scale adopted for England, Wales and Scotland in the 1840's. In 1854 the 1:2,500 scale was adopted for mapping urban areas; these maps were used to update the 1:10,560 maps. The published date given therefore is often some years later than the surveyed date. Before 1938, all OS maps were based on the Cassini Projection, with independent surveys of a single county or group of counties, giving rise to significant inaccuracies in outlying areas. In the late 1940's, a Provisional Edition was produced, which updated the 1:10,560 mapping from a number of sources. The maps appear unfinished - with all military camps and other strategic sites removed. These maps were initially overprinted with the National Grid. In 1970, the first 1:10,000 maps were produced using the Transverse Mercator Projection. The revision process continued until recently, with new editions appearing every 10 years or so for urban areas.

### Map Name(s) and Date(s)



### **Historical Map - Slice B**



### **Order Details**

Order Number: 290270295\_1\_1 Customer Ref: 05425/D National Grid Reference: 548280, 260880

Site Area (Ha): Search Buffer (m): 9.58 1000

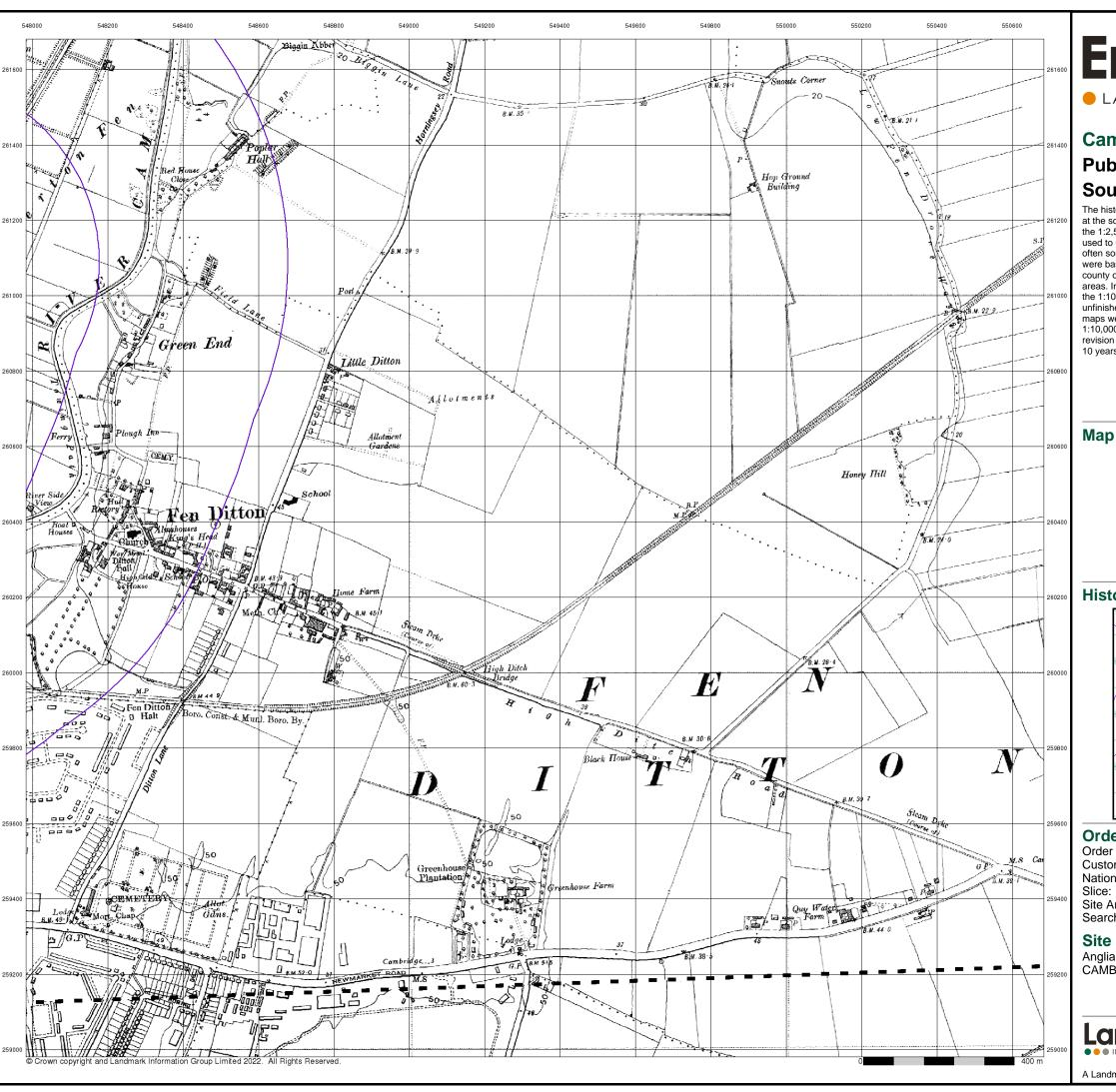
### **Site Details**

Anglian Water Authority, Milton House, Cowley Road, CAMBRIDGE, CB4 0AP



0844 844 9951 www.envirocheck.co.uk

A Landmark Information Group Service v50.0 26-Jan-2022 Page 5 of 14




LANDMARK INFORMATION GROUP®

# **Cambridgeshire & Isle Of Ely Published 1952**

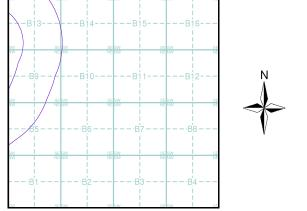
Source map scale - 1:10,560 The historical maps shown were reproduced from maps predominantly held

at the scale adopted for England, Wales and Scotland in the 1840's. In 1854 the 1:2,500 scale was adopted for mapping urban areas; these maps were used to update the 1:10,560 maps. The published date given therefore is often some years later than the surveyed date. Before 1938, all OS maps were based on the Cassini Projection, with independent surveys of a single county or group of counties, giving rise to significant inaccuracies in outlying areas. In the late 1940's, a Provisional Edition was produced, which updated the 1:10,560 mapping from a number of sources. The maps appear unfinished - with all military camps and other strategic sites removed. These maps were initially overprinted with the National Grid. In 1970, the first 1:10,000 maps were produced using the Transverse Mercator Projection. The revision process continued until recently, with new editions appearing every 10 years or so for urban areas.

### Map Name(s) and Date(s)



### **Historical Map - Slice B**



### **Order Details**

Order Number: 290270295\_1\_1 Customer Ref: 05425/D National Grid Reference: 548280, 260880

Site Area (Ha): 9.58 Search Buffer (m): 1000

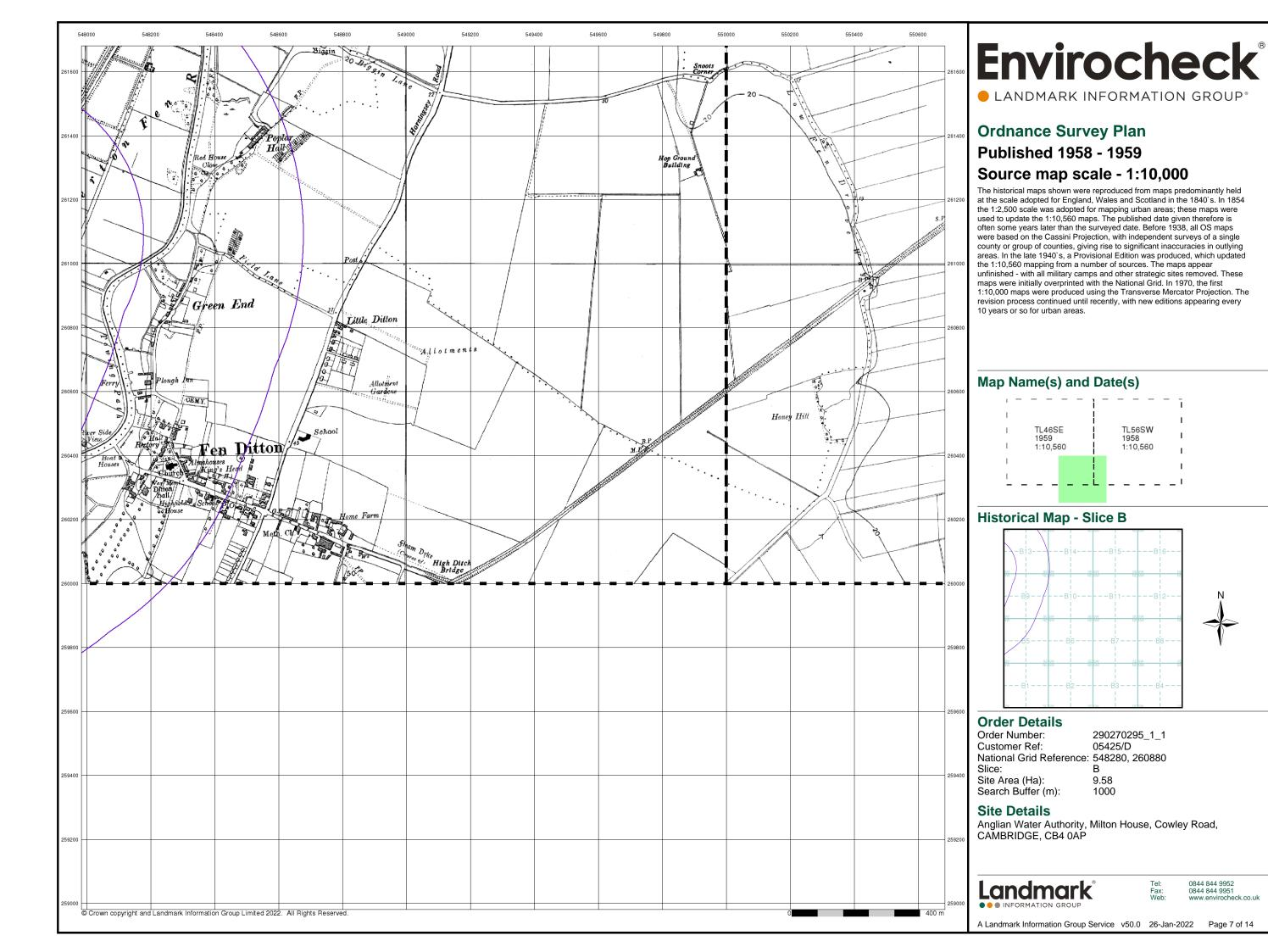
### **Site Details**

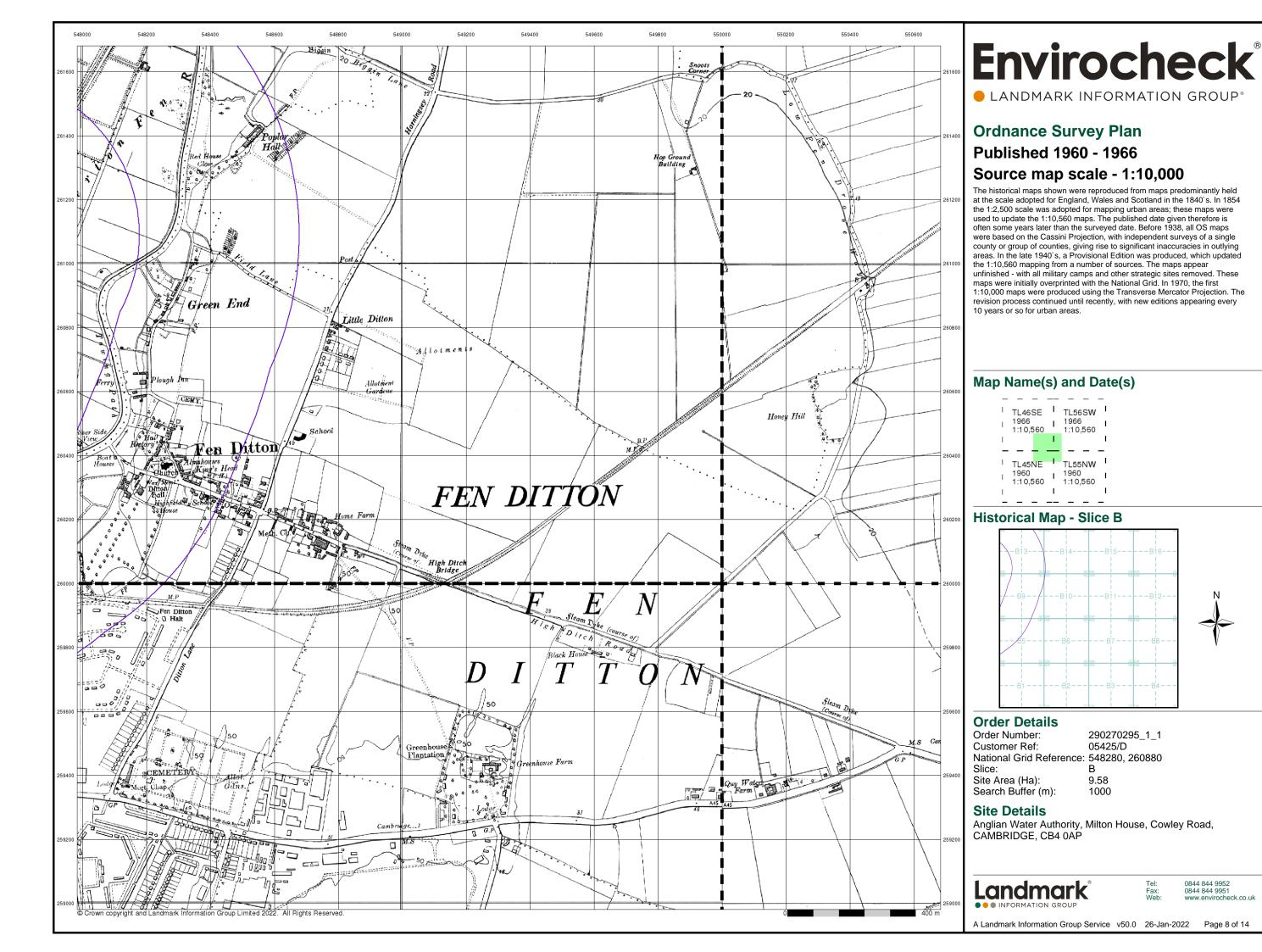
Anglian Water Authority, Milton House, Cowley Road, CAMBRIDGE, CB4 0AP

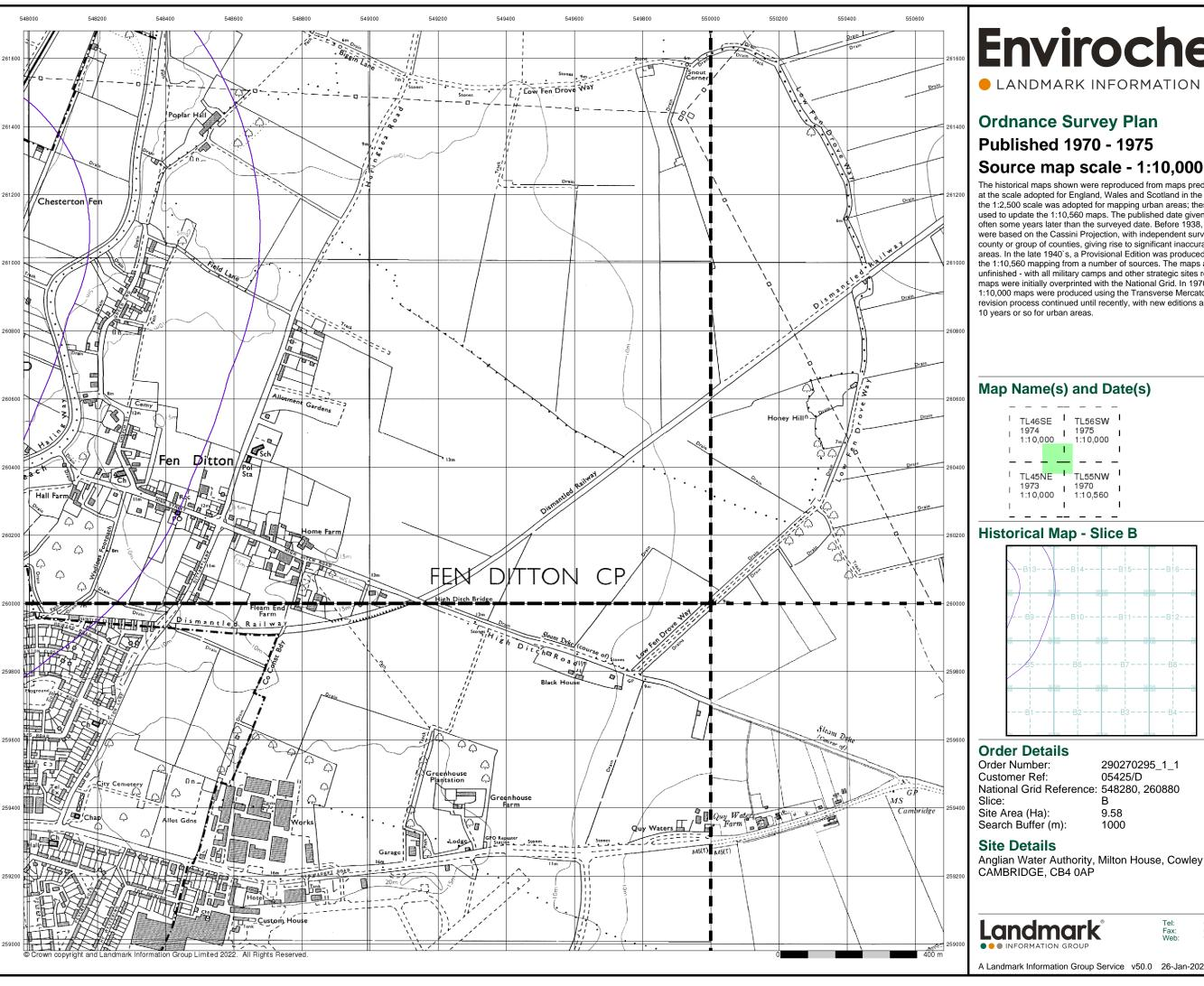


0844 844 9951 www.envirocheck.co.uk

A Landmark Information Group Service v50.0 26-Jan-2022 Page 6 of 14



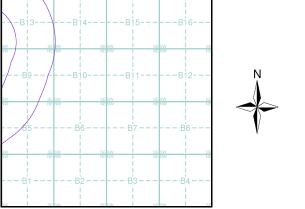




LANDMARK INFORMATION GROUP®

# **Ordnance Survey Plan Published 1970 - 1975**

The historical maps shown were reproduced from maps predominantly held at the scale adopted for England, Wales and Scotland in the 1840's. In 1854 the 1:2,500 scale was adopted for mapping urban areas; these maps were used to update the 1:10,560 maps. The published date given therefore is often some years later than the surveyed date. Before 1938, all OS maps were based on the Cassini Projection, with independent surveys of a single county or group of counties, giving rise to significant inaccuracies in outlying areas. In the late 1940's, a Provisional Edition was produced, which updated the 1:10,560 mapping from a number of sources. The maps appear unfinished - with all military camps and other strategic sites removed. These maps were initially overprinted with the National Grid. In 1970, the first 1:10,000 maps were produced using the Transverse Mercator Projection. The revision process continued until recently, with new editions appearing every

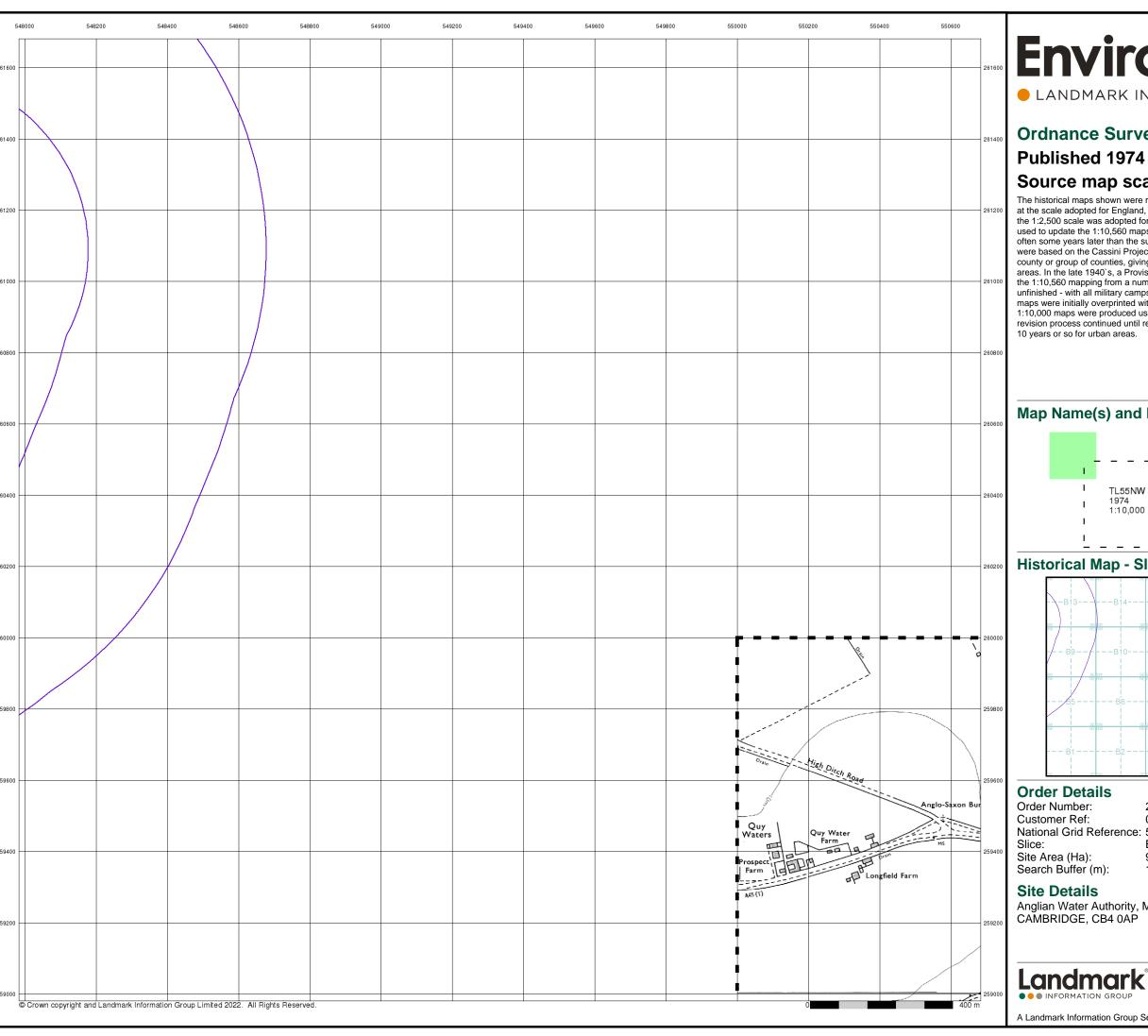


05425/D National Grid Reference: 548280, 260880

Anglian Water Authority, Milton House, Cowley Road,

0844 844 9951 www.envirocheck.co.uk

A Landmark Information Group Service v50.0 26-Jan-2022 Page 9 of 14



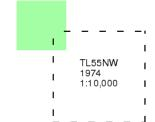
LANDMARK INFORMATION GROUP®

# **Ordnance Survey Plan**

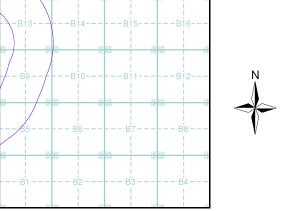
## Source map scale - 1:10,000

The historical maps shown were reproduced from maps predominantly held at the scale adopted for England, Wales and Scotland in the 1840's. In 1854 the 1:2,500 scale was adopted for mapping urban areas; these maps were used to update the 1:10,560 maps. The published date given therefore is often some years later than the surveyed date. Before 1938, all OS maps were based on the Cassini Projection, with independent surveys of a single county or group of counties, giving rise to significant inaccuracies in outlying areas. In the late 1940's, a Provisional Edition was produced, which updated the 1:10,560 mapping from a number of sources. The maps appear unfinished - with all military camps and other strategic sites removed. These maps were initially overprinted with the National Grid. In 1970, the first 1:10,000 maps were produced using the Transverse Mercator Projection. The revision process continued until recently, with new editions appearing every 10 years or so for urban areas.

### Map Name(s) and Date(s)



### **Historical Map - Slice B**



290270295\_1\_1 05425/D National Grid Reference: 548280, 260880 В

Anglian Water Authority, Milton House, Cowley Road,

9.58

1000



0844 844 9951 www.envirocheck.co.uk

A Landmark Information Group Service v50.0 26-Jan-2022 Page 10 of 14