APPENDIX 12.4 TECHNICAL VISUALISATIONS BY VUCITY

Cambridge North Brookgate Land Limited



PROJECT

Cambridge North

CLIENT

Brookgate Land Limited

STAGE

ZTV + AVR Document

ARCHITECTS MODEL REF

"220516-VU CITY MODEL ISSUE"

09 June 2022





Guide to reading this AVR study

(Table 1) Surveying and photography commenced on 2 March 2022 (Winter) and ended 14 April (Spring).

Due to extenuating circumstances, (Storms Eunice and Franklin and positive covid test results at MSA) some of the viewpoints were photographed without survey data. Where this is the case, MSA have revisited the viewpoints to capture additional photographs and accompanying survey data.

In these scenarios, type 3 winter photographs and type 4 spring photographs are presented for comparison, (Scenario 3)

Scenario 1

Winter survey and type 4 photography captured

View Map



Winter Photo + Survey report



Existing photo *Type 4*



AVR Mix Trees 1 Year



AVR Mix Trees 15 Years



Scenario 2

Verified view not required, type 3 photo and VU.CITY (type 2) render used

View Map



Existing photo **Type 3**







Scenario 3

Winter type 3 photo captured without survey info. Spring photo and survey captured

View Map



Winter Photo report



Existing photo **Type 3**



AVR Mix



Spring Photo + Survey report



Existing photo **Type 4**



AVR Mix Trees 1 Year



AVR Mix Trees 15 Years



View Number	View Name	Date Taken	Type
t/i	LVIA - Footbridge over A14	30 March 2021	3
2	LVIA - Bramble LNR	07 March 2022	4.
	HER - Castle Mound	19 November 2021	3
4	LVIA - Coviley Road	02 March 2022	ā.
5	LVIA/HER - Ditton Meadows	14 March 2022	3
5	LVIA/HER - Ditton Meadows	6 April 2022	4:
6	HER - Green End	6 April 2022	4
7a	(MA/HER - Footpath 162/1 at Fen Road	30 March 2021	3
7b	IVIA/HER - Footpath162/1 at Baits Rite Lock	02 June 2021	3
7c	HER - Harmcamlow Way at Biggin Abbey	14 March 2022	3
7c	HER - Harmcamlow Way at Biggin Abbey	5 April 2022	4
8	LVIA/HER - Footpath 85/6 Fen Ditton	14 March 2022	3
e	LVIA/HER : Footpath 85/6 Fen Ditton	S April 2022	4
	7994-975-55-W/W.T-v. V.E.	District Court	2
9.	LVIA/HER - Field Lane bywny	14 March 2022	3
9	LVIA/HER - Field Lane byway	06 April 2022	4
10	LVIA/HER - Low Fen Drove way - west	14 March 2022	3
10	IVIA/HER Low Fen Drove way - west	04 April 2022	4.
11	HER - Low Fen Drove way - east	30 March 2021	3
12	HER - Low Fen Drove way - south	26 July 2021	3
13	LVIA - Syway 162/3	30 March 2021	3
14	LVIA - Guided busway	7 April 2022	4
15	LVIA/HER - Ditton Meadows	14 March 2022	(1946)
15	LVIA/HER - Ditton Meadows	06 April 2022	4
16	LVIA/HER - Stourbridge Common	14 March 2022	3:
16	LVIA/HER: Stourbidge Common	06 April 2022	4
17	HER - East of Milton Conservation Area	7 February 2022	3
18	HER - St Peter's Church, Horningsea	03 March 2022	3
18	HER - St Peter's Church, Horningsea	04 April 2022	4
19	HER - Horningsea Conservation Area, Priory Road	03 March 2022	3
19	HER - Horningsea Conservation Area. Priory Road	04 April 2022	4
20	LVIA - A14 bridge over the River Cam		2.
21/E3	HER - Stourbridge Common - west	30 February 2022	3
21/E3	HER - Stourbridge Common - west	13 April 2022	4
22	HER - Chapel of St Mary Magdalene, Newmarket Road	04 March 2022	4
23	LVIA/HER - Horningsea Road bridge over A14	30 March 2022	3
24	LVIA/HER - Fen Ditton Conservation Area, High Street	30 March 2022	3
ET	IVIA - Chisholm Trail bridge on River Cam	04 April 2022	4
E2	LVIA - Chisholm Trail	04 April 2022	4
E4	LVIA - Stourbridge Common, riverside	30 March 2021	3
ES	Discovery Way	4.9.20.7777000077	2
E6	Fen Road		2
P1	LVIA - Harmcamlow Way - riorth	14 March 2022	3
P1	LVIA - Harricatrilow Way - north	04 April 2022	4
	A - SALO TO MONOTO DE CARTO DO COMO DE	Detailed to the	
P4	LVIA - Little Wilbraham Road	15 March 2022	3
P4	LVIA - Little Wilbraham Road	05 April 2022	4
P5	LVIA - Worts' Causeway/Shelford Road	07 April 2022	#.
P6	LVIA - Limeklin Road, West Pit LNR	05 April 2022	4
P7	LVIA - Redmeadow Hill	16 February 2021	3
able 1	HER - Coronation Avenue, Anglesey Abbey	03 March 2022	4

Table 1

Guide to reading this AVR study

VIEWPOINT	TYPE/AVR	COMMENT	
1 - LVIA - Footbridge over A14	NEC LCVIA VP5 /	Excluded as the proposal is not visible	
2 - LVIA - Bramblefilleds LNR	4/0		
3 – HER - Castle Mound	4/0	Appendix F / Excluded in the LVIA as the proposal is not visible	
4 - LVIA - Cowley Road	4/3		
5 – LVIA/HER Ditton Meadow – Footpath 85/2	4/0	NEC LCVIA VP2	
6 – HER - Green End	4/2	-	
7a - LVIA/HER - Footpath 162/1 at Fen Road	Excluded as the proposal is not visible		
7b - LVIA/HER - Footpath162/1 at Balts Bite Lock	Appendix F / Excluded as the proposal is not visible		
7c - HER - Harmcamlow Way at Biggin Abbey	4/0	NEC LCVIA VP4	
8 - LVIA/HER - Footpath 85/6 Fen Ditton	4/3	NEC LCVIA VP3	
9 - LVIA/HER - Field Lane byway	4/3	-	
10 - LVIA/HER - Low Fen Drove way - west	4/0		
11 - HER - Low Fen Drove way - east	4/0	Excluded in the LVIA as the proposal is not visible	
12 - HER - Low Fen Drove way - south	4/0	Excluded in the LVIA as the proposal is not visible	
13 - LVIA - Byway 162/3	NEC LCVIA VP6 /	Excluded as the proposal is not visible	
14 - LVIA - Guided busway	4/3		
15 - LVIA/HER - Ditton Meadows	4/3	NEC LCVIA VP1	
16 - LVIA/HER - Stourbridge Common	4/3	-	
17- HER - East of Milton Conservation Area	2/1	-	
18 - HER - St Peter's Church, Horningsea	2/0		
19 - HER - Horningsea Conservation Area, Priory Road	4/2	-	
20 - LVIA - A14 bridge over the River Cam	2/2	Type 2 due to safety issue in proving a photograph and survey from the A14	
21/E3 - HER - Stourbridge Common - Red Lion bridge	4/2	-	
22 - HER - Chapel of St Mary Magdalene, Newmarket Road	4/2	Excluded in the LVIA as the proposal is not visible	
23 - LVIA/HER - Horningsea Road bridge over A14	Excluded as the	Excluded as the proposal is not visible	
24 - LVIA/HER - Fen Ditton Conservation Area, High Street	Excluded as the	proposal is not visible	
E1 - LVIA - Chisholm Trail bridge on River Cam	4/3	-	
E2 - LVIA - Chisholm Trail	4/3		
E4 - LVIA - Stourbridge Common, riverside	Excluded as the proposal is not visible		
E5 - LVIA – Discovery way	2/2	Added post agreement of technical visualisations	
E6 - LVIA – Fen Road	2/2	Added post agreement of technical visualisations	
P1 - LVIA - Harmcamlow Way - north	4/0		
P4 - LVIA - Little Wilbraham Road	4/0		
P5 - LVIA - Worts' Causeway/Shelford Road	4/0	Appendix F	
P6 - LVIA - Limeklin Road, West Pit LNR	4/0	Appendix F	
P7 - LVIA - Redmeadow Hill	Appendix F / Excluded as the proposal is not visible		
P8 - HER - Coronation Avenue, Anglesey Abbey	4/0		









Table 1 summarises the agreement reached in discussion with the LPA, through the utilisation of VU.CITY and a variety of initial technical visualisations, on the selection of viewpoints to be considered in the LVIA and heritage assessments, and the approach to technical visualisations. It should be noted that views to inform the heritage assessment (HER in Table 1) are considered in the relevant ES chapter.

Viewpoints that are excluded from the LVIA were tested with VU.CITY and on the site surveys. as shown in fig 1.

fig 2 VU.CITY is currently limited to outputting images in the 16:9 ratio as most of its use is screen/monitor based. To match the ratio of the type 4 photography, increasing the field of view and cropping the VU.CITY render is necessary.

Lens info for VU.CITY renders are therefore labelled as approximations fig 3.

Viewing the verified photomontages

All verified photos were taken using a Canon 6D camera with a Canon EF 50mm f/1.4 USM Fixed Lens. The final output of the RAW/JPEG files is 5472 x 3648 at 300dpi. This equates to a printable size of 463.3mm x 308.86mm.

The Landscape Institute suggests that "A 'mathematically correct' image is established for a 50mm FL approximately 39.6 Horizontal Field of View (HFoV) image, printed at a size of 390mm x 260mm on an A3 sheet, and held at 542mm¹ from the eye. [1. Note that 542mm simply establishes a mathematical reference point. Generally, there is no need to hold the image at such a specific distance.] This 'monocular view' represents a reference point of 100% in this guidance note, against which enlargements, such as 150%, can be described. For example, a 50% increase in image size can be described as a 150% enlargement."

Verified photographs have therefore been reduced to 84% of their actual printable size in order to conform to the Landscape Institutes guidance for printing 50mm lens images on A3 paper at 390mm x 260mm. A scale millimetre ruler has been applied to all verified photos in order to verify the reduction amount and that the image has not been cropped or distorted in any way when reproduced. It should be noted that enlarging AVR's above 100% will begin to expose pixel size to the naked eye and diminish the verifiability of an image.

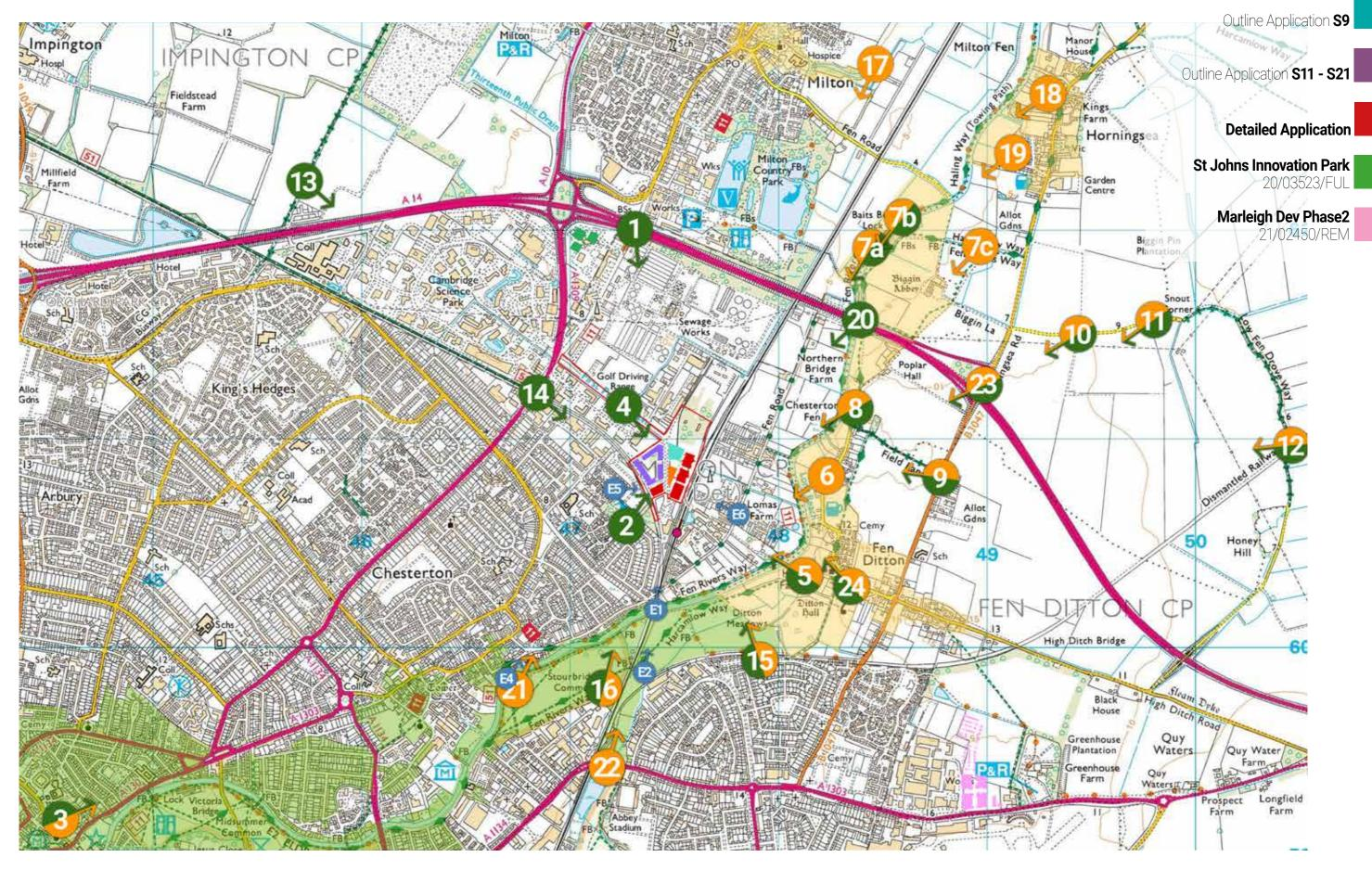
Finally, this document has enough 'bleed' on the edges to allow for printing to 'actual size' (in printer settings) without cropping any information. This will ensure that the ruler below aligns with real life. Using the 'fit to page' setting when printing will result in a further reduced image and because printers vary in their ability to print to the edge of a page.







View locations









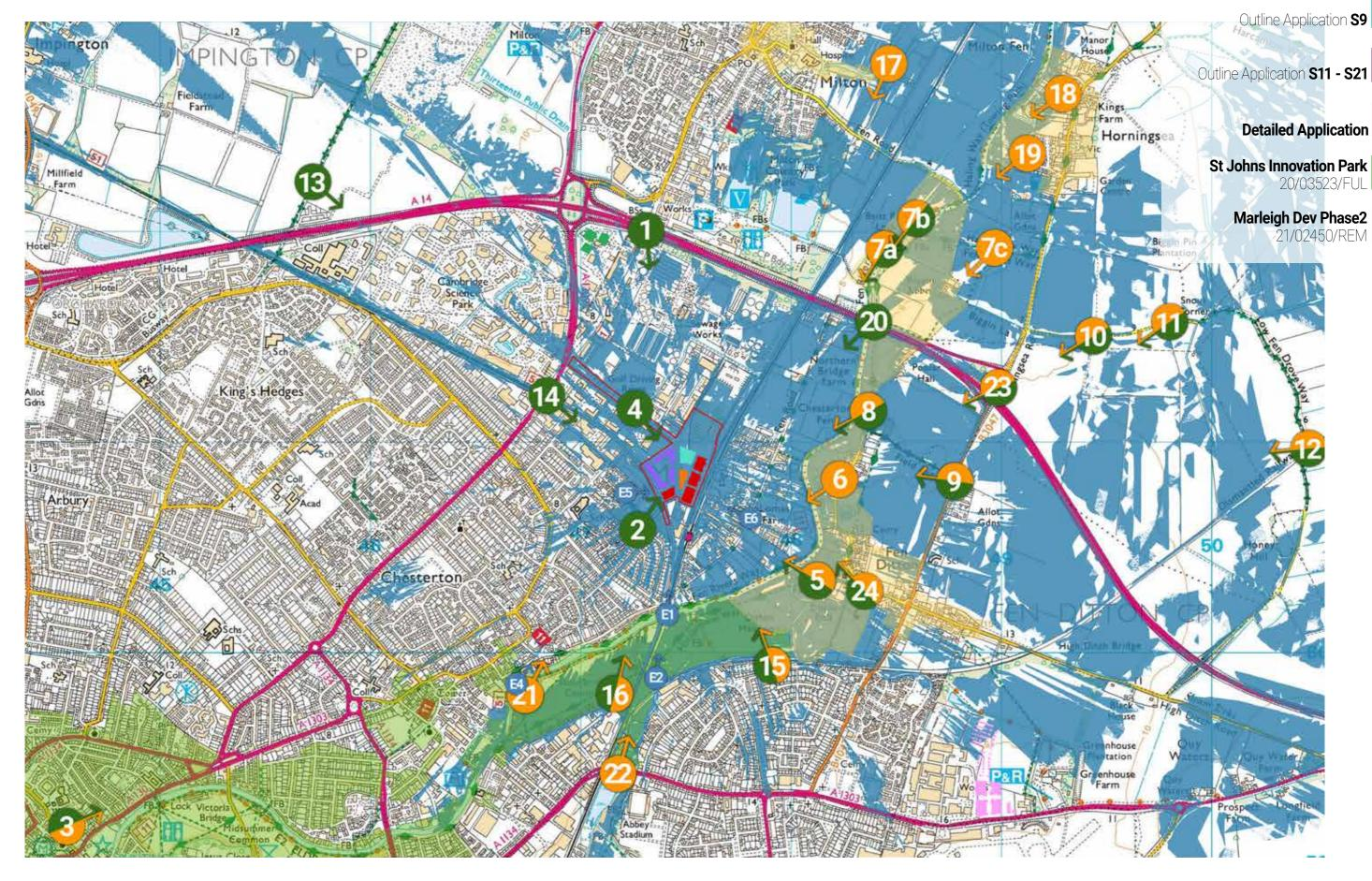






View locations + ZTV Detail Application - Trees OFF







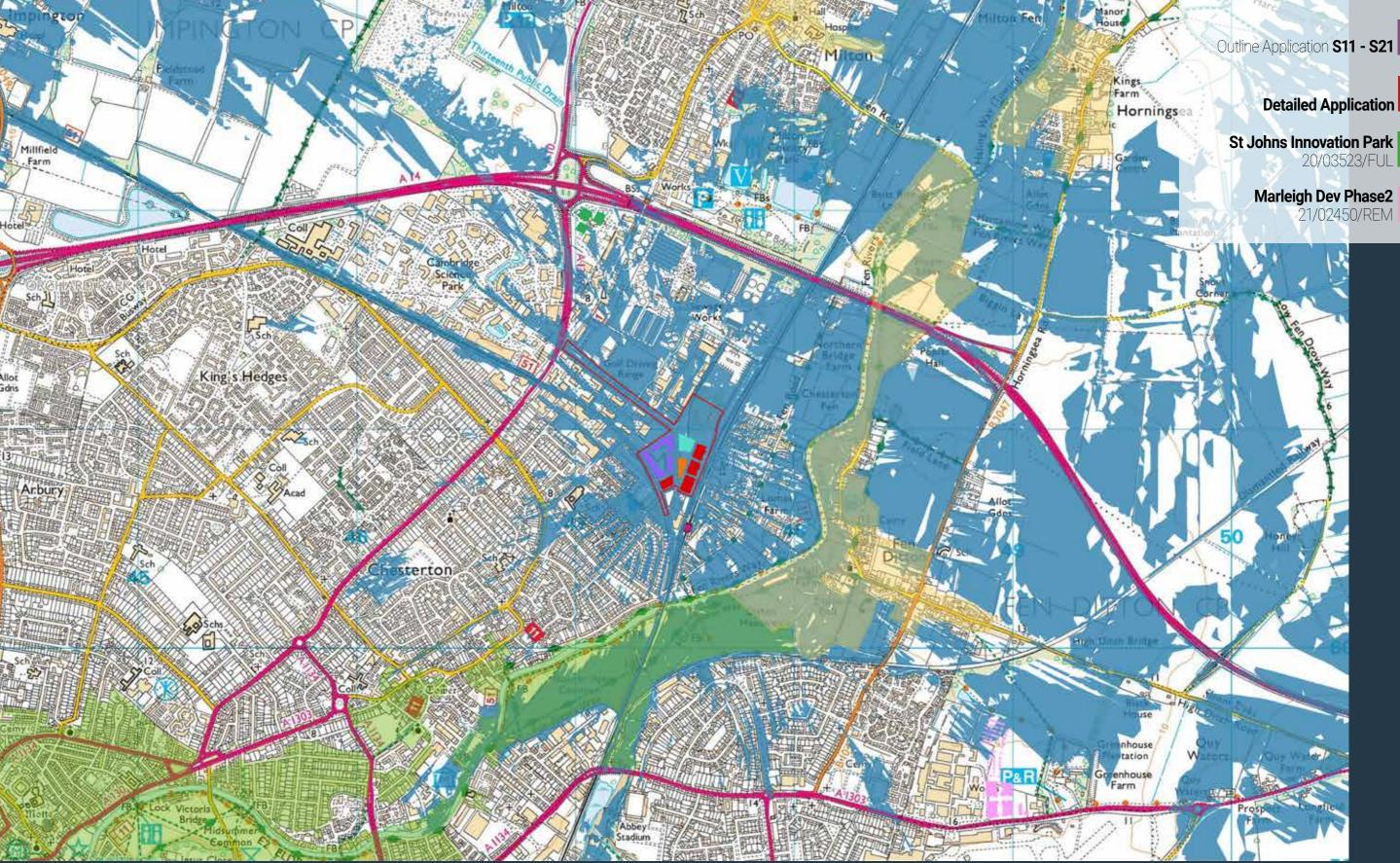


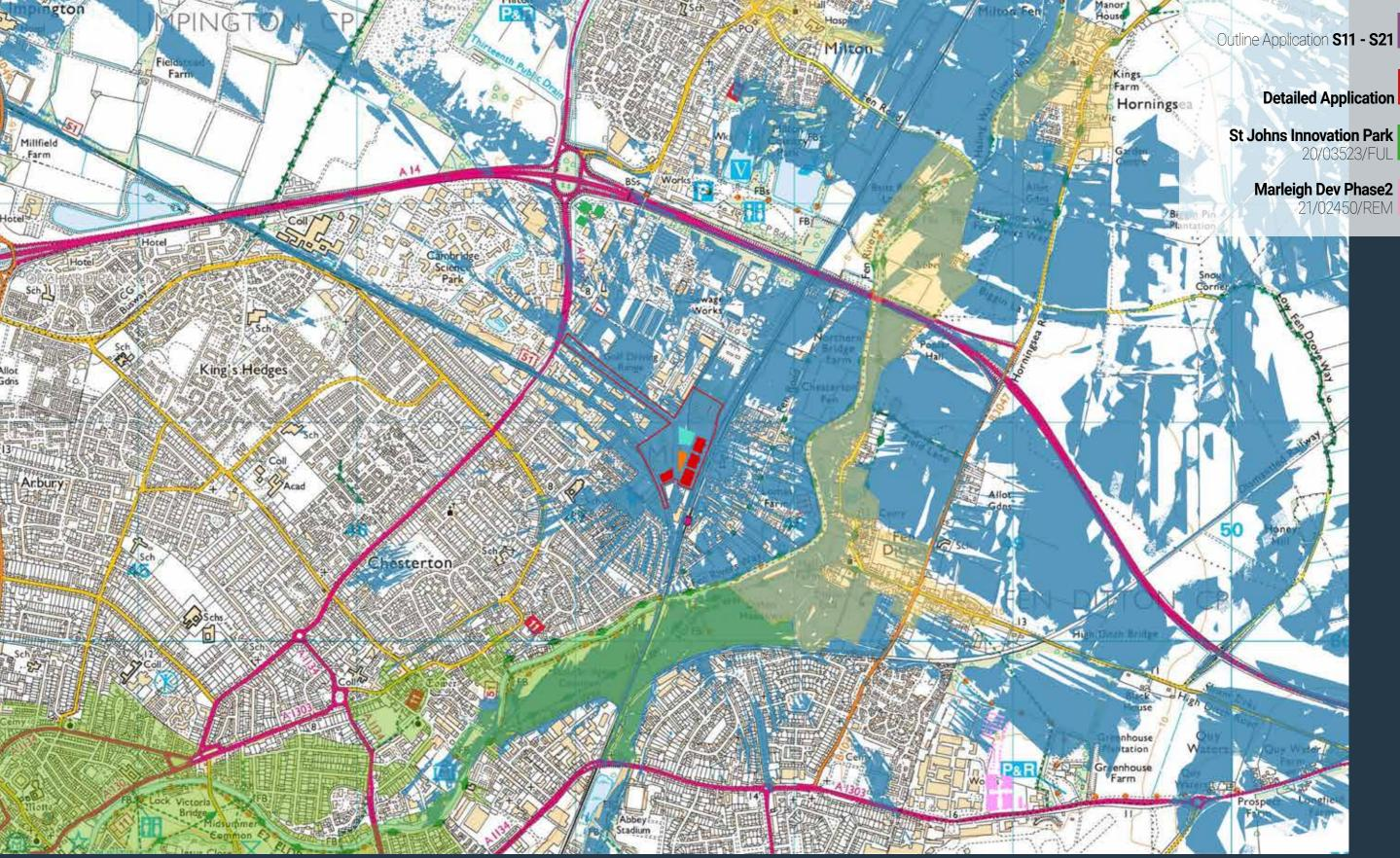


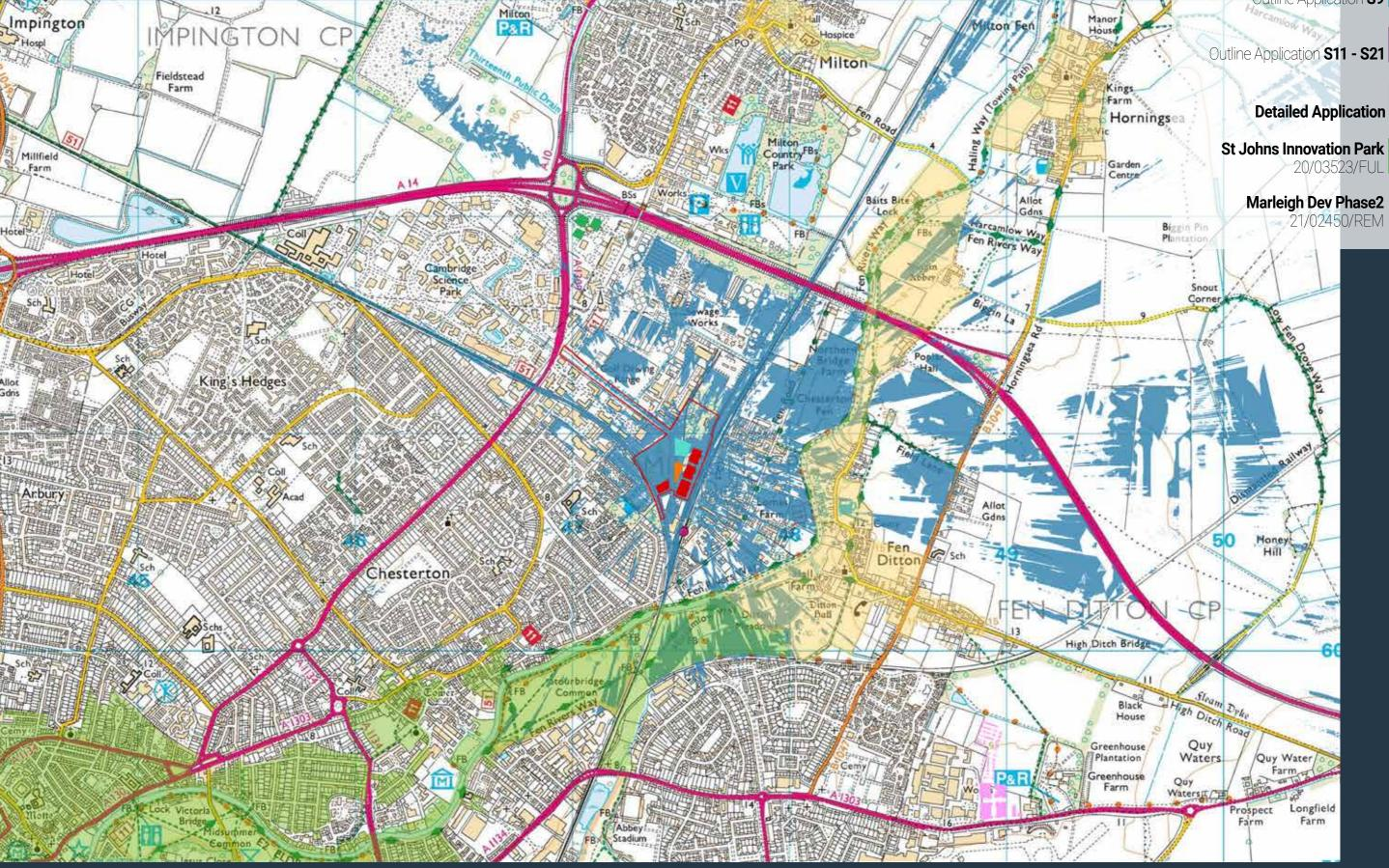










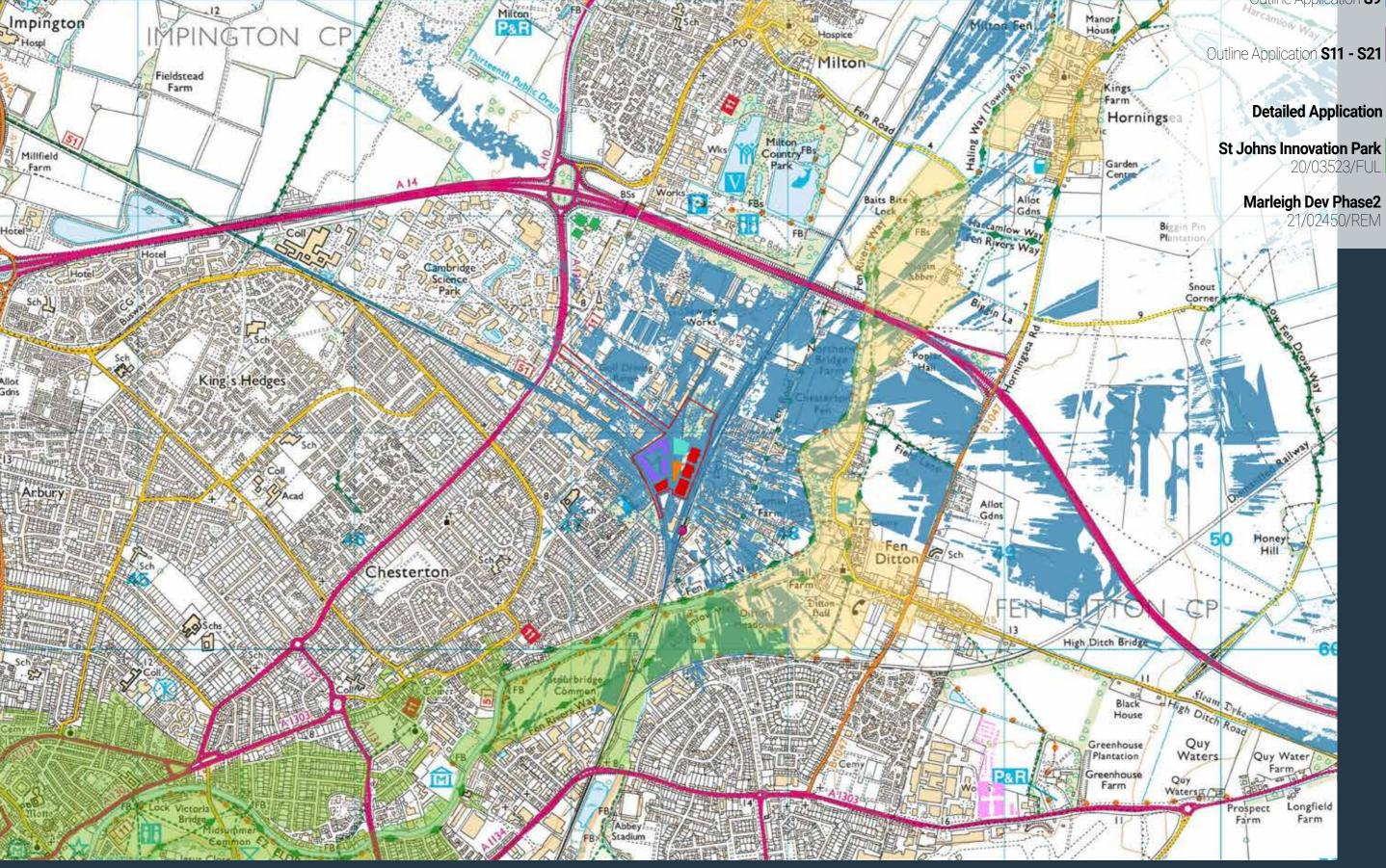


Site visibility at 1.6m

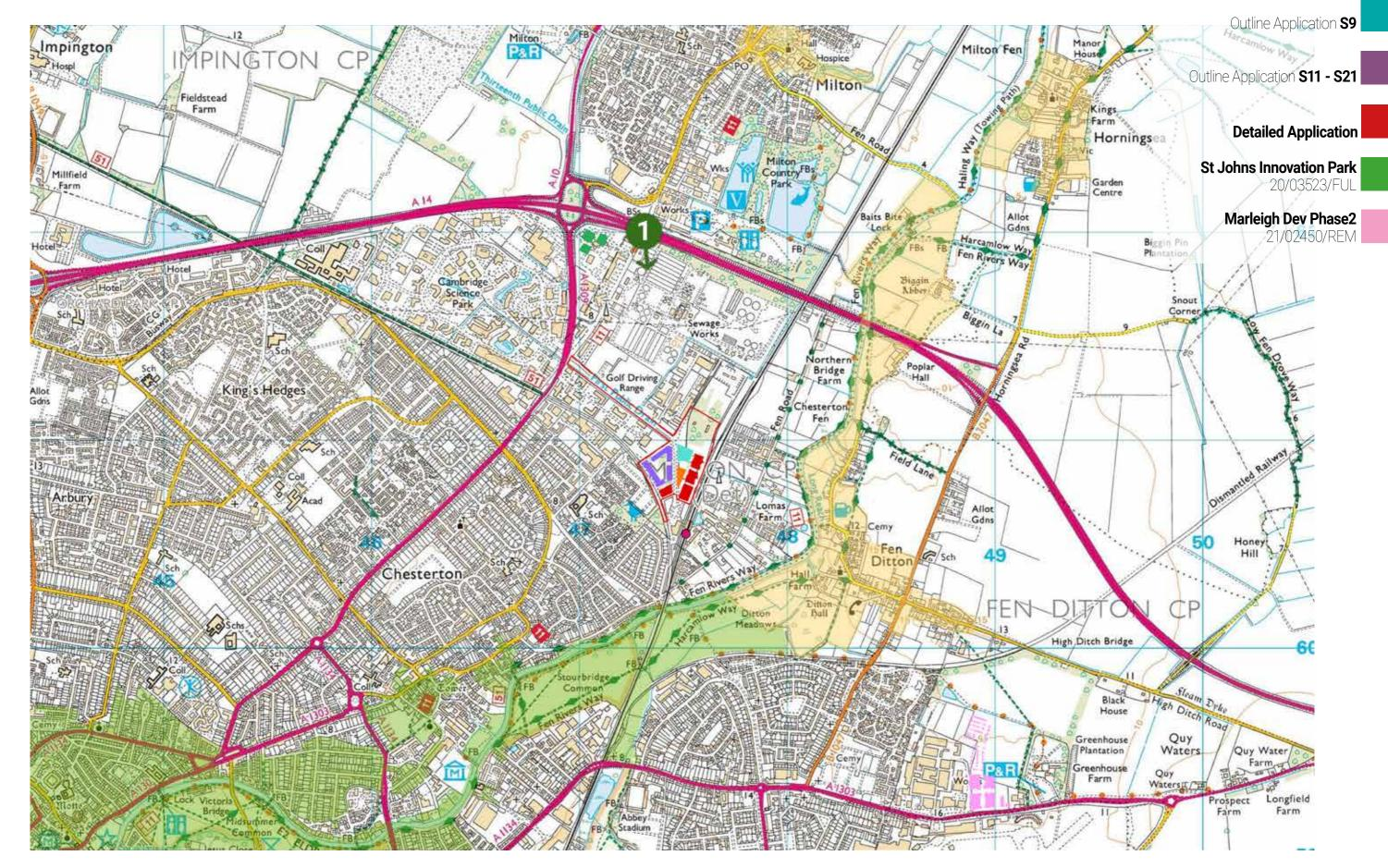
above ground height

Cambridge City

Conservation Area



Ol Footbridge over Al4













WINTER

LVIA - Footbridge over A14

Type 1 n/a

Camera Location 547306, 262001 Lens

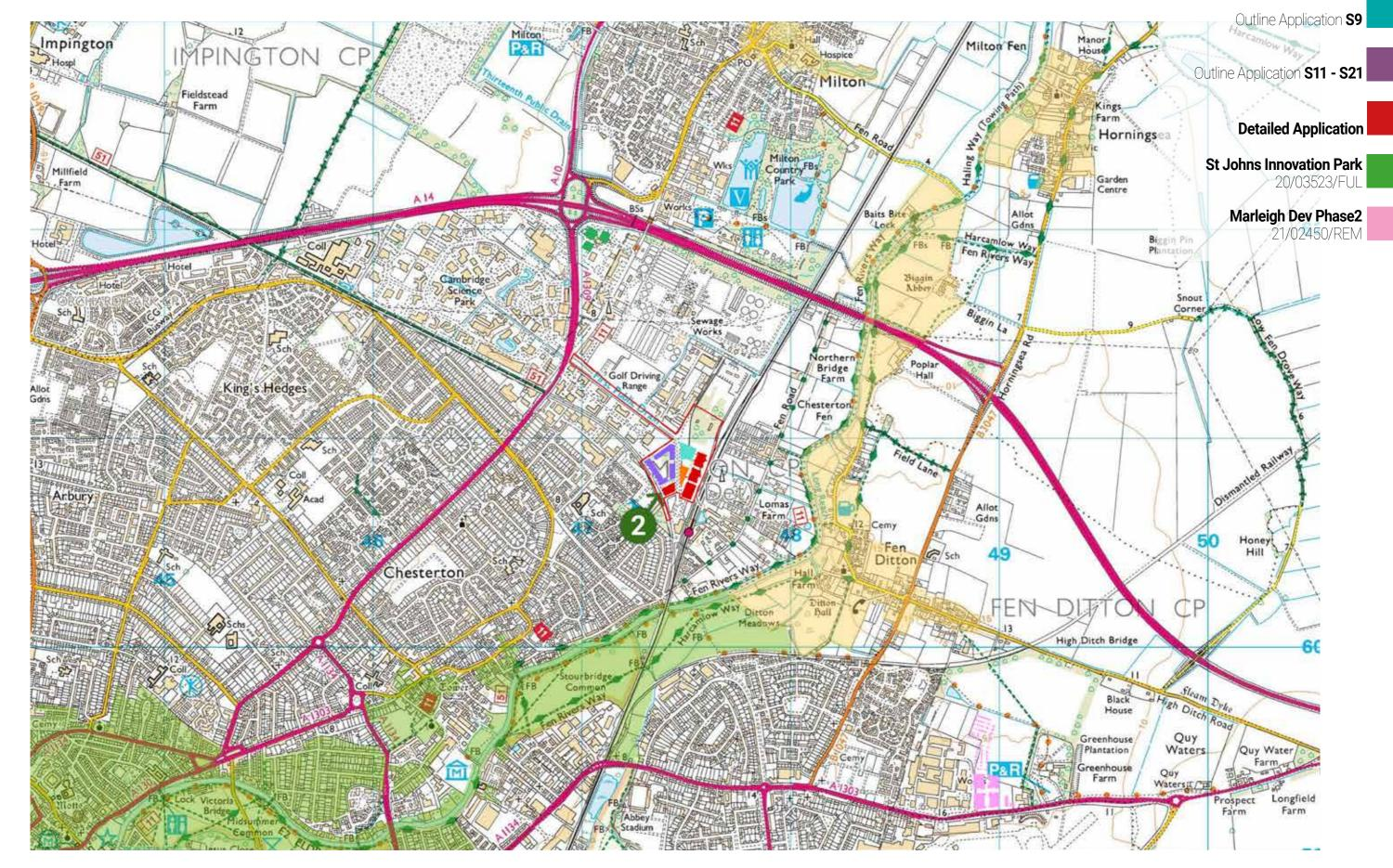
50mm



Ш



02 Bramble LNR













MSA-No: 5698 Camera No: V02

Project: Cambridge Views Description: Nail in the grass

Camera height: 1.60m Details:

Coordinates (E N H): 547263.9860 260632.9830 6.5130

Canon EOS 6D Camera:

Canon Zoom Lens EW82 16-35mm, EF 50mm Lens:

Focal length: 16mm, 24mm & 50mm

Shift/Tilt: 0 Degrees

Date and time: 07/03/2022 11:09









> MSA Camera Position



> MSA 24mm Photo



> Location Map



> Zoomed MSA Camera Position

WINTER

Type 4 n/a

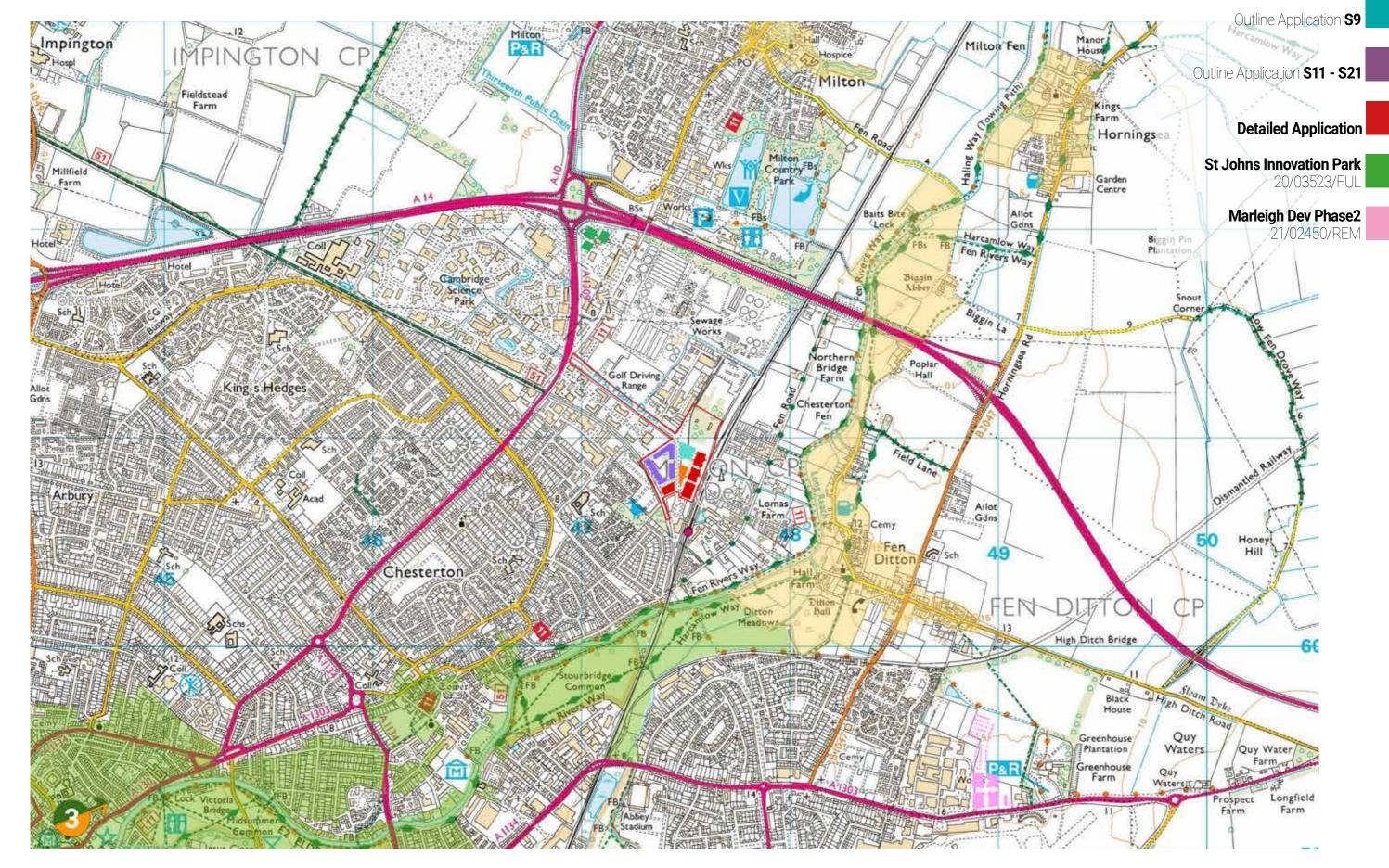


O2 LVIA - Bramble LNR

Parameter Plan S9 Marleigh (21/02450/REM) Photo AVR Camera Location Lens
Parameter Resi Parameter Plan S8 St Johns (20/03523/FUL Type 4 1,2,3 547264, 260633 24mm



03 Castle Mound













Type 1 n/a

Camera Location 544581, 259188

50mm



WINTER

HER - Castle Mound

Marleigh (21/02450/REM)

Type 2 2,3

Camera Location 544581, 259188

Lens (approx) 50mm

PROPOS



WINTER

HER - Castle Mound

tailed Application

rameter Plan S9 Marleigh (21/02450/REM)

Type 2 0

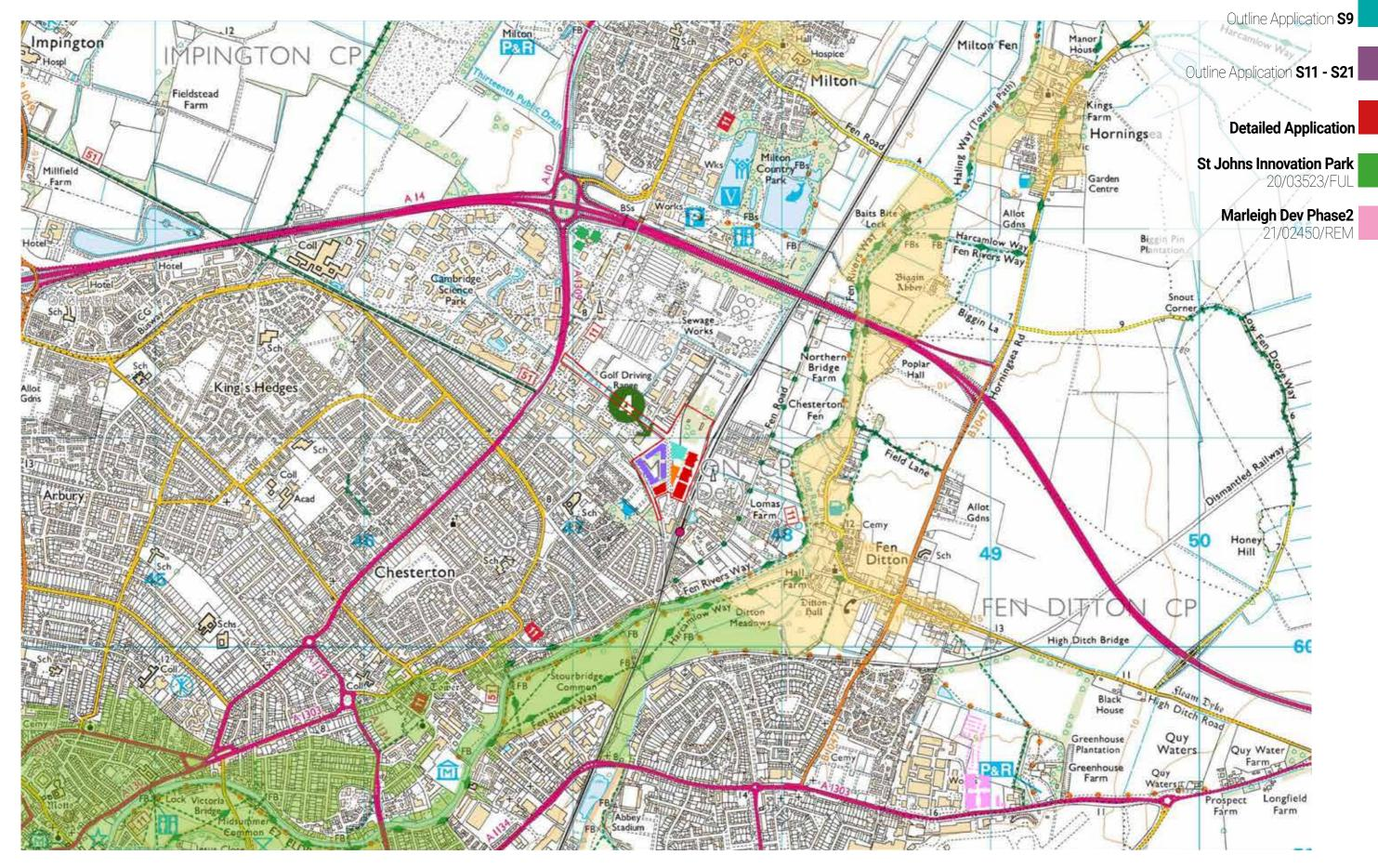
Camera Location **544581, 259188**

Lens (approx)

50mm



04 Cowley Road













MSA-No: 5698 Camera No: V04

Project: Cambridge Views Description: Nail in the Pavement

Camera height: 1.60m Details:

Coordinates (E N H): 547236.219 261176.503 7.219

Canon EOS 6D Camera:

Canon Zoom Lens EW82 16-35mm, EF 50mm Lens:

Focal length: 16mm, 24mm & 50mm

Shift/Tilt: 0 Degrees

Date and time: 02/03/2022 15:45



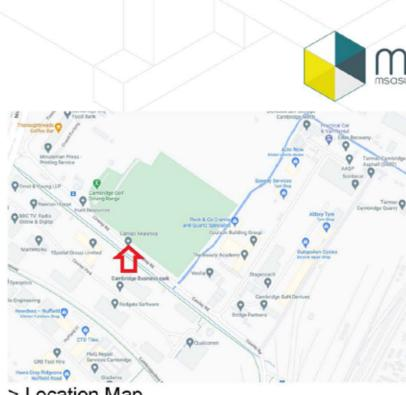








> MSA 50mm Photo



> Location Map



> Zoomed MSA Camera Position

Type 4 n/a





Marleigh (21/02450/REM) St Johns (20/03523/FUL

Type 4 1,2,3

Camera Location 547236, 261177

50mm





Type 4 0,1,2,3

Camera Location 547236, 261177

50mm



19thNovember 2021



