

These drawings have been produced with reference to the CDM Regulations 2015. Please note that these are pre-construction phase drawings and should be subject to further design risk management as required in accordance with Regulation 9


- These drawings have been produced with reference to the CDM Regulations 2015. Please note that these are pre-construction phase drawings and should be subject to further design risk management as required in accordance with Regulation 9.
 All dimensions in metres unless stated otherwise.
 This drawing is based on Make drawing '239-ACME-PLOT-PROPOSED-1-2000-GF-PLANNING_with Make' received 07/40/2021.

- 239-ACME-PLOT-PROPOSED-1-2000-GF-PLANNING_with Make' received 07/10/2021.
 4. The purpose of this drawing is to show the location of the proposed service road on cross sections of the existing ground.
 5. Levels information based on topographical survey data in Survey Solutions drawing 20852ea Rev A dated 19/01/2018.





Dennis Sabre Fire Tender (LWB)
Overall Length 7.700m
Overall Width 2.430m
Overall Body Height 3.512m
Min Body Ground Clearance 0.397m
Track Width 2.380m
Lock to lock time 5.00s
Kerb to Kerb Turning Radius 7.400m



Brookgate Ltd

Cambridge North

INFORMATION
PJA JOB No. SUB-CODE DRAWING NO. REVISI

05425 - C - 2204 - P2

Revision Letter: P - Prelim / A - Approval / T - Tender / C - Construction
BIM DRAWING REFERENCE

GD 20.04.22 AI@As Shown OB