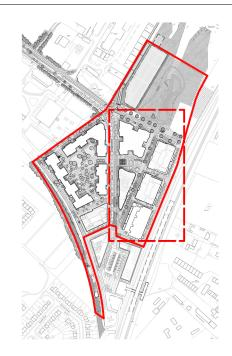


## NOTES

DO NOT SCALE FROM THIS DRAWING TO BE READ IN COLOUR Contractors, sub-contractors and suppliers are to verify any critical dimensions on site prior to commencing work, fabrication or construction of any elements. Any discrepancies or errors must be brought to the attention of Robert Myers Associates. All structural elements are shown indicatively. For all elements of structure, refer to structural engineers' and specialist sub-contractor/fabricators' design, detail and specification. The drawings are to be read in conjunction with all relevant landscape architect, consultant and specialist drawings. This drawing is to be read specifically in conjunction with: 630\_01(DN)002 Outline Landscape Specification; 630\_01(MP)005 Hard Landscape Strategy (West); and 630\_01(MP)007 Hard Landscape Strategy

# LOCATION PLAN SCALE: NTS

(Wild Park).



### PURPOSE OF ISSUE

Rev:	Date:	Drawing Status:
P1	27.05.22	FOR PLANNING

#### REVISIONS

Rev:	Date:	Description:
P1	27.05.22	First Issue

# CAMBRIDGE NORTH

#### Client: Brookgate

Drawing: Hard Landscape Strategy (East)

Project No: 630\_01

Drawing No: 630_01(MP)006									
Scale: 1:1000 @A3	Rev:	P1							
Date: May 2022	Drawn:	EL							
Checked: JB	PM Checked:		RM						



13-15 Covent Garden Cambridge CB1 2HS

Tel: +44 (0) 1223 351400

info@robertmyers-associates.co.uk www.robertmyers-associates.co.uk

DO NOT SCALE FROM THIS DRAWING © Robert Myers Associates

#### Site boundary



Tarmac to road o CCC standards



Granite setts to loading bay and basement entry ED granite, colour: silver-grey; 100x100x80, laid staggered bond. Tumbled

Granite setts to pedestrian crossing points d bond. Flamed finish



Existing charcoal block paving to be retained,



Block paving to raised tables, to match Station Square gbone. To CCC standa Block paving to ramp, to match Station Square

endicular to traffic direction. LxWxD), laid in stretcher bond perp Block paving to parking spaces

ter; colour Amber Buff. 200x100x80 (LxWxD),



P-1

Block paving to Cycle path meal. 200x100x80 (LxWxD), laid stretcher bond

Block paving to pedestrian pavement colour Oatmeal Granite 600x200x80 (LxWxD) laid stretcher bond shown on plans




Scale 1:1000 @ A3

Mosaic' mix slab paving to Chesterton Square /Station Row/Piazza larshall Modal; colour mix of 60% Light Cream Granite, 30% Oatmeal Granite and 10% Ind 20x300x80 and 400x300x80 (LxWxD), laid random stretcher bond as shown on plan.

ateriets embedded in delineated paving. To specialist's design and




. Stone paving band to Chesterton Square Sranite paving band; colour: pink/warm grey; 300 to 600 width, cut to pati Yefer to drawing 630\_01 (CD) 007 Chesterton Square paving detail



SuperCEDEC self-binding aggregate to Chesterton Square tree grid perCEDEC selfbinding rolled gravel surface. Colour silver, contained by Evered dging

'Mosaic' mix block paving to Station Row cycle path Marshall Modal; colour mix of 50% Blush; 25% Indian Granite and 25% Light Cream Granite. 200x000x80 (LXWXD), laid stretcher bond in direction of travel







Soft landscape planting Refer to Soft Landscape drawings)





Ventilation grille Refer to architect's details and specifications





'Gravel safe' loose surfacing to contained play areas

mpact absorbing rounded gravel productsupplied by CEDEC, conformin to BS-EN 1176 and BS-EN1177

Trail - Gravel / Breedon gravel

Decking, FSC hardwood