Main Modifications to the South Cambridgeshire Local Plan (Composite Version)

The following schedule includes Main Modifications to the South Cambridgeshire Local Plan from Chapter 6 of the Main Modifications consultation (Jan 2018) (RD/MM/010), and South Cambridgeshire main modifications from the Proposed Modifications Joint Consultation December 2015 (RD/MC/010), submitted to the Inspectors in March 2016 (RD/MC/150).

The modification numbering used in those documents has been replaced with a new modification number.

Key: <u>Underlined bold text</u> = new text added <u>Strikethrough bold text</u> = text to be removed

Mod. No.	Local Plan Page	Policy / Paragraph	Proposed Modification
Chapter 1	: Introducti	on	
SC1	7	on After paragraph 1.17	Add new Policy LP/1 and supporting text (new paragraph 1.17a): 'Policy LP/1: Superseded Policies referred to in Adopted Area Action Plans Where policies of the Local Development Framework referred to in adopted Area Action Plans are superseded by policies of this Local Plan, the more up to date Local Plan polices will be applied, as set out in Appendix Ba. 1.17a The adopted Area Action Plans remain part of the development plan, and in places make reference to policies in other parts of the Local Development Framework, in particular the Core Strategy DPD and Development Control Policies DPD. For clarity on the policies to be applied in decision making involving the Area Action Plan sites, where reference is made in an Area Action Plan to a policy elsewhere in the Local Development Framework, the replacement policy in the Local Plan will apply. A schedule is included in Appendix Ba of the plan, identifying the relevant references in the adopted Area Action Plans that are superseded by the Local
			Plan and the Local Plan policies that will be applied.'
SC2	7	After Paragraph 1.20	Add two new paragraphs after paragraph 1.20: <u>'Strategic policies and neighbourhood planning</u> <u>1.21 There is a list of basic conditions in the</u> <u>Town and Country Planning Act 1990 that must</u> be met by a Neighbourhood Plan before it can be

Mod. No.	Local Plan	Policy / Paragraph	Proposed Modification
NO.	Page	i alagiaph	
			successful at independent examination and ultimately adopted by a Local Planning Authority. One of these is that any draft Neighbourhood Plan must be in "general conformity" with the strategic policies contained in the development plan for the district. According to the National Planning Policy Framework (NPPF) a local planning authority should set out clearly the strategic policies for their area (paragraph 184). 1.22 The Council has therefore used the guidance provided within the NPPF and in the National Planning Practice Guidance to define the strategic policies in the South Cambridgeshire Local Plan. Appendix D includes a list of the identified strategic policies to provide clarity for neighbourhood plan
Chapter 2	· Cratic Ct		purposes.'
SC3	: Spatial St 15	rategy Paragraph 2.11	Amend paragraph 2.11 to read:
			'2.11 The local authorities in the Cambridge Sub Region Housing Market Area have been working together for some time on a range of planning and housing issues and have prepared a joint SHMA, which was updated to inform the new Local Plans being prepared by Councils in the area. The <u>Cambridge Sub Region SHMA 2012</u> identifies the objectively assessed need for housing in South Cambridgeshire and all other districts in the Cambridge Sub Region housing market area for the period 2011-2031 (Chapter 12). The SHMA considers jobs forecasts as a key part of the analysis of the overall number of homes required to meet the development needs of the area for the period 2011 to 2031. It identifies the objectively assessed need for 22,000 additional jobs and 19,000 new homes in South Cambridgeshire. <u>Additional independent</u> <u>technical evidence was prepared in 2015 to further consider need for new housing taking</u> <u>account of national guidance published after the plans were prepared. This identified the full Objectively Assessed Need for South Cambridgeshire as 19,337 homes. This has been rounded to 19,500 in the housing target for the plan period.'</u>
SC4	15	After paragraph 2.12	Add new paragraph 2.12a: '2.12a A Memorandum of Understanding was
			also agreed between Cambridge City Council and South Cambridgeshire District Council in

Mod. No.	Local Plan Page	Policy / Paragraph	Proposed Modification
			September 2014, which agrees that the housing trajectories for Cambridge and South Cambridgeshire, as updated each year in the Annual Monitoring Report, will be considered together for the purposes of phasing of housing delivery, including for calculating 5-year housing land supply in development management decisions that concern housing development.'
SC5	18	Add new paragraph to paragraph 2.17, 3rd bullet point	Paragraph 2.17, 3rd bullet point: add new fifth paragraph: 'In response to issues raised by the Inspectors during the Local Plan Examination, the Councils commissioned a new independent Inner Green Belt Review in 2015. This also concluded that beyond those locations already identified in the submission Local Plans it is unlikely that any development could be accommodated without substantial harm to Green Belt purposes (in most locations around the edge of the City). Additional work was carried to consider sites on the edge of Cambridge on an equal basis with other sites, through transport modelling and Sustainability Appraisal. Work was also undertaken on an updated Infrastructure Delivery Study and Viability Report with a Development Strategy document that drew together the findings of all the additional work. The Development Strategy Update and the Joint Sustainability Appraisal Addendum set out how the issue of Green Belt was considered through the plan making process, meeting the requirements of paragraphs 84 and 85 of the NPPF to consider the sustainability impacts of developing outside the Green Belt compared with removing land from the Green Belt for development. This work confirmed the approach to the development strategy. Further work was also undertaken to demonstrate that the transport measures necessary to support sustainabile new settlements are capable of being delivered. The Greater Cambridge City Deal (now known as Greater Cambridge Partnership) provided a position statement in March 2016 that confirms the City Deal partners are wholly committed to delivery of the infrastructure programme for the benefit of existing and future residents and businesses through the provision of an enhanced transport network that provides good quality connectivity between homes and jobs, including supporting and securing new development provided for in the Local Plans

	Plan Page	Paragraph	Proposed Modification
			through the delivery of key infrastructure schemes.'
SC6	19	Add new bullet point to paragraph 2.17, 5th bullet	Paragraph 2.17, fifth bullet: add a new final fifth sub bullet point: <u>'The Joint Strategic Transport and Spatial</u> <u>Planning Group (JST&SPG) considered the</u> <u>additional evidence prepared in 2015, and</u> <u>confirmed the approach.'</u>
SC7	20	Paragraph 2.21 (table)	Amend the headings and figures in table at paragraph 2.21, and add source. <i>Refer to table at the end of this schedule.</i>
SC8	20	Paragraph 2.22 (table)	Amend the headings and figures in table at paragraph 2.22, and add source. Refer to table at the end of this schedule.
SC9	23	Policy S/4: Cambridge Green Belt	Add to the end of Policy S/4: <u>'New development in the Green Belt will only be</u> <u>approved in accordance with Green Belt policy in</u> <u>the National Planning Policy Framework.'</u>
SC10 SC11	24	Paragraph 2.32	Amend paragraph 2.32 as follows and separate out the last sentence into a new paragraph 2.32a: 3.32 The latest Inner Green Belt work <u>Review</u> <u>2012</u> , undertaken jointly with Cambridge City Council, examined the Green Belt in detail and found a number of small areas on the edge of Cambridge that are not considered of long term importance to Green Belt purposes. Given the level of need for homes and jobs, it is considered that exceptional circumstances exist to justify their release. These comprise a site between Huntingdon Road and Histon Road as an extension to the housing allocation carried forward from the Local Development Framework (Policy SS/2) and a site on Fulbourn Road as an extension to the Peterhouse Technology Park (Policy E/2). <u>The independent</u> <u>Inner Green Belt Review 2015 for both Councils</u> <u>reached similar conclusions about the</u> <u>importance of land on the edge of Cambridge for</u> <u>Cambridge Green Belt purposes.</u> <u>2.32a</u> In addition, land is released from the Green Belt at Sawston, Impington and Comberton (Policy H/1) to meet the overall need for housing and to provide a flexible and responsive package of sites that will best meet identified needs. Delete paragraph 2.33:

Mod. No.	Local Plan Page	Policy / Paragraph	Proposed Modification
			⁴ 2.33 The Green Belt has also been extended to provide countryside separation between Waterbeach village and the proposed new settlement north of the village based on Waterbeach Barracks and airfield site. The NPPF allows for additional areas of Green Belt to be established if there is a significant change in circumstances, such as the creation of a new settlement. This area will be important for maintaining the village character of Waterbeach, and warrants the level of protection afforded by the Green Belt in order that it remains open. ²
SC12	25	Policy S/5 Provision of New Jobs and	Amend criterion b of Policy S/5 to read: 'b19,000 19,500 new homes, including affordable
SC13	25	Homes Paragraph 2.34	housing and 85 Gypsy & Traveller pitches. Amend paragraph 2.34 to read:
			^{(2.34} The Cambridge Sub Region Strategic Housing Market Assessment 2012 (SHMA) identifies the objectively assessed took an integrated approach to the identification of the need for additional jobs and homes in South Cambridgeshire over the plan period. Additional assessment of Objectively Assessed Need was carried out in 2015 to take account of national planning guidance published after the submission of the Local Plan to consider issues around the latest national household projections, market signals and affordable housing. ⁽
SC14	25	Paragraph 2.37	Amend paragraph 2.37 to read: '2.37 The SHMA, It identifies a need for 19,000 new homes and 22,000 jobs in South Cambridgeshire by 2031. This takes account of natural change in the existing population, including demographic changes such as an ageing population, having regard to the latest information available, including the Census 2011. It also takes account of forecast migration to South Cambridgeshire to support growth in the local economy. Should the economy perform less well than forecast then a revision to the Local Plan for a corresponding reduction in the number of new homes may be necessary. The SHMA It provides a balance between jobs and homes across the HMA and confirms that there is no additional outstanding backlog arising from the Local Development Framework.'
SC15	26	After paragraph	Add a new paragraph 2.37a:

Mod.	Local	Policy /	Proposed Modification
No.	Plan	Paragraph	
	Page		
		2.37	<u>'2.37a The Objectively Assessed Need: Further</u> <u>Evidence published in November 2015 takes</u> <u>account of national guidance published after the</u> <u>submission of the Local Plan, the CLG 2012</u> <u>national household projections, market signals</u> <u>and affordable need. Compared with the SHMA</u> <u>methodology with its integrated approach to</u> <u>jobs and homes it is slightly higher. It identifies</u> <u>a need for 19,337 new homes in South</u> <u>Cambridgeshire by 2031. The higher of the two</u> <u>figures is taken to represent the full objectively</u> <u>assessed need for South Cambridgeshire and in</u> <u>the interests of positive planning has been</u> rounded to 19,500 for the purposes of the plan
			requirement.'
SC16	26	Paragraph 2.38	Amend paragraph 2.38 to read:
			'2.38 The SHMA includes consideration of need for affordable housing. Policy H/3 Policy H/9 in Chapter 7: Delivering High Quality Homes requires the provision of affordable housing to respond to an identified high level of need. The Gypsy and Travellers Accommodation Needs Assessment 2016 identifies an no unmet objectively assessed need for 85 pitches to meet the needs of Gypsies and Travellers for the period 2011 2016 to 2031. It identifies a need for 11 plots for Travelling Showpeople. Policies in the High Quality Homes chapter provide more detail on how the needs of this these groups will be met.'
SC17	26	Paragraph 2.39	Amend paragraph 2.39 to read: 'Over the plan period, the figure of 19,000 19,500 new homes implies an average delivery rate of 950 975 homes per year. While less than the Core Strategy 2007 annualised average of 1,176 homes, for comparison over the period 2001 to 2011 a total of 7,663 homes were built at an average of 766 homes per year and the Local Plan therefore represents a consistent step change in housing delivery over a lengthy period. <u>The phasing of</u> housing delivery is dealt with in Policy S/12.'
SC18	26	Paragraph 2.40	Amend paragraph 2.40 to read: '2.40 Taking account of all forms of housing supply, comprising: completions in 2011- <u>1512 (</u> the first <u>four</u> year <u>s</u> of the plan period) of 696 <u>2,735</u> homes; supply of housing on the major sites <u>existing allocations</u> <u>in adopted plans (including those with planning</u> <u>permission)</u> expected by 2031 of 11,113 <u>8,771</u>

Mod. No.	Local Plan Page	Policy / Paragraph	Proposed Modification
			homes; and commitments on smaller rural sites with planning permission or allocated for 2,220 homes unallocated sites with planning permission of 1,179 homes; and the Council's forecast windfall allowance of 2,450 homes, in 2012 2015 the Council had a supply of 14,000 15,135 homes towards the 19,000 19,500 home target requirement. This required sufficient new land to be identified to deliver a further 5,000 4,365 new homes in the district between 2011 and 2031.'
SC19	27	Policy S/6: The Development Strategy to 2031	 Amend part 3 of Policy S/6 to read: '3. The following 3 new strategic scale allocations are proposed for housing-led development with associated employment and supporting services and facilities to meet the majority of the additional development needs to 2031 and beyond: d. A new town north of Waterbeach for 8,000 to 9,000 homes, 1,400 of which by 2031; e. A new village based on Bourn Airfield for 3,500 homes 1,700 of which by 2031; f. A major expansion of Cambourne for a fourth linked village of 1,200 homes, all of which by 2031.'
SC20 a/b/c	29	Figure 2: Key Diagram for Cambridge and South Cambridgeshire	 Amend Figure 2 as follows: SC20a - Add the allocation of a new employment site at Cambridge Biomedical Campus (Policy E/1B) in modification in SC- MM184. SC20b - Amend notification on key to change Proposed Science Park Station to read <u>Cambridge North Railway Station</u> SC20c - Change the boundary of the proposed housing allocation north of Cherry Hinton (Policy SS/3 1b).
SC21	30	Paragraph 2.44	Amend paragraph 2.44 to read: '2.44 Cambridge City Council and South Cambridgeshire District Council jointly reached the view on the extent of change on the edge of Cambridge where only revisions to the inner Green Belt boundary are proposed in the Local Plans including a change to the boundary of the site between Huntingdon Road and Histon Road in South Cambridgeshire for housing that would not increase the overall number of homes currently planned but instead provide more room to ensure a

Mod. No.	Local Plan Page	Policy / Paragraph	Proposed Modification
			high quality development (see Chapter 3 Strategic Sites, Policy SS/2), and an employment allocation <u>s</u> for the expansion of Cambridge Biomedical <u>Campus, and</u> south of Fulbourn Road as an extension to Peterhouse Technology Park (see Chapter 8 Promoting a Strong and Competitive Economy, Policy Policies E/1B and E/2).'
SC22	30	Paragraph 2.45	Amend paragraph 2.45 to read: '2.45 Two new settlements – a new town north of Waterbeach and a new village at Bourn Airfield - and a major village expansion at Cambourne will provide the majority of the additional housing required by 2031. The preference to allocate all three strategic sites was influenced by the long lead in times for new settlements which will therefore come forward later in the plan period and continue developing beyond 2031. Without including a major expansion of Cambourne, a significant amount of development would be required at villages and would result in the
			sort of dispersed development strategy confirmed as being unsustainable. In January 2017 the Council resolved to grant planning permission for a mixed use development including 2,350 homes at Cambourne West. The timing of development at Bourn Airfield new village has regard to the longer lead in times for the development of new settlements and so that the remainder of Cambourne is well progressed before any development starts at Bourn Airfield. This will also help provide additional flexibility and ensure a continuous supply of house building land. The new strategic sites will provide 4,370 homes in the plan period. Waterbeach not starting until towards the end of the plan period has the benefit of ensuring that delivery at Northstowe will be well established before another new town development begins, with about half the town having been built by the time
SC23	31	Policy S/7: Development Frameworks	 Waterbeach starts delivering.' Amend parts 1 and 2 of Policy S/7 to read: '1. Development and redevelopment of unallocated land and buildings within development frameworks (as shown on the Policies Map) will be permitted provided that: 2. Outside development frameworks, only allocations within Neighbourhood Plans that have come into force and development for agriculture, horticulture, forestrywill be permitted.'

Mod. No.	Local Plan Page	Policy / Paragraph	Proposed Modification
			Note: criteria a, b and c to part 1 are unchanged.
SC24	32	After Paragraph 2.51	Add new paragraph 2.51a: <u>'2.51a A local community preparing a</u> <u>neighbourhood plan may wish to make</u> <u>allocations for community led proposals in a</u> <u>neighbourhood plan that lie outside of the</u> <u>development framework of a village. As such are</u> <u>parish-led proposals the Council is supportive of</u> <u>such developments where they have received</u> <u>community support which means that the</u>
			proposals is capable of being included in a neighbourhood plan.'
SC26	33	After paragraph 2.54	Add new paragraph 2.54a: <u>'2.54a For the purposes of village classification</u> <u>and related Local Plan policies, part of</u> <u>Pampisford parish west of London Road on the</u> <u>southern end of Sawston will be treated as if part</u> <u>of the Rural Centre of Sawston. It is therefore</u> <u>included within the Sawston development</u> <u>framework boundary and shown on the Sawston</u> <u>Inset of the Policies Map. It is shown as an area</u> <u>covered by another map on the Pampisford Inset</u> <u>of the Policies Map. It remains part of Pampisford</u> <u>parish.'</u>
SC27	35	Policy S/11: Infill Villages	Include ' <u>Streetly End'</u> in the list of Infill Villages in Policy S/11 part 1.
SC28	36	Policy S/12: Phasing, Delivery and Monitoring	 Amend parts 1 and 2 of Policy S/12 to read: '1. The Local Plan aims to achieve a continuous high level of housing production throughout the plan period to support predicted and actual jobs growth. The housing trajectories for Cambridge and South Cambridgeshire, as updated each year in the Annual Monitoring Report, will be considered together for the purposes of phasing of housing delivery, including for calculating 5-year housing land supply in development management decisions that concern housing development. Five-year housing land supply will be calculated using the Liverpool Method and a buffer of 20%. Housing sites are not deliberately phased. with the exception of: a. New town at Waterbeach Barracks – to start delivering housing in 2026, unless otherwise determined through a review of the Local Plan; b. New village at Bourn Airfield – to not start

Mod. No.	Local Plan Page	Policy / Paragraph	Proposed Modification
			delivering housing before 2022, unless an undersupply of housing earlier in the plan period is demonstrated such that it needs to come forward earlier, including to provide an adequate 5 year housing land supply.
			2. The Council will provide a 5% buffer as part of its 5-year housing land supply, met mainly through windfalls.'
			Insert two additional criteria into the list of triggers included in part 3 of the policy:
			'h. Review Development Management processes; i. Consider undertaking co-operation with other local authorities, including through duty to co-operate.'
SC29	36	Paragraph 2.60	Amend paragraph 2.60 to read: '2.60 An important aspect of the Local Plan is to ensure that there will be a continuous supply of suitable, available and deliverable housing land to meet housing needs over the whole of the plan period. The allocations in the Plan have been made with the aim of ensuring a flexible and continuous supply of housing. To this end, the Council does not propose to phase the timing of housing development <u>except in two important cases:</u> 1. New town at Waterbeach Barracks – It is not expected that the new town will be able to deliver housing until towards the end of the plan period. This takes account of considerable experience in delivering new settlements in the district (Bar Hill, Cambourne and Northstowe). The Plan therefore takes a realistic view of delivery of a new town which is partly about the development needs in the plan period to 2031 but allocation is also about development needs in the period beyond and the recognition that given the long lead in time that, like Northstowe, if a new town is to form part of the long term development strategy, a decision to allocate needs to be made in this Local Plan. In reaching this view, the Council has allocated significant major sites elsewhere to provide for needs in the most sustainable way. Therefore to ensure a continuous supply of house building land, it would not be appropriate for Waterbeach to come forward significantly earlier than envisaged in the housing trajectory and more

Mod. No.	Local Plan Page	Policy / Paragraph	Proposed Modification
			significantly, to avoid competition with delivery at Northstowe and Bourn Airfield with negative impacts on those other developments. Therefore, Waterbeach is phased to start delivering housing in 2026 and any earlier provision can only take place through a review of the Local Plan.
			2. New village at Bourn Airfield – Given the expected level of delivery at Waterbeach new town, the new village at Bourn Airfield is also required to deliver housing in the plan period to ensure a sustainable pattern of development and not require significant levels of housing in a distributed pattern across existing villages. However, to provide flexibility and not to rely solely on major developments given their lead in times and greater vulnerability to slow down in adverse economic conditions, based on recent experience, the Council sees a need to allocate some development in existing villages. The start of development at Bourn Airfield should not start delivering housing until 2022 as part of a flexible package of sites and to ensure a continuous supply of house building land. However, if there were delay in delivery in other major sites, the Plan allows for Bourn Airfield to come forward earlier. ²
SC30	37	Paragraph 2.61	Amend paragraph 2.61 to read: '2.61 The South Cambridgeshire Housing Trajectory set out in Figure 3 included and updated each year in the Annual Monitoring Report illustrates the expected rate and phasing of delivery of new homes. It demonstrates how the objectively assessed need for an additional 19,000 19,500 homes between 2011 and 2031 could be achieved. This represents an average of 950 975 homes a year but the delivery of homes will vary over the plan period responding to individual site circumstances and changes in the national economy. As outlined in paragraph 2.12a, the Councils have agreed that the housing trajectories for both areas be considered together for the purposes of housing delivery, including calculation of 5-year housing land supply in development management decisions that concern housing development. This is consistent with the development sequence and spatial development strategy for Cambridge and South Cambridgeshire, and the phasing of housing delivery reflecting that strategy. As such, sites at the top of the development sequence in and on the edge of the

Mod. No.	Local Plan	Policy /	Proposed Modification
NO.	Plan Page	Paragraph	
			urban area of Cambridge will deliver in the early and middle part of the plan period. Delivery in South Cambridgeshire will be greater in the middle and latter parts of the plan period, in particular as the fringe sites build out from the edge of Cambridge and move across the administrative boundary into South Cambridgeshire and as the new settlements come forward. There will also be some housing in larger villages early in the plan period. All dwelling figures in the trajectory are net additional dwellings (i.e. completed dwellings minus losses of dwellings). The trajectory relies trajectories rely on information about sites which have the potential to deliver dwellings over the next 15 years and beyond, taken from the Strategic Housing Land Availability Assessment and work on Local Plan
SC31	31	Paragraph 2.63	Amend paragraph 2.63 to read:
			2.63 The Council <u>s has have</u> a record of providing significant levels of housing and has have a significant level of identified housing supply. The Council has also continued to maintain up to date development plans. The development strategy in the Local Development Framework 1999-2016 was always expected to deliver fewer than the annualised average number of homes in the first part of its plan period, with higher than the annualised figure in the later years once the major developments come forward, taking account of their longer lead-in periods. The development strategy for Cambridge and South Cambridgeshire has been carried forward from previous plans, and includes two further new settlements. That was beginning to occur when the recession hit in 2008 and progress on the major sites stalled temporarily. The severe slow down in the house building industry had the effect that in recent years the Council has not had could not demonstrate a 5 year land supply against the Core Strategy 2007 target, particularly impacted by the reducing amount of the plan period to 2016 remaining. Under these circumstances the appropriate methodology for calculating five year housing land supply across the two authorities has been confirmed as being the Liverpool methodology. Council considers that the normal 5% buffer is the appropriate buffer is 20%.'

Mod. No.	Local Plan Page	Policy / Paragraph	Proposed Modification
SC32	38	Paragraph 2.64	Replace paragraph 2.64 with:
			2.64 Appendix Aa sets out the methodology for
			establishing housing land supply using this
			approach. The appendix also includes details of
			the housing land supply position at November
			2017. This shows that the Councils both
			individually and jointly demonstrate a five year
			housing land supply based on the housing
			requirement included in the local plans, and that
			this is anticipated to continue for the remainder
			of the plan period. The housing supply data will
			be updated annually and published in the Annual
0000	20	Deve events 0.05	Monitoring Report.'
SC33	38	Paragraph 2.65	Amend paragraph 2.65 to read:
			2.65 The plan will provide sufficient flexibility in the
			range, size, type and location of housing allocations
			to enable a 5-year land supply to be maintained. The
			Council has fully allocated its housing requirement and has not relied on windfall sites
			even though it is confident that there will be a
			continuing supply of housing on such sites.
			Monitoring since 1999 shows that over a period of
			five years that South Cambridgeshire averages
			some 208 homes a year from windfall
SC34	38	Paragraph 2.66	developments.' Amend paragraph 2.66 to read:
5034	50	Falagraph 2.00	
			2.66 The Council has included a good degree of
			flexibility in the Local Plan capable of responding to rapid change, with a number of sites that could be
			brought forward in the plan period if needed.
			including the new village at Bourn Airfield, and
			also has significant supply through windfalls to help
			make up any shortfall if that were to occur at any
SC35	39	Figuro 2:	point during the plan period.' Delete Figure 3: Housing Trajectory
3035	39	Figure 3: Housing	
		Trajectory	Refer to figure at the end of this schedule.
SC36	40	Paragraph 2.67	Delete paragraph 2.67:
			above the annualised average is anticipated for
			the early years of the Plan that more than
			compensate for delivery below the annualised
			average in the middle years. Any slippage in the early years provision would smooth out the
			overall rate of delivery. This is without including
			any allowance for windfalls, which provide

Mod. No.	Local Plan Page	Policy / Paragraph	Proposed Modification
			greater reassurance that delivery rates will be achieved.
SC37	40	Paragraph 2.69	Delete final sentence of paragraph 2.69: <u> 'A set of indicators has been developed</u>
			specifically for monitoring the Local Plan; these are set out in Figure 4.
SC38	40	After Paragraph 2.69	Add a new paragraph 2.69a:
			<u>'2.69a A set of indicators has been developed</u> <u>specifically for monitoring the Local Plan; these</u> <u>are set out in Appendix E. For each indicator, the</u> <u>relevant policy or policies (if appropriate) that the</u> <u>indicator is monitoring are recorded, a target is</u> <u>set to allow progress to be measured, and</u> <u>triggers and actions are detailed to show what</u> <u>will be done if the target is not being met. Some</u> <u>indicators included in Appendix E are not</u> <u>directly related to the specific requirements of</u> <u>policies in the Local Plan; however annual</u> <u>collection of data is important against these</u> <u>policy issues to create an evidence base to</u> <u>inform a review of the Local Plan. These</u> <u>contextual indicators do not include triggers and</u> <u>actions, and instead specify that data will be</u>
SC39	40	After Paragraph 2.70	collected for monitoring purposes only' Add a new paragraph 2.70a:
			^{(2.70a As part of the City Deal agreement, the partners committed to "the delivery of an additional 1,000 new homes on rural exception sites" in addition to "the acceleration of delivery of 33,480 homes by 2031". The Cambridge and South Cambridgeshire Local Plans set a requirement of 33,500 homes for Greater Cambridge, only once delivery exceeds the level needed to meet the Local Plans requirements can any eligible homes be counted towards the 1,000 additional home City Deal commitment. On 1 September 2016 the Greater Cambridge City Deal Board agreed that eligible homes to be counted towards the commitment should be identified as "all affordable homes (as defined by the National Planning Policy Framework) constructed on rural exception sites, and on sites not allocated for development in the local plans and outside of a defined settlement boundary". Eligible homes will be reported to Government as part of the City Deal process and monitored through the Council's Annual Monitoring Report."}

Mod. No.	Local Plan	Policy / Paragraph	Proposed Modification
	Page		
SC40	40	Figure 4: Monitoring Indicators	Delete Figure 4 and replace with new Appendix E: Monitoring Indicators. Refer to Figure 4 and Appendix E at the end of this schedule
SC41	42	After proposed paragraph 2.70a	 schedule. Add new Policy S/13 and new supporting text (paragraphs 2.70b and 2.70c) after proposed paragraph 2.70a as follows: 'Policy S/13: Review of the Local Plan The Council will undertake an early review of the Local Plan to commence before the end of 2019 and with submission to the Secretary of State for examination anticipated by the end of Summer 2022. The new Local Plan will be prepared jointly by Cambridge and South Cambridgeshire Councils for their combined districts (Greater Cambridge). Specific matters to be addressed by the review include the following: a. an updated assessment of housing needs. b. the progress being made towards implementation of the spatial strategy for Greater Cambridge, in particular the new settlements at Waterbeach and Bourn Airfield. c. working with the local housing authority, consideration of the implications of an assessment, required by the Housing Act 1985, as amended by the Housing Act 1985, as amended by the Housing Act 1985, as amended by the Housing Act 1985, as an be stationed. 2.70b Through the Greater Cambridge City Deal the Councils committed to an early review of their local plans beginning in 2019. This was in order to establish what impact the anticipated changed infrastructure landscape and economic growth in the area might have on housing need and other aspects of spatial and transport planning. In addition during the public examination hearings into the Local Plan a number of issues were highlighted for specific attention in the next review of the Local Plans. These relate to the assessment of housing needs, progress in delivering the development strategy and in particular the new settlements, and provision to meet the requirements of
			strategy and in particular the new settlements, and provision to meet the requirements of caravan dwellers. Policy S/13 accordingly
			requires that the next full review of the Local

Mod. No.	Local Plan Page	Policy / Paragraph	Proposed Modification
			Plan should start in 2019 with submission for examination anticipated by the end of Summer 2022.
			2.70c Furthermore, a non-statutory spatial plan is being prepared for the Cambridgeshire and Peterborough Combined Authority. It is expected that, although non-statutory, the spatial plan will provide a strategy for the wider area that will inform the form and content of the joint local plan and should therefore precede its preparation.'
Chapter 3	: Strategic	Sites	
SC42	49	Policy SS/2 Land between Huntingdon Road and Histon Road	Amend criterion 2b. of Policy SS/2 to read: 'b. Design Guides / Design Codes for the each phase of development will be required <u>to be</u> <u>submitted and approved before the granting of</u> the first reserved matters consent, as part of
		D. 11. 00/2	the first reserved matters consent, as part of applications for the grant of approval for reserved matters to ensure a high quality development.
SC43	49	Policy SS/2 Land between Huntingdon Road and Histon Road	Amend part 4 of Policy SS/2 to read: '4. Approximately 1,000 dwellings will be provided in South Cambridgeshire, t The final number <u>of homes</u> <u>may be higher or lower than the indicative</u> <u>capacity, and will</u> to be informed by a design-led assessment with a good mix of house types, sizes and tenures (including affordable housing) attractive to, and meeting the needs of, all ages and sectors of society including those with disabilities.'
SC44	50	Policy SS/2 Land between Huntingdon Road and Histon Road	Amend part 5 of Policy SS/2 to read: '5. The development will provide for an appropriate level and type of services, facilities and infrastructure to meet the day to day needs of the development wither on site or elsewhere in North West Cambridge (within or outside the district), including a secondary school, primary school, local shopping and community facilities. Provision will be through innovative means, including opportunities for joint provision and co-location to provide services which best meet people's needs, are accessible to all and which are cost effective to service and facility providers. <u>Some provision has already been</u> planned within the local centre of the adjoining development in Cambridge including a health centre and supermarket. Provision of other facilities to meet the needs of development in South Cambridgeshire will either need to be

Mod. No.	Local Plan Page	Policy / Paragraph	Proposed Modification
			made on-site or via contributions for off-site provision.provision.Provision for outdoor sports facilities, provision for teenagers and children, and informal open space, and allotments will be made in accordance with Policies SC/7 and SC/8. If the most appropriate location for provision in accordance with the Masterplan for the site are found to lie in the adjoining development in Cambridge City, e.g. in the proposed local centre, the planning obligation will include a requirement for contributions to the provision of offsite services and facilities.'
SC45	50	Policy SS/2 Land between Huntingdon Road and Histon Road	 Amend part 6 of Policy SS/2 to read: '6. Development and transport systems will be planned in order to integrate with adjoining development in Cambridge City, to reduce the need to travel and to maximise the use of sustainable transport modes, so as to achieve a modal share of no more than 40% of trips by car (excluding passengers). This will include the provision of car clubs, employee travel plans, residential travel planning, and other similar measures which could include car clubs.'
SC46	51	Policy SS/2 Land between Huntingdon Road and Histon Road	Amend part 10 of Policy SS/2 to read: '10. The development will be highly accessible and permeable to all its residents on foot, by cycle and High Quality Public Transport (HQPT), to support non car modes of travel, recreation and health. HQPT will be provided to serve the development, including segregated bus priority through the development, which will include segregation if required, linking effectively with the route through the adjoining development in Cambridge City and into the wider bus network. There will be a network of strong internal and external cycle and pedestrian footpath links to neighbouring parts of the urban and rural areas.'
SC47	51	Policy SS/2 Land between Huntingdon Road and Histon Road	Amend part 11 of Policy SS/2 to read: '11. A Countryside Enhancement Strategy for the land between Huntingdon Road, Cambridge Road / Histon Road and the A14 retained in the Green Belt will be prepared and implemented to protect existing and provide new landscape, biodiversity and public access enhancements, including hedgerow management and enhancement, measures to protect and enhance wildlife habitats, and new footpaths, cycleways and bridleways including access via an <u>the existing</u> A14 overbridge to

Mod. No.	Local Plan Page	Policy / Paragraph	Proposed Modification
			planned routes north of the A14 to connect to the wider public rights of way. Developers will be required to retain appropriate existing features of ecological interest.'
SC48	51	Policy SS/2 Land between Huntingdon Road and Histon Road	Amend the wording of the part 12 sub-title from 'Surface Water Drainage' to 'Drainage'.
SC49	52	Policy SS/2 Land between Huntingdon Road and Histon Road	Amend part 13 of Policy SS/2 to read: '13. Noise and air quality assessments will be required as part of any planning application. If necessary, development will be subject to measures, which may include planning conditions and / or planning obligations, a landscaped buffer, and layout and design measures, to mitigate the effects of air pollution and noise caused by traffic using the A14 north of the site and Histon Road east of the site. Noise attenuation fencing will <u>only not</u> be permitted <u>exceptionally where due to the location of</u> <u>watercourses_it is demonstrated that landscape</u> <u>bunds are impractical or inappropriate. The</u> <u>length of such fencing will be minimised. Where</u> <u>noise attenuation fencing is permitted, any</u> <u>potential for reflected noise shall be minimised</u> <u>through the use of noise absorptive materials or</u> <u>other surface finishes to the fencing, to ensure</u> <u>no unacceptable adverse impact on nearby</u> <u>communities.</u> The impacts of development on air quality objectives and the designated Air Quality Management Area (AQMA), and the anticipated effects of the A14 Improvements on the nature and extent of the AQMA should also be taken into account. A site based Low Emission Strategy will also be required (see Policy SC/13). Residential development must be outside AQMA. Land within the AQMA can be used to provide noise bunds, water management facilities and open space uses for the wider development.'
SC50	53	Paragraph 3.12	 for the wider development. Amend paragraph 3.12 to read: '3.12 The site is identified for approximately 1,000 dwellings and associated development, which lies in the Parish of Impington (with the adjoining countryside to the west lying in the Parish of Girton). The site and adjoining land will provide the infrastructure needed to deliver and serve the urban extension as a whole. The notional capacity of <u>1,000</u> dwellings is a robust estimate of capacity for the purposes of plan making. The number of

Mod. No.	Local Plan Page	Policy / Paragraph	Proposed Modification
	i aye		dwellings will be determined by a design led approach to deliver the original Darwin Green 2
			site has been reduced from approximately 1,100 to 900 dwellings in light of concerns that the higher figure could result in densities that are
			too high and not compatible with achieving a high quality development on this edge of Cambridge,
			and to ensure that a higher figure is not relied on
			in land supply terms than is eventually delivered.
			The additional part of the site added through this
			Local Plan is has capacity for approximately 100 further dwellings outside of the AQMA, and is
			subject to ensuring sufficient space between the
			development and the A14 for a noise bund,
			preserving important landscape features and all
			water management features necessary to serve all parts of the Darwin Green development.'
SC51	53	Paragraph 3.14	Amend paragraph 3.14 to read:
			'3.14 This rural area provides an opportunity for
			Green Belt enhancement and a Countryside Enhancement Strategy will be required to
			demonstrate how landscape and biodiversity
			enhancements will be achieved in the area as far
			north as the A14 trunk road to help enhance the
			quality of the setting of Cambridge and mitigate the
			impact of development. It will also set out improved countryside access to provide for informal recreation
			to serve both the development proposed in the City
			and existing development in this sector of
			Cambridge. This should include a replacement
			facility for the <u>There is a current</u> public footpath through open countryside along the administrative
			boundary between Darwin Green 1 and Darwin
			Green 2. This route that will be incorporated into
			the development. New routes for Non-Motorised
			Users will be delivered in the countryside between the site and the A14, as well as
			pedestrian <u><i>I</i> cycle</u> use of the A14 overbridge.'
SC52	53	Paragraph 3.16	Amend paragraph 3.16 to read:
			'3.16 The development will help meet the high level of housing need in the district. This requires
			balancing the need to make best use of land with
			creating a high quality urban extension to
			Cambridge. The final number of dwellings will be
			determined through a design-led approach and the required Masterplan and Design Guides / Codes
			and the capacity of approximately 1,000 is a notional
			capacity to be finalised through the planning
			application process. A range of house types, sizes

Mod. No.	Local Plan Page	Policy / Paragraph	Proposed Modification
	1		and mix will also be important in ensuring a balanced community.
SC53	54	Paragraph 3.17	Amend paragraph 3.17 to read:
			'3.17-Providing substantially more affordable housing in and close to Cambridge is fundamental to the growth area strategy for the Cambridge Sub Region. This is necessary to sustain the growth of the local economy and to
			ensure that local people are not priced out of the
			housing market by economic success. The
			strategic developments are the key to addressing the affordable housing requirements of the area.'
SC54	54	Paragraph 3.18	Amend Paragraph 3.18 to read:
SC55	55	Policy SS/3:	'3.18 All necessary community services and facilities will be provided by the development, either onsite or through contributions to off- site provision secured through a planning obligation, for example <u>through</u> <u>provision of new facilities or enhancement of</u> <u>existing facilities in the wider North West</u> <u>Cambridge Quadrant</u> in the local centre <u>proposed in the adjoining development in</u> <u>Cambridge City if masterplanning determines</u> <u>this is most appropriate and deliverable</u> . Open space provision will also provide opportunities for enhanced nature conservation value, and will enable quiet enjoyment of the natural environment.'
SC55	55	Policy SS/3: Cambridge East	Amend Policy SS/3 and supporting text to read: 'Policy SS/3: Cambridge East 1. Land at Cambridge East, including Cambridge Airport, shown on the Policies Map, is safeguarded for longer term development beyond 2031. Development on safeguarded land will only occur once flying activities cease and following a review of the Cambridge East Area Action Plan (AAP). Land north of Newmarket Road and land north of Cherry Hinton (to be developed in conjunction with adjoining land in Cambridge), are allocated for residential development within the plan period. Proposals for residential development on these sites, as shown on the Policies Map, will only be supported if: a. It can be shown that any environmental and health impacts (including noise) from the airport can be acceptably mitigated for residents; and b. Due consideration has been given to safeguarding the appropriate future development

Mod. No.	Local Plan Page	Policy / Paragraph	Proposed Modification
			of the wider site. c. There would not be a safety risk from the continued authorised use of Cambridge Airport.
			2. It is anticipated that land north of Newmarket Road will deliver approximately 1,200 dwellings. Land north of Cherry Hinton will deliver approximately 110 dwellings in South Cambridgeshire.
			3. This policy replaces Policies CE/3 and CE/35 of the Cambridge East AAP. All other policies in the Cambridge East AAP are retained.
			 Land at Cambridge East is allocated for development as shown on the Policies Map: a. Land north of Newmarket Road will deliver approximately 1,300 dwellings during the plan period. b. Land north of Cherry Hinton will deliver approximately 420 dwellings during the plan period (it adjoins land allocated in Policy 12 of the Cambridge Local Plan for 780 dwellings).
			 Proposals for residential development on sites a) and b), as shown on the Policies Map, will only be supported if: c. acceptable mitigation of environmental and health impacts (including noise) from the airport can be provided; and d. a masterplan is submitted for the development of site SS/3 (1b) and adjoining land in Cambridge (site R47) which safeguards the appropriate future development of the wider safeguarded land; and e. the continued authorised use of Cambridge Airport does not pose a safety risk.
			3. Residential development on site SS/3 (1b) as shown on the Policies Map, together with adjoining land in Cambridge (site R47), will make provision for a primary and secondary school, a local centre with community hub, open space and a spine road connecting Coldham's Lane with Cherry Hinton Road. Vehicular access to the site will only be permitted via the new spine road, unless needed for emergency access.
			4. The rest of the Cambridge East site is

Mod. No.	Local Plan Page	Policy / Paragraph	Proposed Modification
			safeguarded for longer term development beyond 2031. Development on safeguarded land will only occur once the site becomes available and following a review both of this Plan and of the Cambridge East Area Action Plan.
			5. This policy replaces Policies CE/3 and CE/35 of the Cambridge East AAP. All other policies in the Cambridge East AAP are retained.
			3.24 Land at Cambridge East was taken out of the Green Belt through the Cambridge Local Plan 2006 and Cambridge East Area Action Plan (AAP) 2008 for the development of a major new urban extension. This was dependent on the relocation of current activities at the airport. Marshall had been actively looking into relocation options for the airport activities since 2006. In 2010, they announced that they did not have a deliverable relocation option and that they intended to remain at Cambridge Airport for the foreseeable future.
			3.25 In reviewing the future options for this large site, Cambridge City Council and South Cambridgeshire District Council have concluded that it is appropriate that this <u>the</u> site <u>allocated in the AAP</u> remain out of the Green Belt and be safeguarded as a strategic reserve of land to be developed at a later date. The corridor of Green Belt running from Coldham's Common to Teversham will remain as Green Belt. Policies in the existing Cambridge East AAP will remain other than Policies CE/3 and CE/35.
			3.26 This policy replaces both policies CE/3 and CE/35. This policy safeguards the main airport site for longer-term development needs beyond 2031. Were circumstances to change, a review of this policy and the Cambridge East AAP could examine the consequences of the change.
			3.27 There is potential for residential development for a number of parcels of land There is an opportunity during the plan period to deliver residential development on parts of <u>Cambridge East</u> while the airport remains on the site. <u>A number of specific sites are allocated in</u> <u>Policy SS/3 (1) and Policy 12 (1) of the</u> <u>Cambridge Local Plan (see Figure 7).</u> These were identified in the AAP as capable of coming forward ahead of the Airport site, and potentially without it. Careful consideration of how the on-going airport

Mod. No.	Local Plan Page	Policy / Paragraph	Proposed Modification
No.	Plan Page	Paragraph	activities will interact with any new residential use will be needed at the planning application stage to ensure that the new homes have a high level of amenity, and that the continued authorised use of the airport would not be compromised. Any development that comes forward in advance of the wider site will have to be carefully planned and demonstrate that it is capable of working both with and without the wider development, so as not to prejudice the potential delivery of development on the safeguarded land at some point in the future if it becomes available. This policy makes it clear that these areas are not part of the wider safeguarded site and are allocated to come forward for development before 2031. <u>A masterplan for site</u> SS/3 (1b) and adjoining land in Cambridge will be required in order to ensure a comprehensive and coordinated approach to bringing these sites forward for development. The masterplan will take into account the context of the surrounding area, including development proposals on site R41 (Land north of Coldham's Lane, in the Cambridge Local Plan). While vehicular access to the site will be from the new spine road off Coldham's Lane and Cherry Hinton Road, access for emergency vehicles only from alternative points will need to be considered at an early stage. 3.27a Cambridge City Council and South Cambridgeshire District Council accept that there is an existing need for a new secondary school to serve the eastern part of Cambridge, in response to demographic pressures. A significant shortfall in school capacity across the City is currently forecast from 2018, which coupled with proposed development north of Newmarket Road and north of Cherry Hinton will require the early provision of the secondary school. Residential development on land north of Cherry Hinton should not come forward before there is an agreed approach to the delivery of sufficient school capacity in the area, including
			land for the provision of a secondary schoolbeing made available. As an exception to policyCE/6 of the Cambridge East AAP, the secondaryschool need not be included in the local centre.In common with practice elsewhere aroundCambridge, and in line with national policy onGreen Belt, it will be acceptable for schoolplaying fields to be located in the retained Green
			Belt.

	Page	Paragraph	
			3.27b This policy safeguards the main airport site for longer-term development needs beyond 2031. Were circumstances to change, a review both of this Plan and the Cambridge East AAP could examine the consequences of the change. Policies in the existing Cambridge East AAP will remain other than Policies CE/3 and CE/35.'
SC56	57	Policy SS/4 Cambridge Northern Fringe East and land surrounding the proposed Cambridge Science Park Station	Amend Policy SS/4 title to read: 'Policy SS/4: Cambridge Northern Fringe East and land surrounding the proposed Cambridge Science Park Station Cambridge North railway station.'
SC57	57	Policy SS/4 Cambridge Northern Fringe East and land surrounding the proposed Cambridge Science Park Station	Amend part 1 of Policy SS/4 to read: '1. The Cambridge Northern Fringe East and land surrounding the proposed Cambridge Science Park Station_Cambridge North railway station will enable the creation of a revitalised, employment focussed area centred on a new transport interchange.'
SC58	57	Policy SS/4 Cambridge Northern Fringe East and land surrounding the proposed Cambridge Science Park Station	Amend part 2 of Policy SS/4 to read: '2. The area, shown on the Policies Map, <u>and</u> <u>illustrated in Figure 8</u> , is allocated for high quality mixed-use development, primarily for employment within Use Classes B1, B2 and B8 as well as a range of supporting uses, commercial, retail, <u>leisure</u> , and residential uses (subject to acceptable environmental conditions).'
SC59 SC60	57	Policy SS/4 Cambridge Northern Fringe East and land surrounding the proposed Cambridge Science Park Station	Amend part 3 of Policy SS/4 to read: '3. The amount of development, site capacity, viability, timescales and phasing of development will be established through the preparation of an Area Action Plan (AAP) for the site. <u>The AAP will be</u> <u>developed jointly between South Cambridgeshire</u> <u>District Council and Cambridge City Council, and</u> <u>will involve close collaborative working with</u> <u>Cambridgeshire County Council, Anglian Water</u> <u>and other stakeholders in the area. The final</u> <u>boundaries of land that the joint AAP will</u> <u>consider will be determined by the AAP</u> .' Amend part 4 of Policy SS/4 to read:

Mod. No.	Local Plan Page	Policy / Paragraph	Proposed Modification
		Cambridge Northern Fringe East and land surrounding the proposed Cambridge Science Park Station	'4. All proposals should: a. Take into account existing site conditions and environmental and safety constraints in this area; b. Demonstrate that environmental and health impacts (including odour) from the <u>Cambridge</u> <u>Water Recycling Centre</u> Waste Water Treatment Works can be acceptably mitigated for occupants; c. Ensure that appropriate access and linkages, including for pedestrians and cyclists, are planned for in a high quality and comprehensive manner; <u>d. Recognise the existing local nature reserve at</u> <u>Bramblefields, the protected hedgerow on the</u> <u>east side of Cowley Road which is a City Wildlife</u> <u>Site, the First Public Drain, which is a wildlife</u> <u>corridor, and other ecological features, and</u> <u>where development is proposed provide for</u> <u>appropriate ecological mitigation, compensation,</u> <u>and enhancement measures either on- or off-</u> <u>site; and</u> <u>d.e.</u> Ensure that the development would not compromise opportunities for the future redevelopment of <u>the wider area</u> land within the AAP boundary.'
SC61	57	Paragraph 3.28	Amend paragraph 3.28 to read: '3.28 Cambridge Northern Fringe East is located within the Cambridge City Council and South Cambridgeshire District Council authority boundaries. <u>The majority of the area is within</u> <u>Cambridge with</u> Chesterton Sidings and <u>part of the</u> <u>St. John's Innovation Park within most of the</u> <u>land between Cowley Road and Milton Road is in</u> South Cambridgeshire. <u>An early review of the site</u> <u>through a jointly-prepared Area Action Plan will</u> <u>ensure a coordinated approach is taken. This will</u> <u>enable the feasibility of development and its</u> <u>viability to be properly investigated and A</u> <u>coordinated approach to planning of the area</u> <u>across district boundaries will be needed</u> <u>through a Joint Area Action Plan (AAP) which</u> will ensure a comprehensive approach to redevelopment.'
SC62	57	After Paragraph 3.29	Add a new paragraph 3.29a: <u>'3.29a Cambridge North railway station will</u> provide a catalyst for regeneration of this area. Early development around Cambridge North station could help create a vibrant area around this key infrastructure to meet the needs of users of the station and bring forward further phased

Mod. No.	Local Plan Page	Policy / Paragraph	Proposed Modification
			delivery elsewhere within the CNFE area. Planning applications submitted before the adoption of the AAP will be considered on their own merits and subject to ensuring that they would not prejudice the outcome of the AAP process and the achievement of the comprehensive vision for the area as a whole that will be established by the AAP.'
SC63	57	Paragraph 3.30	Amend paragraph 3.30 to read: '3.30 This area forms part of an area of search for a household waste recycling centre to serve the north of Cambridge, and as a location for inert waste recycling. There are also minerals and waste and rail safeguarding areas covering the sidings and other areas of land. Any proposals for these facilities will need to be compatible with other uses in the area. The adopted Cambridgeshire and Peterborough Minerals and Waste Core Strategy (2011) and Site Specific Proposals Plan (2012) designates a safeguarding area for the existing Cambridge Water Recycling Centre and another for an existing aggregates railhead; as well as a Waste Consultation Area for an existing waste management facility. In addition, it identifies an area of search for a household (waste) recycling centre to serve the north of Cambridge and an inert waste recycling facility. Any development proposals will need to be assessed against the above minerals and
SC64	57	Paragraph 3.31	waste policies and specifically will need to prove they are compatible to ensure the existing safeguarded aggregates railhead and waste operations can continue without conflict.' Amend paragraph 3.31 to read:
			'The sidings, in South Cambridgeshire, currently have a number of businesses importing aggregate using the railway that is used for construction and road maintenance in the wider Cambridge area. This provides an important source of building materials for the wider area. The operations associated with the on going use of these facilities produce noise and dust and consideration of how these uses will operate in the longer term will be considered in the AAP.'
SC65	58	Paragraph 3.32	Amend paragraph 3.32 to read: '3.32 Exploration of the viability and feasibility of redevelopment of the <u>Cambridge Water Recycling</u> <u>Centre</u> Waste Water Treatment Works within

Mod. No.	Local Plan Page	Policy / Paragraph	Proposed Modification
			Cambridge City to provide a new treatment works facility <u>either elsewhere or on the current site</u> <u>subject to its scale</u> at a smaller scale on the current site will be undertaken as part of the feasibility investigations in drawing up the AAP. <u>If a</u> A reduced footprint <u>were to be achieved on the current site</u> <u>this</u> on could release valuable land to enable a wider range of uses to be provided through the release of additional land. Residential development could be <u>an option</u> created, subject to appropriate ground conditions, <u>contamination issues</u> , amenity and air quality.'
SC66	58	Paragraph 3.33	Amend paragraph 3.33 to read: '3.33 The development of Cambridge Northern Fringe East will require partnership working between landowners and developers, as well as the two local authorities, and Cambridgeshire County Council. <u>Highways England will also be engaged with on</u> <u>strategic road network issues.</u> '
SC67	59	Figure 5: Illustration of	Amend Figure 5 as follows:
a/b		Major Development Areas at West Cambridge, NIAB, North West Cambridge and Orchard Park	 SC67a - Amend the title to read: 'Figure 5: Illustration of Major Development Areas Sites at West Cambridge, NIAB Darwin Green, North West Cambridge and Orchard Park'. SC67b - Replace the southern-most blue dot on the Darwin Green site with a yellow star to represent the missing primary school and correct the boundary of the Area of Major Change in Cambridge.
SC68	<u> </u>	Figure Cr	Refer to figure at the end of this schedule.
a/b/c	60	Figure 6: Illustration of Major Development Areas at Cambridge Biomedical Campus and Southern Fringe	 Amend Figure 6 as follows: SC68a - Amend the title to read: 'Figure 6: Illustration of Major Development Areas Sites at Cambridge Biomedical Campus and Southern Fringe'. SC68b - Add the allocation of a new employment site at Cambridge Biomedical Campus (Policy E/1B) in Main Modification SC- MM184. SC68c - Show schools within the Southern Fringe developments.
SC69	61	Figure 7:	Refer to figure at the end of this schedule. Amend Figure 7 as follows:
a/b/c		Illustration of Major Development	 SC69a - Amend title to read: 'Illustration of Major Development Area Site and Safeguarded

Mod. No.	Local Plan Page	Policy / Paragraph	Proposed Modification
		Area and Safeguarded Land at Cambridge East	 Land at Cambridge East'. SC69b - Add illustration to show 'Proposed Modification to Development site in Cambridge' (to reflect modification to Cambridge Local Plan Policies Map).' SC69c - Amend Figure 7 to show a revision to the boundary of the allocation north of Cherry Hinton (Policy SS/3 1b). Refer to figure at the end of this schedule.
SC70 a/b/c	62	Figure 8: Illustration of Major Development Areas at Cambridge Northern Fringe East and lands surrounding the proposed Cambridge Science Park Station	 Amend Figure 8 as follows: SC70a - Amend title to read: Illustration of Major Development Areas <u>Sites</u> at Cambridge Northern Fringe East and land surrounding the proposed Cambridge Science Park Station and Cambridge North railway station SC70b - Amend notification on key to change Proposed Science Park Station to read <u>Cambridge North Railway Station</u> SC70c - Extend the Proposed Area Action Plan Boundary (to reflect the modification to the Cambridge Local Plan Policies Map). Refer to figure at the end of this schedule.
SC71	63	Policy SS/5 Waterbeach New Town	Amend part 1 of Policy SS/5 to read: '1. A new town of <u>approximately</u> 8,000 to 9,000 dwellings and associated uses is proposed on the former Waterbeach Barracks and land to the east and north as shown on the Policies Map. <u>A</u> <u>Supplementary Planning Document (SPD) will be</u> <u>prepared for the new town as addressed at</u> <u>subsection 17 of this policy</u> . The final number of dwellings will be determined <u>through a design-led</u> <u>approach and spatial framework diagram</u> <u>included in the SPD</u> in an Area Action Plan (AAP) having regard to: a. The <u>quantum</u> , location and distribution of development in the town; and b. The land outside the town necessary to maintain <u>Maintaining</u> an appropriate setting for Denny Abbey listed building and scheduled monument.'
SC72	63	Policy SS/5 Waterbeach New Town	Amend part 2 of Policy SS/5 to read: '2. The new town will be developed to high standards of design and layout which draw on its Fen edge location. The new town will be kept separate from Waterbeach village by an

Mod. No.	Local Plan Page	Policy / Paragraph	Proposed Modification
			extension to the Cambridge Green Belt. will be a sustainable and vibrant new community that is inclusive and diverse with its own distinctive local identity which is founded on best practice urban design principles, drawing on the traditions of fen-edge market towns, which encourages the high quality traditions and innovation that are characteristic of the Cambridge Sub-Region.'
SC73	63	Policy SS/5 Waterbeach New Town	 Amend part 3 of Policy SS/5 to read: '3. It will be developed to maintain the identity of Waterbeach as a village close to but separate from the new town. Appropriate integration to should be secured by the provision of suitable links to enable the residents of Waterbeach village to have convenient access to the services and facilities in the new town but without providing limited and controlled opportunities for direct road access from the wider new town to Waterbeach, other with emphasis on connections than by public transport, cycle and on foot.'
SC74	63	Policy SS/5 Waterbeach New Town	Amend part 4 of Policy SS/5 to read: '4. It will deliver an example of excellence in sustainable development and healthier living, which will make a significant contribution to the long term development needs of the Cambridge area. It will deliver high quality public transport links to Cambridge, including a new <u>relocated</u> railway station, to enable a high modal share of travel by means other than the car.'
SC75	63	Policy SS/5: Waterbeach New Town	Delete part 5 of Policy SS/5: ⁽ 5. No more than 1,400 dwellings will be completed by 2031, except as may be agreed by the Local Planning Authority to be necessary to maintain a 5 year supply of deliverable housing sites.'
SC76	63	Policy SS/5 Waterbeach New Town	 Delete part 6 of Policy SS/5: 6. An AAP will be prepared for the area shown on the Policies Map. The AAP will establish a policy framework for the site, and will address issues and requirements including:
SC77	64	Policy SS/5 Waterbeach New Town	Amend criterion c. of Policy SS/5 to read: 'The Site:

Mod. No.	Local Plan Page	Policy / Paragraph	Proposed Modification
			 e-5. Establish t<u>T</u>he built area of the settlement will be contained within the Major Development Site, and the location of major land uses and design of the northern edge of the new town will ensure, having particular regard to ensuring an appropriate relationship with Denny Abbey listed building and scheduled monument.'
SC78	64	Policy SS/5 Waterbeach New Town	Amend criterion d. of Policy SS/5 to read: <u>'d6.</u> Consider The new town will establish an <u>appropriate</u> the relationship and interaction with Waterbeach village, and the Cambridge Research Park.'
SC79	64	Policy SS/5 Waterbeach New Town	Amend criterion e. of Policy SS/5 to read: <u>'e7</u> . <u>The provision of aA</u> II built development and formal open space uses will be provided within the Major Development <u>Site area</u> shown on the Policies Map. <u>Land outside the Major</u> <u>Development Site can provide other associated</u> <u>uses and mitigation including drainage, habitat</u> <u>compensation and informal open space.</u>
SC80	64	Policy SS/5 Waterbeach New Town	 Amend criteria f. to I. of Policy SS/5 to read: '8. The new town will provide a range of uses appropriate to a new town, including: fa. Residential development of a mix of dwelling sizes and types, including affordable housing, to achieve a balanced and inclusive community; gb. Employment provision of a quantum, type and mix to meet the needs of the town and provide access to local jobs, and support the continued development of the economy of the Cambridge area to be established through an Economic Development Strategy prepared in partnership with the local authority and key stakeholders; hc. Shops, services, leisure and other town centre uses¹ of an appropriate scale for a town whilst avoiding significant impacts on vitality and viability of surrounding centres, and not competing with Cambridge as the sub regional centre; id. A town centre supported by local centres, to ensure services and facilities are easily accessible to residents; je. Community services and facilities, including health and both primary and secondary school education; kf. Open space, sports and leisure facilities;

Mod. No.	Local Plan Page	Policy / Paragraph	Proposed Modification
			 Ig Appropriate provision <u>for</u> and design of waste / recycling management facilities. Footnote: Main town centre uses defined in the NPPF: Retail development (including warehouse clubs and factory outlet centres); leisure, entertainment facilities the more intensive sport and recreation uses (including cinemas, restaurants, drive-through restaurants, bars and pubs, night clubs, casinos, health and fitness centres, indoor bowling centres, and bingo halls); offices; and arts, culture and tourism development (including theatres, museums, galleries and concert halls, hotels and conference facilities).
SC81	64	Policy SS/5 Waterbeach New Town	 Amend criteria m. to r. of Policy SS/5 to read: 'Measures to Address Landscape, Townscape and Setting of Heritage Assets in the Surrounding Area, and Deliver a High Quality New Development: 9. The new town will: ma. Establish and follow Pdesign principles to deliver a high quality development responding to local character, but also with its own identity; nb. Provide Sstrategic landscaping within and beyond the Major Development Site to deliver high quality environs and: i. provide an appropriate screening of the town in views from Denny Abbey in order to protect the historic significance of the Abbey, and ii. maintain the village character of Waterbeach; ec. Measures to cConserve and enhance the significance of Denny Abbey Grade 1 listed building and scheduled monument, including the contribution made by its setting, the extent and nature of separation from built development the Major Development Site and formal open spaces, and protection of key views including to and from the Abbey; pd. Include aAssessment, conservation and enhancement of other heritage assets as appropriate to their significance, including non designated assets such as Car Dyke, World War II structures, raised causeways, and the Soldiers Hill Earthworks; ge. Identification and Incorporate necessary mitigation to sensitive receptor boundaries, with regard to noise and odour , including from the A10, proposed railway station, and recreational

Mod. No.	Local Plan Page	Policy / Paragraph	Proposed Modification
			activities, <u>and the Waterbeach Waste</u> <u>Management Park</u> to ensure no significant adverse impact on quality of life / amenity and health using separation distances or acoustic earth bunding rather than physical barriers if appropriate and where practicable; r <u>f</u> . Ensure there is no significant adverse impact on local air quality and or mitigate as necessary with a Low Emissions Scheme.'
SC82	65	Policy SS/5 Waterbeach New Town	Amend criteria s. to w. of Policy SS/5 to read: <u>'10. The new town will:</u>
			 sa. Provide a high degree of connectivity to existing corridors and networks; tb. Include areas accessible to the public as well as areas with more restricted access with the aim of enhancing biodiversity; uc. Provision Provide and retention retain of woods, hedges, and water features which would contribute to the character and amenity of the town and help preserve and enhance the setting of Denny Abbey, managed to enhance their ecological value; vd. Consider the multifunctional value of spaces, e.g. amenity, landscape, biodiversity, recreation and drainage; we. Requirement for Carry out a full programme of ecological survey and monitoring, to guide a Biodiversity management plan to provide appropriate mitigation and enhancement.'
SC83	65	Policy SS/5 Waterbeach New Town	Amend criteria x. to ff. of Policy SS/5 to read: 'Creation of a comprehensive movement network: 11. The new town will be founded on a comprehensive movement network for the whole town, that connects key locations including the
			<u>town centre and relocated railway station to</u> <u>encourage the use of sustainable modes of</u> <u>travel, and includes:</u> <u>a.</u> Significant Improvements in Public Transport, <u>including:</u>
			 <u>Frovision of a</u> A relocated Waterbeach station <u>with appropriate access</u> <u>arrangements by all modes</u> to serve the village and the new town; <u>Frovision of a</u> A Park and Ride site on the A10 to intercept traffic from the north of

Mod. No.	Local Plan Page	Policy / Paragraph	Proposed Modification
	Page		 Waterbeach, served by a new segregated Busway link to Cambridge. b. Measures to Promote Cycling and Walking, from the start of the development including: zi. Provision of a A-network of attractive, direct, safe and convenient walking and cycling routes linking homes to public transport and the main areas of activity such as the town centre, schools and employment areas; aaii. Provision of dDirect, segregated high quality pedestrian and cycle links to north Cambridge, surrounding villages and nearby existing facilities such as the Cambridge Research Park; bbiii. A Smarter Choices package including residential, school and workplace travel planning. c. Highway Improvements, including: eei. Primary road access to from the A10; ddii. Additional capacity to meet the forecast road traffic generation of the new town, particularly on the A10 and at the junction with the A14; eeiii. Measures to mitigate the traffic impact of the new town on surrounding villages including Waterbeach, Landbeach, Horningseas, Fen Ditton and Milton; fiv. A Review review of the access arrangements to Denny Abbey and the
SC84	66	Policy SS/5 Waterbeach New Town	Farmland Museum.' Amend criterion gg. of Policy SS/5 to read: 'Sustainability Sustainable Design and Construction: gg12. Sustainable Design and Construction measures. The new town will incorporate and deliver The AAP will identify opportunities to exceed sustainable design and construction standards established by the Local Plan. These measures could include combined heat and power provided from the adjacent Waterbeach Waste Management Park.'
SC85	66	Policy SS/5 Waterbeach New Town	Amend criteria hh. to ii. of Policy SS/5 to read: 'Infrastructure Requirements: '13. The new town will:

Mod. No.	Local Plan Page	Policy / Paragraph	Proposed Modification
			 hha. Requirements for Ensure the delivery of improvement to any existing infrastructure which will be relied upon by the new town as well as the provision, management and maintenance of new infrastructure, services and facilities to meet the needs of the town; hib. Make appropriate aArrangements for Foul Drainage and Sewage Disposal; iic. Ensure the pProvision, management and ongoing maintenance of sustainable surface water drainage measures to control the risk of flooding on site and which will reduce the risk of flooding to areas downstream or upstream of the development.'
SC86	67	Policy SS/5 Waterbeach New Town	Amend criterion jj of Policy SS/5 to read: <u>'jj14.</u> Measures <u>will be required</u> to assist the development of a new community, such as <u>through</u> community development workers.'
SC87	67	Policy SS/5 Waterbeach New Town	 Amend criteria kk. to II. of Policy SS/5 to read: <u>'15. Developers will be required to:</u> <u>kka. Undertake Ss</u>ite wide investigation and assessment of land contamination and other issues resulting from former land uses, including military use, to ensure the land is suitable for the proposed end use and is not presenting a risk to the environment; <u>Hb</u>. To ensure Ensure that all ordnance is removed from the site in ways that ensure the development can take place without unacceptable risk to workers and neighbours including major disruption to the wider public off site.'
SC88	67	Policy SS/5 Waterbeach New Town	 Amend criteria mm. to nn. of Policy SS/5 to read: <u>'Phasing and</u> Delivery: <u>16.</u> The delivery of the new town, including any individual phases, must: <u>a.</u> Be in accordance with the spatial framework diagram set out in the Supplementary Planning Document to ensure a comprehensive development of the site as a whole that will not prejudice the creation of a fully functioning and successful new town; <u>b.</u> Be informed by appropriate strategies, assessments and evidence reports; <u>mmc.</u> Plan for essential services, facilities and

Mod. No.	Local Plan Page	Policy / Paragraph	Proposed Modification
			infrastructure to be provided in a comprehensive manner, anticipating future needs, and establishing suitable mechanisms to deliver the infrastructure in a timely and efficient way to achieve the successful delivery of the new town, including the needs of individual phases, The process for achieving delivery, and including the requirements on developers; nnd. Requirements for Make satisfactory arrangements to ensure appropriate engagement and consultation with local people and stakeholders.'
SC89	67	Policy SS/5 Waterbeach New Town	 Add new part to the end of Policy SS/5 to read: <u>'Supplementary Planning Document:</u> <u>17.</u> The SPD to be prepared for the Strategic Site shown on the Policies Map will provide further guidance and detail on the implementation of Policy SS/5. The SPD will include: a. An overarching, high level vision for the new town; b. Consideration of relevant context including key constraints and opportunities; c. The broad location of the components of the new town which are essential to support comprehensive and seamless development. A spatial framework diagram will be included that ensures the creation of a sustainable, legible and distinctive new settlement; d. The location, nature and extent of any formal open space to be provided outside of the Major Development Area Site; e. Broadly how the development is to be phased, including the delivery of key infrastructure.'
SC90	67	Paragraph 3.35	Amend paragraph 3.35 to read: '3.35 This is a long term development opportunity. Development will take place towards the end of <u>over</u> the plan period, and much of it beyond the plan period. In order to create a comprehensive policy framework, and to allow the nature of the town to be established with the local communities and stakeholders, an Area Action Plan (AAP) will be prepared by the Council in close cooperation with stakeholder which will cover the area shown on the Policies Map. This

Mod. No.	Local Plan Page	Policy / Paragraph	Proposed Modification
			will form part of the development plan, and have the status of a Development Plan Document. The implementation of the new town development provided for by this policy will be informed by a SPD produced in accordance with policy paragraph 17 and the local community and stakeholders will be engaged in its preparation. The policy establishes principles requirements and objectives that will need to be addressed in the AAP_SPD, and subsequently by developers. A full range of detailed assessments will be required, initially at a level appropriate to inform the AAP_SPD, and ultimately as part of any planning application.'
SC91	67	Paragraph 3.36	Amend paragraph 3.36 to read: '3.36 The Policies Map also identifies the Major Development Site, which will accommodate the built development of the new town. This does not mean the whole of the area will be developed. Large parts of it will remain undeveloped and green after the settlement is complete to provide open spaces within the new town and a substantial green setting for the new town, Denny Abbey and <u>Farmland Museum</u> and Waterbeach village. Areas to the north of the town within the area to be covered by the AAP <u>SPD</u> will ensure that it will remain physically separate from Denny Abbey. Assessment of the setting of Denny Abbey using <u>English Heritage's Historic</u> <u>England's</u> guidance on Setting of Heritage Assets will be required in view of the importance of conserving and where possible enhancing the remote rural and historic setting of Denny Abbey, a nationally important heritage asset, will be a key element of the plan, including having regard to key views and landscape character. <u>There may be</u> <u>scope to provide some formal open space</u> <u>outside the Major Development Site whilst</u> <u>providing an appropriate setting for Denny</u> <u>Abbey, if demonstrated to be appropriate</u> through the SPD.'
SC92	68	Paragraph 3.37	Amend paragraph 3.37 to read: '3.37 Delivery of large areas of green infrastructure will also enable the enhancement of biodiversity within the town, whilst providing a network of open spaces for new and existing communities. Maintaining separation with the identity of Waterbeach village as a village close to the new town is also necessary to avoid coalescence and the Green Belt has been extended in the vicinity of Bannold Road to ensure this. The nature of the

Mod. No.	Local Plan Page	Policy / Paragraph	Proposed Modification
			remainder of the transition between Waterbeach village and the new town will be addressed through the AAP SPD.'
SC93	69	Policy SS/6 New Village at Bourn Airfield	Amend part 1 of Policy SS/6 to read: '1. Land south of the A428 based on Bourn Airfield is allocated for the development of a new village of approximately 3,500 dwellings. <u>A Supplementary</u> <u>Planning Document (SPD) will be prepared for</u> the new village as addressed at subsection 15 of this policy. The final number of dwellings will be determined through a design-led approach and spatial framework diagram included in the SPD. An Area Action Plan (AAP) will be prepared by the Council for the area shown on the Policies Map to guide development of the site. It will be classified as a Rural Centre once built.'
SC94	69	Policy SS/6: New Village at Bourn Airfield	Delete part 4 of Policy SS/6: '4. Development will be phased so that the first housing completions will be in 2022, with no more than 1,700 dwellings being completed by 2031, except as may be agreed by the Local Planning Authority to be necessary to maintain a 5 year supply of deliverable housing sites.'
SC95	69	Policy SS/6 New Village at Bourn Airfield	Amend part 5 of Policy SS/6 to read: <u>'4.5.</u> The Major Development area <u>Site</u> , which will accommodate the built development of the new village, is shown on the Policies Map. The area to be planned through the <u>AAP SPD</u> is also shown on the Policies Map. This includes additional land to ensure that the development potential of the former airfield site is maximised and to ensure that the new village includes green infrastructure <u>including formal and</u> <u>informal open space, strategic</u> landscaping and green separation, particularly from Caldecote / Highfields to help it fit into its rural setting.
SC96	69	Policy SS/6: New Village at Bourn Airfield	Delete part 6 of Policy SS/6: 6. The AAP will establish a policy framework for the site, and will address issues and requirements including:
SC97	69	Policy SS/6: New Village at Bourn Airfield	Amend criterion a. of Policy SS/6 to read: <i>'The Site:</i> <u>5-a.</u> Establish t <u>T</u> he built area of the settlement will be contained within the Major Development <u>Site area</u> , and the location of major land uses; and the design of the edges of the new village will

Mod. No.	Local Plan Page	Policy / Paragraph	Proposed Modification
			have particular regard to ensuring an appropriate relationship with Cambourne and Highfields Caldecote.'
SC98	70	Policy SS/6: New Village at Bourn Airfield	relationship with Cambourne and Highfields
			 not competing with Cambridge as the sub regional centre or Cambourne village centre; e.d. Smaller local centres to meet the needs of residential areas to ensure accessible local services; f.e. Community services and facilities, including health, primary school and secondary school
			education; g.f. Open space, sports and leisure facilities.; h.g. Appropriate provision <u>for</u> and design of waste / recycling management facilities.
			Footnote: ¹ Main town centre uses defined in the NPPF: Retail development (including warehouse clubs and factory outlet centres); leisure, entertainment facilities the more intensive sport and recreation uses (including cinemas, restaurants, drive-through restaurants, bars and pubs, night clubs, casinos, health and fitness centres, indoor bowling centres, and bingo halls); offices; and arts, culture and tourism development (including theatres, museums, galleries and concert halls, hotels and conference facilities).

Mod. No.	Local Plan Page	Policy / Paragraph	Proposed Modification
SC99	70	Policy SS/6: New Village at Bourn Airfield	 Amend criteria i. to l. of Policy SS/6 to read: <i>Measures to Address Landscape, Townscape and Historic Setting of the New Village, and Deliver a High Quality New Development:</i> 7. The new village will: i.a. Establish and follow dDesign principles to deliver a high quality development responding to local character, but also with its own identity; j.b. Provide sStrategic landscaping within and beyond the Major Development Site to deliver a high quality landscaped setting around the boundary of the settlement to avoid it appearing as part of a ribbon of urban development south of the A428, to maintain the rural nature of the Broadway and ensure separation from Cambourne, and to ensure countryside separation from Caldecote / Highfields and Bourn.; The strategic landscaping along the eastern boundary of the Strategic Site south of the existing employment area will include a substantial and continuous woodland belt along the full length of the boundary to provide a suitable buffer to Caldecote / Highfields, including land within the Major Development Site; k.C. Measures to Pprotect and enhance the setting of listed buildings near to the site; i.d. Identification and Incorporate necessary mitigation to sensitive boundaries, with regard to noise, including the A428, using landscaped earth bunds.
SC100	70	Policy SS/6: New Village at Bourn Airfield	 Amend criteria m. to q. of Policy SS/6 to read: <i>Delivery of a Significant Network of Green Infrastructure:</i> 8. The new village will: m.a. Provide a high degree of connectivity to existing corridors and networks, including through an enhanced network of footpaths and bridleways; n.b. Include areas accessible to the public as well as areas with more restricted access with the aim of enhancing biodiversity; o.c. Retain Retention of existing woods, hedges, and water features which would contribute to the character and amenity of the village or separation from surrounding communities, managed to enhance their ecological value;

Mod. No.	Local Plan Page	Policy / Paragraph	Proposed Modification
SC101	71	Policy SS/6:	 p.d. Consider the multifunctional value of spaces, e.g. amenity, landscape, biodiversity, recreation and drainage; q.e. <u>Take account of Requirement for</u> a full programme of ecological survey and monitoring, to guide a biodiversity management plan to provide appropriate mitigation and enhancement. Amend criteria r. to t. of Policy SS/6 to read:
		New Village at Bourn Airfield	 <u>'Creation of a comprehensive movement</u> <u>network:</u> <u>9. The new village will be founded on a</u> <u>comprehensive movement network for the whole</u> <u>village, that connects key locations including the</u> <u>village centre and schools to encourage the use</u> <u>of sustainable modes of travel and includes:</u> <u>a.</u> Significant Improvements in Public Transport, including: r.i. <u>Provision of a A</u> segregated bus link from Cambourne to Bourn Airfield new village across the Broadway, and on through the development to the junction of the St Neots Road with Highfields Road; <u>s.ii</u>. Any measures necessary to ensure that a bus journey between Caldecote / Highfields and the junction of the A428 and the A1303 is direct and unaffected by any congestion suffered by general traffic; <u>t.iii</u>. <u>Provision of hH</u>igh quality segregated bus priority measures <u>or busway on or parallel</u> <u>to en</u> the A1303 between its junction with the A428 and Queens Road, Cambridge.
			 <u>b.</u> Measures to Promote Cycling and Walking, including: u. Potentially incorporate a Park and Ride facility for the A428 corridor. ∀. <u>i</u> Provision of a A network of attractive, direct, safe and convenient walking and cycling routes from the start of the davalapment linking homes to public.
			 <u>development</u> linking homes to public transport and the main areas of activity such as the village centre, schools and employment areas; <u>w.ii</u> <u>Provision of d</u>Direct, segregated high quality pedestrian and cycle links to west Cambridge, Cambourne, Caldecote / Highfields, Hardwick and Bourn; <u>x-iii.</u> A Smarter Choices package including

Mod. No.	Local Plan Page	Policy / Paragraph	Proposed Modification
			residential, school and workplace travel planning. <u><i>Highway Improvements including:</i></u> <u>y.i.</u> <u>Include mM</u> easures to mitigate the traffic impact of the new village on surrounding villages and roads; <u>z.ii.</u> <u>Provide c</u> Convenient vehicular access, with at least two separate access points to the north west and north east of the site; <u>aa.iii.Ensure that there will be no direct</u> <u>vehicular access to the Broadway for</u> <u>southbound traffic from the new village</u> <u>There will be no direct vehicular access</u> <u>to the Broadway</u> (except buses and bicycles).
SC102	72	Policy SS/6 New Village at Bourn Airfield	Amend criterion bb. of Policy SS/6 to read: 'Sustainability: bb.10. Sustainable design and construction measures. The AAP will The new village will incorporate and deliver identify opportunities to exceed sustainable design and construction standards established by the Local Plan. These measures could include combined heat and power.'
SC103	72	Policy SS/6 New Village at Bourn Airfield	 Amend criteria cc. to ee. of Policy SS/6 to read: <i>'Infrastructure Requirements:</i> 11. The new village will: 6c.a. Ensure tThe provision, management and maintenance of infrastructure, services and facilities to meet the needs of the village; dd.b. Make appropriate aArrangements for foul drainage and sewage disposal, to be explored and identified through a Foul Drainage Strategy; ee.c. Ensure the pProvision, management and ongoing maintenance of sustainable surface water drainage measures to control the risk of flooding to areas downstream and upstream of the development.'
SC104	72	Policy SS/6 New Village at Bourn Airfield	Amend criterion ff. of Policy SS/6 to read: <i>Community Development:</i> ff. <u>12</u> . Measures <u>will be required</u> to assist the development of a new community, such as <u>through</u> community development workers.'

Mod. No.	Local Plan Page	Policy / Paragraph	Proposed Modification
SC105	72	Policy SS/6 New Village at Bourn Airfield	Amend criteria gg. to hh. of Policy SS/6 to read:
		Bourn Aimeiu	'Site Preparation:
			13. Developers will be required to:
			 aa. <u>a</u>. <u>Undertake s</u> ite wide investigation and assessment of land contamination and other issues resulting from former land uses, including military use, to ensure the land is suitable for the proposed end use and is not presenting a risk to the environment; bb.b. To eEnsure that all ordnance is removed from the site in ways that ensure the development can take place without unacceptable risk to workers and neighbours including major disruption to the wider public off site.
SC106	72	Policy SS/6 New Village at Bourn Airfield	Amend criteria ii. to jj. of Policy SS/6 to read: ' <i>Phasing and Delivery:</i>
			 14. The delivery of the new village, including any individual phases, must: a. Be in accordance with the spatial framework diagram set out in the Supplementary Planning Document to ensure a comprehensive development of the site as a whole that will not prejudice the creation of a fully functioning and successful new village; b. Be informed by appropriate strategies, assessments and evidence reports; ii.c. Plan for essential services, facilities and infrastructure to be provided in a comprehensive manner, anticipating future needs, and establishing suitable mechanisms to deliver the infrastructure in a timely and efficient way to achieve the delivery of the new village, including the needs of individual phases. The process for achieving delivery, and including the requirements on developers; jj.d. Requirements for Make satisfactory arrangements to ensure appropriate engagement and consultation with local people and stakeholders.'
SC107	72	Policy SS/6 New Village at Bourn Airfield	Add new part to the end of Policy SS/6 to read:
			15. The SPD to be prepared for the Strategic Site

Mod. No.	Local Plan Page	Policy / Paragraph	Proposed Modification
			 shown on the Policies Map will provide further guidance and detail on the implementation of Policy SS/6. The SPD will include: a. An overarching, high level vision for the new village; b. Consideration of relevant context including key constraints and opportunities; c. The broad location of the components of the new village which are essential to support comprehensive and seamless development; A spatial framework diagram will be included that ensures the creation of a sustainable, legible and distinctive new settlement. d. Broadly how the development is to be phased, including the delivery of key infrastructure.
SC108	72	Paragraph 3.41	Amend paragraph 3.41 to read: '3.41 This is a long term development opportunity. Development will take place in the second half of <u>over</u> the plan period, and much of it beyond the plan period. In order to create a comprehensive policy framework, and to allow the nature of the new village to be established with the local communities and stakeholders, an Area Action Plan (AAP) will be prepared by the Council. This will form part of the development plan, and have the status of a Development Plan Document. The implementation of the new village development provided for by this policy will be informed by a <u>SPD produced in accordance with policy</u> paragraph 15 and the local community and <u>stakeholders will be engaged in its preparation.</u> The policy above establishes principles <u>requirements and objectives</u> that will need to be addressed in the AAP <u>SPD</u> , and subsequently by developers.'
SC109	73	Paragraph 3.42	Amend paragraph 3.42 to read: '3.42 The Plan Policies Map identifies the Mmajor Ddevelopment Ssite which will accommodate the built development of the new village and infrastructure to support it. Not all the site will be developed within the Plan period and large parts of it will remain undeveloped and green after the settlement is complete to provide a substantial green setting for the settlement. A wider Strategic Site area is identified to be addressed by the SPD planned through the AAP. This will allow the consideration of measures to mitigate the wider impacts of the village, such as through strategic

Mod. No.	Local Plan Page	Policy / Paragraph	Proposed Modification
			landscaping and green infrastructure, to ensure that it will remain physically separate from surrounding villages especially the closest villages of Caldecote / Highfields, Bourn and Cambourne.'
SC110	74	Policy SS/7 Northstowe Extension	Amend Policy SS/7 to read: 'The reserve land identified in the Northstowe Area Action Plan (AAP) is allocated as an extension to the site of the new town of Northstowe. It will help provide the 9,500 10,000 homes allocated in the AAP at an appropriate density and design and will not increase the overall number of homes.'
SC114	80	Paragraph 3.63	Replace paragraph 3.63 with: '3.63 Following the submission of the Local Plan, the Council resolved to grant permission in January 2017 for a mixed use development including 2,350 homes, on a larger site which includes the land allocated in Policy SS/8.'
Chapter 4	: Climate	Change	
SC115	83	Paragraph 4.4	 Amend the fourth bullet point of paragraph 4.4 to read: 'Integrating renewable and low carbon energy technologies within a building(s) <u>or delivering</u> community renewable energy projects;'
SC116 b	84	Key Facts	 SC116b - Amend the last bullet point to read: 'The district is designated an area of Serious
SC117	84	Policy CC/1: Mitigation and Adaptation to Climate Change	Water Stress with areas subject to flood risk.' Add to the end of Policy CC/1: 'The level of information provided in the Sustainability Statement should be proportionate to the scale and nature of the proposed development.''
SC118	85	Paragraph 4.9	Add to the end of paragraph 4.9: 'Further guidance on what should be included in a Sustainability Statement will be provided in the review of the District Design Guide SPD.'
SC119	85	After Paragraph 4.11	Add a new paragraph 4.11a to read: '4.11a The policy requires applicants to submit a Sustainability Statement to demonstrate how the principles of climate change mitigation and adaptation have been embedded within the

Mod. No.	Local Plan Page	Policy / Paragraph	Proposed Modification
			development proposal. The Council would recommend that in the case of larger-scale developments (100 or more dwellings or exceeding 5,000m ² of other floorspace) that a BREEAM Communities assessment is undertaken as part of demonstrating how they have integrated sustainable design into the masterplanning process.'
SC120	85	After Paragraph 4.11	Add a new paragraph 4.11b to read: '4.11b To help local authorities, businesses and other organisations to consider the impacts of climate change and appropriate adaptation, the Environment Agency has published 'Climate Ready' – a set of tools and information to help live with the changing climate, guidance on adaptation, and maps showing detailed climate change information for each river basin district (using data from the UK Climate Change Projections 2009).'
SC121	85	Paragraph 4.12	Delete paragraph 4.12 and accompanying footnote: 'The Government's zero carbon policy that is due to be introduced for new dwellings in 2016 and for new non-residential buildings in 2019 is likely to require new developments to achieve zero carbon for regulated emissions ⁴ -using a combination of on-site solutions and off-site 'allowable solutions'. Where 'allowable solutions' are needed for a proposal to achieve zero carbon (as set out in Building Regulations), and if a Cambridgeshire Community Energy Fund exists, the Council's preference is that developers contribute to this fund to ensure that the benefits are retained locally.
			⁴ <u>'Regulated' emissions are typically those</u> relating to space and water heating, cooling, ventilation and lighting, which are all controlled by Building Regulations. 'Unregulated' emissions are typically those relating to appliances and processes that are specific to the occupier, and these can often account for over half of the total emissions of the building.'
SC122	86	Policy CC/2: Renewable and low carbon energy generation	Amend part 1 of Policy CC/2 to read: 'Planning permission for proposals to generate energy from renewable and low carbon sources, with the exception of proposals for wind turbines, will be permitted provided that:"
SC123	86	Policy CC/2:	Amend criterion 1a of Policy CC/2 to read:

Mod. No.	Local Plan Page	Policy / Paragraph	Proposed Modification
		Renewable and Low Carbon Energy Generation	'a. The development, <u>and any associated</u> <u>infrastructure</u> , either individually or cumulatively with other developments, does not have unacceptable adverse impacts on heritage assets (including their settings), natural assets, <u>high</u> <u>guality agricultural land</u> , the landscape, or the amenity of nearby residents (visual impact, noise, shadow flicker, odour, fumes, traffic);'
SC124	86	Policy CC/2: Renewable and Low Carbon Energy Generation	Amend criterion 1b of Policy CC/2 to read: 'b. The development can be connected efficiently to existing national energy infrastructure, or by direct <u>connection to an associated development or</u> <u>community project</u> , or it can be demonstrated that the energy generated would be used for onsite needs only;'
SC125	86	Policy CC/2: Renewable and low carbon energy generation	 Amend part 2 of Policy CC/2 to read: '2. For proposals of 2 or more wind turbines, a minimum distance of 2 km between a dwelling and a wind turbine is set to protect residents from disturbance and visual impact. If the applicant can prove that this is not the case, a shorter distance would be considered. Planning permission for wind energy development involving one or more wind turbines will only be permitted provided that: e. the development site is in an area identified as suitable for wind energy development in a Neighbourhood Plan; and f. following consultation, it can be demonstrated that the planning impacts identified by affected local communities have been fully addressed and therefore the proposal has their backing.'
SC126	87	Policy CC/3: Renewable and Low Carbon Energy in New Developments	Amend part 1 of Policy CC/3 to read: "1. Proposals for new dwellings and new non- residential buildings of over 1,000 m2 or more will be required to reduce carbon emissions (over the requirements set by Building Regulations) by a minimum of 10% (to be calculated by reference to a baseline for the anticipated carbon emissions for the property as defined by Building Regulations) through the use of on-site renewable and low carbon energy technologies."
SC127	87	Paragraph 4.16	Add to the end of paragraph 4.16: <u>'To meet the requirements of the policy, an</u> <u>applicant should design the development to</u>

Mod. No.	Local Plan Page	Policy / Paragraph	Proposed Modification
			achieve compliance with Part L of Building Regulations, and then use this as the baseline for calculating the amount of carbon emissions that should be met through the provision of renewable or low carbon energy technologies in accordance with the policy. The choice of which renewable or low carbon energy technology to use to deliver compliance with the policy rests with the applicant and should respond to the specific characteristics of the development proposed. Detailed guidance on the implementation of Policy CC/3 and the supporting documents that should be submitted to demonstrate compliance with the policy will be provided in a Supplementary Planning Document.'
SC128	88	Policy CC/4: Sustainable Design and Construction	Amend the title of Policy CC/4 to read: 'Policy CC/4: <u>Water Efficiency</u> Sustainable Design and Construction'
SC129	88	Policy CC/4 Sustainable Design and Construction	Amend part 1 of Policy CC/4 to read: '1. All new residential developments must achieve as a minimum-the equivalent of Code for Sustainable Homes Level 4 for water efficiency (105 litres per person per day) water efficiency equivalent to 110 litres per person per day.'
SC130	88	Paragraph 4.19	Replace paragraph 4.19 with: '4.19 <u>The Government has created a new</u> <u>approach for the setting of technical standards</u> <u>for new housing, including relating to water</u> <u>efficiency. The web based planning practice</u> <u>guidance (PPG) states that local planning</u> <u>authorities have the option to set additional</u> <u>technical requirements exceeding the minimum</u> <u>standards required by Building Regulations in</u> <u>respect of water efficiency where there is a clear</u> <u>local need.</u> '
SC131	88	Paragraph 4.20	Amend the first sentence of paragraph 4.20 to read: 'The Cambridge Water Company area -is in an area of serious -water stress as designated by the Environment Agency.'
SC132	89	Policy CC/5: Sustainable Show Homes	Amend part 3 of Policy CC/5 to read: '3. It must be as practical as possible for the purchaser to buy the sustainable alternatives as to purchase the standard options and unreasonable premiums should not be added for the environmentally friendly options must be offered at

Mod. No.	Local Plan Page	Policy / Paragraph	Proposed Modification
			a price (including cost of delivery and/or installation) that reflects the same profit margin to the developer as other standard buyer's options or extras.'
SC133	90	Policy CC/6: Construction Methods	Add to the end of part 4 of Policy CC/6: <u>'The level of information provided in the</u> <u>supporting documents, including CEMP or</u> <u>similar document, should be proportionate to the</u> <u>scale and nature of the proposed development.</u> '
SC134	92	Policy CC/8: Sustainable Drainage Systems	Amend criterion a. of Policy CC/8 to read: 'a. Surface water drainage schemes comply with the forthcoming National SuDS Standards, Sustainable Drainage Systems: Non-statutory technical standards for sustainable drainage systems, the Cambridgeshire SuDS Design and Adoption Manual and the Cambridgeshire SuDS Handbook and the Cambridgeshire Flood and Water Supplementary Planning Document or successor documents;"
SC135	93	Paragraph 4.32	Amend paragraph 4.32 to read: '4.32 The Government is committed to protecting people and property from flood risk and expects that SuDS will be provided in new developments wherever this is appropriate. As a result of the Flood and Water Management Act 2010, Sustainable Drainage Systems (SuDS) will soon be required for all developments. However, there is still a risk that SuDS are seen as later additions to development, and do not fully realise their potential multifunctional benefits. They should be considered from the beginning of the design and masterplanning process. taking account of all opportunities and constraints, including heritage and wildlife assets.'
SC136 SC137	93	Paragraph 4.33	Amend paragraph 4.33 to read: '4.33 In some areas of the district infiltration SuDS will not be practicable due to ground conditions, but there are a wide range of measures that can be implemented to find suitable solutions for all sites. Detailed guidance on developing proposals that include the use of SuDS that effectively manage water, are aesthetically pleasing, conserve, accommodate and enhance biodiversity, and provide amenity for local residents is provided in the Cambridgeshire Flood and Water Supplementary Planning Document.' Amend criterion 1a. of Policy CC/9 to split it into two

Mod. No.	Local Plan Page	Policy / Paragraph	Proposed Modification
		Managing Flood Risk	sections - a separate policy element for each sentence, and amend second section as follows.
			 a. The sequential test and exception tests established by the National Planning Policy Framework demonstrate the development is acceptable (where required). <u>a.a</u> 'For undeveloped sites, fFloor levels are 300mm above the 1 in 100 year flood level plus an allowance for climate change where appropriate and/or where appropriate and practicable also 300mm above adjacent highway levels where appropriate;
SC138	93	Policy CC/9 Managing Flood Risk	Amend the first sentence of criterion 1b. of Policy CC/9 to read:
			'Suitable flood protection / mitigation measures are incorporated as appropriate to the level and nature of risks, and which can be satisfactorily implemented to ensure safe occupation, access and egress.'
SC139	94	Policy CC/9 Managing Flood Risk	Amend criterion 1c. of Policy CC/9 to read: 'c. There would be no increase to flood risk elsewhere, and opportunities to reduce flood risk elsewhere have been explored and taken <u>(where</u> <u>appropriate)</u> , including limiting discharge of surface water (post development volume and peak rate) to natural greenfield rates or lower,'
SC140	94	Paragraph 4.36	Add to the end of paragraph 4.36: 'A flooding and water management Supplementary Planning Document will be prepared in liaison with stakeholders to assist developers and key stakeholders with the effective delivery and implementation of the policy.'
SC141	95	Paragraph 4.37	Amend the first sentence of paragraph 4.37 to read: 'The appropriate responsible bodies including the Environment Agency, Anglian Water, Internal Drainage Boards and Cambridgeshire County Council should be consulted, as appropriate.'
Chapter 5	: Delivering	g High Quality Pla	Ces
SC143	100	Policy HQ/1: Design Principles	Amend criterion 1b. of Policy HQ/1 to read: 'b. Conserve or enhance important natural and bistoric assets of the site and their setting:'
SC144	100	Policy HQ/1: Design Principles	historic assets of the site and their setting;' Amend criterion 1d of Policy HQ/1 to read: 'd. Be compatible with its location and appropriate in

Mod. No.	Local Plan Page	Policy / Paragraph	Proposed Modification
			terms of scale, <u>density</u> , mass, form, siting, design, proportion, materials, texture and colour in relation to the surrounding area;'
SC145	100	Policy HQ/1: Design Principles	Amend criterion 1e. of Policy HQ/1 to read: 'e. Deliver a strong visual relationship between buildings that comfortably define and enclose streets, squares and public places, creating interesting vistas, skylines, focal points and <u>appropriately scaled</u> landmarks along routes and around spaces;'
SC146	100	Policy HQ/1: Design Principles	Amend Criterion 1f. of Policy HQ/1to read: 'f. Achieve a permeable development with ease of movement and access for all users and abilities, with user friendly and conveniently accessible streets <u>and other routes</u> both within the development and linking with its surroundings and existing and proposed facilities and services, focusing on delivering attractive and safe opportunities for walking, cycling, and public transport <u>and, where</u> <u>appropriate, horse riding</u> ;'
SC147	101	Policy HQ/1: Design Principles	Amend Criterion 1n. of Policy HQ/1 to read: 'n. Protect the health and amenity of occupiers and surrounding uses from development that is overlooking, overbearing or results in a loss of daylight which avoids or development which would create unacceptable impacts such as noise, vibration, odour, emissions and dust;'
SC148	101	Paragraph 5.6	Amend last sentence of paragraph 5.6 to read: 'Policy HQ/1 establishes a set of fundamental design principles that should be applied to all development to ensure it contributes to social, economic and environmental sustainability and makes a positive difference to people's lives to help provide homes, jobs and better opportunities for everyone, whilst protecting and enhancing the natural <u>and historic</u> environment, and conserving the countryside and open spaces that are important to everyone.'
SC149	101	Paragraph 5.6	Add the following to the end of paragraph 5.6: 'Applicants will be required to demonstrate how their proposals meet the principles of sustainability, by submitting a Sustainability Statement, under policy CC/1 in Chapter 4 Climate Change.'
SC150	102	Paragraph 5.9	Amend last sentence of paragraph 5.9 to read: 'The Housing Corporation and Urban Design

Mod. No.	Local Plan Page	Policy / Paragraph	Proposed Modification
			Alliance); and Car parking what works where
			(English Partnerships) <u>; RECAP Waste</u>
			Management Design Guide SPD (Cambridgeshire
			County Council 2012).'
SC151	102	Policy HQ/2:	Add a new part after part 1 and before part 2 in
		Public Art and	Policy HQ/2 to read:
		New	
		Development	<u>'1a Where development is unable to achieve an</u>
			appropriate scheme on site the Council will
			encourage developers to make a financial
			<u>contribution to support public art initiatives.</u> Financial contributions may be pooled (up to a
			maximum of five), where appropriate.
SC153	103	Paragraph 5.13	Replace paragraph 5.13 with:
		5 1	
			<u>'5.13 Further guidance to support Policy HQ/2</u>
			will be provided in a District Design Guide SPD.'
	1		the Natural and Historic Environment
SC154	109	Paragraph 6.8	Add to the end of paragraph 6.8:
			The Fact of Fuelend Lenderene Truckery
			<u>'The East of England Landscape Typology</u> provides further detail on the landscape
			character within the National Character Areas,
			providing a finer grain of landscape assessment
			based on geology, landform, natural features,
			landscape patterns, vegetation, settlement
			patterns, and historic features and development.
			Each typology is also assessed in terms of
			Historic Features, Enclosure Patterns,
			Settlement Patterns and Historic Development.'
SC155	112	Paragraph 6.16	Amend the last sentence of paragraph 6.16 to read:
			'For example, where habitats would be fragmented
			by new developments, it may be possible to create
			green corridors to reconnect habitats and assist
			species' movement and dispersal into the wider
			landscape thereby contributing to wider
SC156	113	Policy NH/5:	ecological networks.' Amend the last sentence of part 1 of Policy NH/5 to
30130	113	Sites of	read:
		Biodiversity or	
		Geological	'Exceptions will only be made where the benefits of
		Importance	the development clearly demonstrably and
			significantly outweigh any adverse impact.'
SC157	113	Policy NH/5: Sites of	Amend criterion 2a. of Policy NH/5 to read:
		Biodiversity or	'a. The international, national or local status and
		Geological	designation of the site.
		Importance	
SC158	113	Policy NH/5:	Amend criterion 2e. of Policy NH/5 to read:

Mod. No.	Local Plan Page	Policy / Paragraph	Proposed Modification
		Sites of Biodiversity or Geological Importance	'e. The need for compensatory measures in order to re-create on or off the site remaining features or habitats on or off the site that would be lost to development.'
SC159	115	Paragraph 6.27	Amend second sentence of paragraph 6.27 to read: 'It includes a wide range of elements such as country parks, wildlife habitats, rights of way, bridleways commons and greens, nature reserves, waterways and bodies of water, and historic landscapes and monuments.'
SC160	118	Paragraph 6.33	Amend paragraph 6.33 to read: '6.33 Ancient woodlands and veteran trees represent an important constituent of green corridors across the district since they have a high inherent biodiversity value. A list of known veteran trees will be compiled by the Council working with the Environmental Records Centre. The list will not exclude the inclusion of new trees identified during the Local Plan's lifetime. The list will be included in the Biodiversity SPD. Where there are trees within the application site, or on land adjacent to it that could influence or be affected by the development, information will be required on which trees are to be lost / retained, including whether any are ancient or veteran. It is best practice to undertake a tree survey in accordance with BS 5837 'Trees in relation to construction – Recommendations' to determine the significance and amenity value of trees on
SC161	118	Policy NH/8: Mitigating the Impact of Development In and Adjoining the Green Belt	 and near the site.' Amend Policy NH/8 to read: '1. Any development considered appropriate proposals within the Green Belt, or proposals outside but in the vicinity of the Green Belt, must be located and designed so that it does they do not have an adverse effect on the rural character and openness of the Green Belt.' 2. Where development is permitted in the Green Belt, landscaping conditions, together with a requirement that any planting is adequately maintained, will be attached to any planning permission in order to ensure that the impact on the Green Belt is mitigated 3. Development on the edge of settlements which are surrounded by Green Belt shall include careful

Mod. No.	Local Plan Page	Policy / Paragraph	Proposed Modification
			landscaping and design measures of a high quality in order to protect the purposes of the Green Belt.
SC162	119	Paragraph 6.34	Amend paragraph 6.34 to read: '6.34 <u>The NPPF gives strong protection to the</u> <u>Green Belt.</u> The area of Green Belt in South Cambridgeshire comprises 23,000 hectares covering over 25% of the district. This means much of the district is affected by Green Belt policies particularly <u>around</u> those villages surrounding Cambridge. <u>There are no villages within the Cambridge</u> <u>Green Belt; each is an 'island' inset within the</u> <u>Green Belt with its own defined development</u> <u>framework boundary.'</u>
SC163	119	Paragraph 6.35	Amend paragraph 6.35 to read: '6.35 Green Belt is a key designation in the district, designed to which protects the setting and special character of Cambridge. Even where exceptional circumstances warrant changes to the Green Belt or a Inappropriate development is by definition harmful to the Green Belt and will not be approved except in very special circumstances and in accordance with the NPPF. development proposal is considered an appropriate form of development in the Green Belt, it will need to be designed and landscaped to ensure it does not have an adverse impact on wider rural character and openness.'
SC164	119	Policy NH/9: Redevelopment of Previously Developed Sites and Infilling in the Green Belt	Replace Policy NH/9 with: 'Policy NH/9: Redevelopment of Previously Developed Sites and Infilling in the Green Belt 1. Redevelopment of Previously Developed Sites and Infilling in the Green Belt will be inappropriate development except for: a. The re-use of buildings provided that the buildings are of permanent and substantial construction, are consistent with Policies E/17 and H/16, provided they preserve the openness of the Green Belt and do not conflict with the purposes of including land in Green Belt; b. The extension or alteration of a building provided that it does not result in disproportionate additions over and above the size of the original building;

Mod. No.	Local Plan Page	Policy / Paragraph	Proposed Modification
			 <u>c.</u> The replacement of a building, provided the new building is in the same use, and not materially larger than the one it replaces; <u>d.</u> Limited infilling, where infilling is defined as the filling of small gaps between existing built development (excluding temporary buildings). Such infilling should have no greater impact upon the openness of the Green Belt and the purpose of including land within it than the existing development. The cumulative impact of infilling proposals will be taken into account. <u>e.</u> The partial or complete redevelopment of previously developed sites (brownfield land), whether redundant or in continuing use (excluding temporary buildings), which would not have a greater impact on the openness of the Green Belt and within it than the existing development.
SC165	119	Paragraph 6.36	Amend paragraph 6.36 to read: '6.36 <u>There are existing developments within the</u> <u>Cambridge Green Belt, ranging from large</u> <u>institutions, to smaller groups of scattered</u> <u>development and individual buildings. The</u> NPPF <u>paragraph 89</u> now enables limited infilling or <u>the partial or</u> complete redevelopment of previously developed sites in the Green Belt <u>in a</u> <u>number of specific circumstances</u> . Planning <u>applications will be assessed to ensure that such</u> <u>infilling or redevelopment does not cause harm</u> to the rural character and openness of the Green <u>Belt.'</u>
SC166	120	Policy NH/10: Recreation in the Green Belt	Replace Policy NH/10 with: 'Policy NH/10: Facilities for Recreation in the Green Belt Proposals for new buildings to provide appropriate facilities for outdoor sport and outdoor recreation will be permitted where they will not (either individually or cumulatively) harm the openness of the Green Belt and the purposes of including land within it.'
SC167	120	Paragraph 6.38	Amend paragraph 6.38 to read: '6.38 The NPPF guidance on Green Belt <u>at</u>

uthorities use of ding tdoor
<u>use of</u> ding
<u>use of</u> ding
ding
llows for
9
outdoor
<u>f the</u>
Green Belt
ge Green intensively
playing
al
/
ant this is
pen
Belt
more
ies Map
ould
ticular
eas which
y.
<u>in the</u>
<u>ould not</u> y in
sion with
be
when they
eritage
oriate to
th the articularly:'
articularly:'
ed with the
d:
ge assets
8 to read:

Mod. No.	Local Plan Page	Policy / Paragraph	Proposed Modification
			'A full understanding of the historic environment <u>.</u> including traditional materials as used in vernacular buildings, is needed to inform plans'
SC172	124	Paragraph 6.49	Replace the last two sentences para 6.49 with:
			'Section 12 of the NPPF provides guidance regarding the consideration of development proposals on heritage assets. In summary the more significant important the asset, the greater the weight should be applied to its conservation. Where development would lead to the substantial harm or total loss of significance of a designated asset, the local planning authority should refuse consent unless it can be demonstrated that it is necessary to achieve substantial public benefit that would outweigh the harm or loss. Proposals leading to less than substantial harm to the significance should also be weighed against public benefits of the proposal. For proposals affecting non-designated assets a balanced judgement will be made, having regard to the scale of any harm or loss and the significance of the heritage asset.'
SC173	124	Paragraph 6.51	Add to end of paragraph 6.51: 'The Council is committed to ensuring the future
			viable uses of assets within the district.
SC175	125	Paragraph 6.57	Replace paragraph 6.57 with:
			<u>'6.57 Where development resulting in the loss of</u> <u>a heritage asset is permitted, the developer will</u> <u>be required to record and advance the</u> <u>understanding of the heritage asset to be lost.</u> <u>The results of assessments and investigations</u> <u>which are required and collected as part of</u> <u>development management are of public interest</u> <u>and will be made accessible, normally through</u> <u>the County's Historic Environment Record.</u>
		g High Quality Ho	
SC176 a/b	129	Key Facts	SC176a - Amend third bullet to read: 'A housing register with over 3,378 households
			seeking affordable housing in March 2013. The Strategic Housing Market Assessment (2013) identifies that 11,838 affordable homes will be required to meet current and arising need in the period to 2031.
			SC176b - Amend fifth bullet to read:

Mod. No.	Local Plan Page	Policy / Paragraph	Proposed Modification
			' The Gypsy and Traveller community has <u>needs</u> <u>have</u> a need for additional site and pitch provision <u>been identified through the Gypsy and</u> <u>Traveller Accommodation Assessment 2016</u> .'
SC177	130	Policy H/1: Allocations for Residential Development at villages	 Add an additional development requirement bullet to H/1:a Sawston, Dales Manor Business Park: <u>'Retention of the tree belt and hedges on the south-west part of the site except as required to provide for access.'</u>
SC181	133	After Paragraph 7.5	 Add new paragraph 7.5a: '7.5a At July 2017, the following allocations in villages have already been granted planning permission: Land off New Road and rear of Victoria Way, Melbourn: Full planning permission (S/2048/14/FL) was granted in February 2015 for erection of 64 dwellings on land south west of Victoria Way. Outline planning permission (S/0287/15/OL) was granted in March 2017 for erection of 18 dwellings and the retention of the existing dwelling on land at 36 New Road. Green End Industrial Estate, Gamlingay: Outline planning permission (S/2068/15/OL) for the demolition of 5 dwellings and industrial and office units and the erection of up to 90 dwellings was granted in December 2016. This planning permission (S/2833/15/OL) for erection of up to 72 dwellings, relocation of allotments and provision of public open space was granted in May 2017. This planning permission covers a larger site than the allocation. Land at Bennell Farm, Comberton (in Toft Parish): Outline planning permission (S/20207). Tor erection of up to 90 dwelling the allocation (S/20207). This planning permission (S/20207). This planning permission covers a larger site than the allocation.
SC183	135	Paragraph 7.13	Amend paragraph 7.13 to read:

Mod. No.	Local Plan Page	Policy / Paragraph	Proposed Modification
SC184	136	Policy H/4 Fen	'7.13 Proposals for the redevelopment of the recreation buildings and waste water treatment facility on the western side of the A10 will be considered in the context of proposals for appropriate that do not comprise inappropriate development within the Green Belt. As a planning objective it would be highly desirable to secure the removal of the incongruous industrial structures on the western part of the site. Particular consideration should be given to proposals that remove these structures and improve the visual appearance of the Green Belt through proposals that are consistent with Policy NH/9 and the NPPF paragraph 89.' Amend Policy H/4 to read:
00104		Drayton Former Land Settlement Association Estate	 Within the former Land Settlement Association Estate at Fen Drayton, as defined on the Policies Map, planning permission for the redevelopment of existing buildings (excluding glasshouses) will be permitted provided that: Any new development delivers onsite <u>experimental or groundbreaking forms of</u> <u>sustainable living</u> and any non-residential buildings achieve Building Research Establishment Environmental Assessment Method (BREEAM) outstanding standard;'
SC185	136	Paragraph 7.17	Amend paragraph 7.17 to read: '7.17 The Code for Sustainable Homes (CfSH) and-Building Research Establishment Environmental Assessment Method (BREEAM) for non-residential buildings are is a nationally recognised assessments assessment for measuring the sustainability of <u>non-residential</u> buildings. Each dwelling or building is assessed against a number of categories covering energy use, water consumption, materials, surface water run-off, waste, pollution, health and wellbeing, management, <u>land use</u> and ecology, <u>transport, and innovation</u> to produce an overall score for the sustainability of the dwelling or building.'
SC187	137	After paragraph 7.18	Add new paragraph 7.18a to read: <u>'7.18a Detailed guidance on the implementation</u> <u>of Policy H/4 will be provided in a Supplementary</u> Planning Document.'
SC188	139	Policy H/8 Housing Mix	Amend part 1 of Policy H/8 to read: '1. A wide choice, type and mix of housing will be

Mod. No.	Local Plan Page	Policy / Paragraph	Proposed Modification
			 provided to meet the needs of different groups in the community including families with children, older people, those seeking starter homes, people wishing to build their own homes. people seeking private rented sector housing, and people with disabilities. The market homes in developments of 10 or more homes will consist of: a. At least 30% 1 or 2 bedroom homes; b. At least 30% 3 bedroom homes; c. At least 30% 4 or more bedroom homes; d. With a 10% flexibility allowance that can be added to any of the above categories taking account of local circumstances.'
SC189	139	Policy H/8 Housing Mix	To improve clarity make 2f into a new part 3, and amend parts 2 and 3 of the policy as follows: '2. Section 1 is subject to:
			 e. The housing mix of affordable homes (except starter homes) in all developments being determined by local housing needs evidence; f. The mix of market homes to be provided on sites of 9 or fewer homes taking account of local circumstances? g. On all sites of 20 or more dwellings, and in each phase of strategic sites, developers will supply dwelling plots for sale to self and custom builders. Where plots have been made available and appropriately marketed for at least 12 months and have not been sold, the plot(s) may either remain on the market or be built out by the developer. Exceptionally, no provision will be expected in developments or phases of developments which comprise high density multi-storey flats and apartments.'
SC190	139	Policy H/8:	of 9 or fewer homes taking <u>will take</u> account of local circumstances' Replace part 3 of Policy H/8 with:
		Housing Mix	<u>'3. 5% of homes in a development should be built</u> to the accessible and adaptable dwellings M4(2) standard rounding down to the nearest whole property. This provision shall be split evenly between the affordable and market homes in a development rounding to the nearest whole number.'
SC191	139	Paragraph 7.24	Amend paragraph 7.24 to read:

Mod. No.	Local Plan Page	Policy / Paragraph	Proposed Modification
			'7.24 In order to deliver a wide choice of high quality homes, widen opportunities for home ownership and create sustainable, inclusive and mixed communities, it is important that we plan for a mix of housing based on the needs of different groups in the community. The high cost of housing locally also affects the size of home that many people can afford, even if their preference would be for a larger property, and it is important to provide for everyone's needs and help create mixed and balanced communities. The Council will encourage the creation of sites for starter homes within the district so that first time buyers are given more opportunities to live in the district. Also the Council will support those people wishing to build their own homes. The private rented sector plays an essential role in the housing market. The Census 2011 identifies a tenure change to private rented of 3.1% from the Census 2001 for South Cambridgeshire. Affordability within the private sector is a major concern for the District. The increase in size of deposit required for both market and shared ownership means there is likely to be a significant demand for private rented accommodation from low to middle income households. We will support the private rented sector to grow through build to let, to meet the growing demand for rented homes as part of the market element of housing developments.'
SC192	140	After paragraph 7.27	Add new paragraph 7.27a: '7.27a Custom and self build housing is housing built or commissioned by individuals (or groups of individuals) for their own occupation. As the Local Plan allocates mainly larger housing sites, without this policy, it is likely that custom and self builders would struggle to compete for sites. In October 2015 there were 229 people registered on the South Cambridgeshire Right to Build register which had been open since January 2015. New applications now average around 10 per month. This policy helps local residents develop their own lower cost market housing, supports the local economy by providing work for local builders and tradesmen, increases the diversity of housing supply, and will facilitate innovative designs and the development of more sustainable houses.'
SC193	140	Paragraph 7.28	Amend paragraph 7.28 to read:

Mod. No.	Local Plan Page	Policy / Paragraph	Proposed Modification
			^{'7.28} Local evidence shows that in Council housing up to 41% of households include someone with a disability ¹ . This figure falls to 14.3% of private sector households of which just less than half have mobility problems. A breakdown of household composition in the district in 2011 can be read in the 'key facts' box at the start of this chapter. Building all affordable homes and 5% of private new homes to the Lifetime Homes Standard will help ensure that our housing stock will better meet the needs of all our residents. The Lifetime Homes Standard (November 2011) is a widely used national standard for ensuring that the spaces and features in new homes can readily meet or be simply adapted to meet, the needs of most people, including those with reduced mobility.' Footnote: ¹ RD/H/030 South Cambridgeshire Housing Strategy 2012-2016 page 27.
SC194	141	Policy H/9: Affordable Housing	Amend part 1 of Policy H/9 to read: '1. All developments which increase the net number of homes on a site by 3 of 11 dwellings or more, or on development sites of less than 11 units if the total floorspace of the proposed units exceeds 1,000 sqm, will provide affordable housing as follows:' Note: criteria a, b and c to part 1 are unchanged.
SC195	142	Paragraph 7.35	Amend paragraph 7.35 to read: '7.35 The Council has previously operated a threshold of 2 properties, but has raised this threshold to 3 has been raised in line with the Written Ministerial Statement of 28 November 2014, to encourage more very small scale developments to come forward development on smaller brownfield sites and to help diversify the house building sector by providing a boost to small and medium sized developers. Affordable homes should be integrated with market homes in small groups or clusters to create sustainable, inclusive and mixed communities. Note that a vacant building credit may apply to developments bringing vacant buildings on site back into lawful use or where such buildings are demolished as part of a development. If a vacant building credit is allowed the effect would be to reduce the expected affordable housing contribution from a site.'

Mod. No.	Local Plan Page	Policy / Paragraph	Proposed Modification
SC196	143	Policy H/10: Rural Exception Site Affordable Housing	Add to the end of criterion 1d of Policy H/10: 'That the affordable homes are secured for occupation by those in housing need in perpetuity. <u>Mortgagee in Possession clauses will be allowed</u> <u>where demonstrated to be necessary to enable</u> <u>development to proceed.'</u>
SC197	143	Policy H/10: Rural Exception Site Affordable Housing	Replace part 2 of Policy H/10 with: <u>'2. In order to facilitate the delivery of significant</u> <u>additional affordable housing the Council will</u> <u>consider allowing some market housing on rural</u> <u>exception sites on viability or deliverability</u> <u>grounds.'</u>
SC198	143	Paragraph 7.38	Amend paragraph 7.38 to read: '7.38 Exception sites should provide 100% affordable housing but this may not always be possible. without public subsidy. Therefore an element of market housing may be permitted on exception sites where no public subsidy is available and where changing the tenure of the affordable homes would not assist viability or properly address the local needs identified. The developer must demonstrate that the inclusion of market housing is required to enable the site to be developed primarily for affordable housing. Developers seeking to justify a lower proportion of affordable housing are required to demonstrate why a 100% affordable housing scheme is unviable and identify what level would be viable. The financial viability assessment should be prepared by the applicant. Where agreement is not reached, external consultants will be appointed to undertake a further independent viability assessment. The applicant will meet the costs of the independent assessment.'
SC199	144	Policy H/11: Residential Space Standards for Market Housing	Delete Policy H/11 (including Figure 10), the supporting text in paragraphs 7.40 and 7.41, and the definition of 'gross internal floor area' in the glossary. Replace with the following policy and supporting text: 'Policy H/11: Residential Space Standards <u>New residential units will be permitted where their gross internal floor areas meet or exceed the Government's Technical Housing Standards – Nationally Described Space Standard (2015) or successor document.</u>

Mod. No.	Local Plan Page	Policy / Paragraph	Proposed Modification
			 The standard requires that: a. the dwelling provides at least the gross internal floor area and built-in storage area set out in Figure 10; b. a dwelling with two or more bedspaces has at least one double (or twin) bedroom; c. in order to provide one bedspace, a single bedroom has a floor area of at least 7.5m² and is at least 2.15m wide; d. in order to provide two bedspaces, a double (or twin bedroom) has a floor area of at least 11.5m²; e. one double (or twin bedroom) is at least 2.75m wide and every other double (or twin) bedroom is at least 2.55m wide; f. any area with a headroom of less than 1.5m is not counted within the gross internal area unless used solely for storage (if the area under the stairs is to be used for storage, assume a general floor area of 1m² within the gross internal area); g. any other area that is used solely for storage and has a head room of 900-1500mm (such as under eaves) is counted at 50% of its floor area, and any area lower than 900mm is not counted at all; h. a built-in wardrobe counts towards the gross internal area and bedroom floor area requirements, but should not reduce the effective width of the room below the minimum widths set out above. The built-in area in excess of 0.72m² in a double bedroom and 0.36m² in a single bedroom counts towards the built-in storage requirement; i. the minimum floor to ceiling height is 2.3m for at least 75% of the gross internal area.
			Figure 10: Minimum gross internal floor areas and storage (m²) Refer to table at the end of this schedule. Notes: 1. Built-in storage areas are included within the overall gross internal areas and include an allowance of 0.5m² for fixed services or oquipment such as a bet water ordinder
			 <u>equipment such as a hot water cylinder,</u> <u>boiler or heat exchanger.</u> <u>Gross internal areas for one storey dwellings</u> <u>include enough space for one bathroom and</u>

Mod. No.	Local Plan Page	Policy / Paragraph	Proposed Modification
			 one additional WC (or shower room) in dwellings with 5 or more bedspaces. Gross internal areas for two and three storey dwellings include enough space for one bathroom and one additional WC (or shower room). Additional sanitary facilities may be included without increasing the gross internal area provided that all aspects of the space standard have been met. Where a 1 bedroom 1 person flat has a shower room instead of a bathroom, the floor area may be reduced from 39m² to 37m², as shown bracketed. Furnished layouts are not required to demonstrate compliance. Further details on how to apply the standard can be found in the Government's Technical Housing Standards – Nationally Described Space Standard (2015) or successor document. 7.40 The provision of sufficient space within new homes is an important element of good residential design and will ensure a reasonable level of residential amenity and quality of life, and that there is sufficient space, privacy and storage facilities to ensure the long term sustainability and usability of new homes. From time to time the Government may make changes to the nationally described space standards, development proposals should therefore meet or exceed the standards in place at the time of the planning application if these are different from those in Policy H/11. 7.41 Applicants should state the number of bedspaces / occupiers a home is designed to accommodate rather than simply the number of
SC201 SC202	154	Policy H/19: Provision for Gypsies and Travellers and Travelling Showpeople	Amend part 1 of Policy H/19 to read: 'Provision will be made for at least 85 permanent Gypsy and Traveller pitches between 2011 and 2031, and at least <u>11</u> 4-plots for Travelling Showpeople between 2011 and 20 <u>3116</u> , <u>as</u> indicated in the Cambridgeshire, King's Lynn & West Norfolk, Peterborough and West Suffolk Gypsy and Traveller Accommodation Assessment 2016.' Replace the last sentence of paragraph 7.59 with:

Mod. No.	Local Plan Page	Policy / Paragraph	Proposed Modification
			<u>'This planning guidance was revised in 2015, in particular revising the definition of Gypsies and Travellers for the purposes of planning.'</u>
SC203	154	Paragraph 7.60 and 7.61	particular revising the definition of Gypsies and
			Norfolk and Suffolk, to commission a new Gypsy and Traveller Accommodation Assessment (GTAA), which was completed in 2016. 7.61 Government policy requires Councils to maintain a five year land supply of Travellers sites, in a similar way to housing, and identify deliverable sites to meet the needs to meet identified for the first five years. The GTAA identified no need for Gypsy and Traveller pitches during the plan period, taking account of existing available supply. The Local Plan does not propose any further allocations.

¹ South Cambridgeshire District Council Housing Portfolio Holder meeting 13th June 2012

Mod. No.	Local Plan Page	Policy / Paragraph	Proposed Modific	ation		
			7.61a The GTAA i Travelling Showp from overcrowdir	eople Pl	ots, particu	llarly arising
			7.61b The assess not possible to de a number of hous these may meet t PPTS. Any prope be considered ac H/22. The GTAA w will be a need to the as necessary to t evidence.'	etermine seholds, he defini osals for cording vill be re monitor f	the travelli and a prop tion provid sites in the to Policies viewed reg the plan an	ing status of ortion of ed in the district will H/21 and ularly. There d review it
SC204	155	Table after Paragraph 7.60	Replace table afte Gypsy and Travell			nbridgeshire
			Period		Need for Traveller	Gypsy and Pitches
			2011 - 2016		65	
			2016 - 2021		0	
			2021 - 2026		20	
			2026 – 2031		0	
			TOTAL 2011	t o 2031	85	
			Period	Need for and Tra Pitches		Need for Travelling Showpeople Plots
			<u>2016 - 2021</u>	<u>-17</u>		<u>9</u>
			<u>2021 - 2026</u>	2		1
			<u>2026 – 2031</u>	<u>3</u>		1
			TOTAL 2016 to 2031	<u>-12</u>		<u>11</u>
			Source: Cambrid Norfolk, Peterbor and Traveller Acc	ough and commoda	d West Suf	folk Gypsy
SC205	155	Paragraph 7.64	Amend paragraph '7.64 The Needs A the immediate ne based on modelli available. The diff beyond 10 years,	Assessm ed, asse ng, and f ficulties	ent notes t ssments of the best inf in protectir	growth are ormation og forward

Mod. No.	Local Plan Page	Policy / Paragraph	Proposed Modification
			on carrying out needs assessments. Needs Assessments are reviewed periodically. There will be a need to monitor the plan and review it as necessary to take account of more up to date evidence.'
SC206	156	After Paragraph 7.65	Add new paragraph 7.65a: '7.65a In respect of those Gypsies and Travellers or Travelling Showpeople who do not lead a nomadic lifestyle according to the planning definition, South Cambridgeshire will continue to assess and plan to meet their needs, as part of its wider responsibilities to plan to meet the accommodation needs of its settled community. The Housing Act 1985 (as amended by the Housing and Planning Act 2016) includes a requirement to consider the needs of people residing in or resorting to the District with respect to the provision of sites on which caravans can be stationed, or places on inland waterways where houseboats can be moored. Policy S/13 includes a commitment to consider the implications of an assessment, including whether any site allocations should be made to meet any need identified, working with the local housing authority, through an early review of the Local Plan.'
SC207	156	Policy H/20: Gypsy and Traveller Provision at New Communities	Amend part 1 of Policy H/20 to read: '1. <u>If need is identified o</u> portunities to deliver Gypsy and Traveller sites will be sought as part of large scale new communities and significant major development sites. <u>The need and opportunities</u> <u>should be kept under review through the</u> <u>planning of future phases of such developments</u> <u>as they come forward during life of the Local</u> Plan.'
SC208	157	After Paragraph 7.69	Add new paragraph 7.69a: <u>'7.69a When applications for planning</u> permission or reserved matters approval come forward for large scale new communities or significant major development sites consideration will be made of whether there is a current need for Gypsy and Traveller site provision, and the opportunity to deliver appropriately a site or sites within that phase of the development will be reviewed.'
SC209	157	Policy H/21: Proposals for Gypsies,	Amend part 1 of Policy H/21 to read: 'Planning permission for Gypsy and Traveller

Mod. No.	Local Plan Page	Policy / Paragraph	Proposed Modification
		Travellers and Travelling Showpeople Sites on Unallocated Land Outside Development Frameworks	caravan sites and sites for Travelling Showpeople (as defined in the Government's Planning Policy for Travellers) on unallocated land outside development frameworks, and outside the Cambridge Green Belt, will only be granted where:' Note: criteria a to i are unchanged.
SC210	157	Policy H/21: Proposals for Gypsies, Travellers and Travelling Showpeople Sites on Unallocated Land Outside Development Frameworks	Add an additional part to the end of Policy H/21: 'Gypsy and Traveller sites are inappropriate development in the Green Belt. Any proposals in the Green Belt would have to demonstrate they comply with National and Local Policy regarding development in the Green Belt. If, through the application of such Policy, provision of a Gypsy and Traveller site in the Green Belt is considered acceptable in principle, the proposed development is required to comply with the criteria set out within this policy.'
SC211	158	Paragraph 7.70	Amend paragraph 7.70 to read: '7.70 This policy will be used to assess planning applications for Gypsy and Traveller pitches and Travelling Showpeople plots which come forward on sites which have not been allocated through the Local Plan, often referred to as windfall proposals. The GTAA 2016 identified that there could be additional need from existing households where need could not be appropriately assessed. Proposals for additional sites will be assessed using this policy. Applicants will need to demonstrate that they meet the definitions provided by the Government's Planning Policy for Travellers Sites.'
SC212	158	Paragraph 7.72	Add new note after paragraph 7.72: <u>'Note: The GTAA identifies a need for 9</u> <u>additional Travelling Showpeople plots in the</u> <u>next 5 years plus an additional 2 by the end of</u> <u>the plan period. This is beyond current levels of</u> <u>supply. The new need for Travelling Showpeople</u> <u>plots has arisen well into the plan making</u> <u>process and there was no need identified in the</u> <u>previous study. It is considered that the criteria</u> <u>based policy approach in Policy H/21 is a</u> <u>reasonable, pragmatic and proportionate</u> <u>response to the current situation for the Local</u> <u>Plan and the stage it has reached. It can provide</u> <u>an appropriate response to any proposals</u> <u>received to address the modest level of identified</u>

Mod. No.	Local Plan Page	Policy / Paragraph	Proposed Modification
			need. In parallel with the Local Plan process, the Council is continuing to move forward via discussions the Showmen's Guild and with neighbouring authorities to identify a site close to the strategic highway network that is sufficient to meet this modest need.'
SC213	158	Paragraph 7.73	Amend paragraph 7.73 to read: '7.73 The policy excludes land in the Green Belt. National planning policy establishes a general presumption against inappropriate development in the Green Belt. The definition of inappropriate development includes Gypsy and Traveller sites and Travelling Showpeople sites. <u>Subject to the best</u> <u>interests of the child, personal circumstances</u> <u>and unmet need are unlikely to clearly outweigh</u> <u>harm to the Green Belt and any other harm so as</u> <u>to establish very special circumstances.</u> If future need arises for affordable sites, which cannot be met
SC214	158	Paragraph 7.74	outside the Green Belt, consideration of Gypsy and Traveller caravan site provision in the Green Belt will be treated in accordance with the approach to affordable housing exceptions sites.' Amend paragraph 7.74 to read:
			'7.74 Issues of sustainability apply to Gypsy and Traveller and Travelling Showpeople sites, emphasised by government policy. National planning guidance also requires that local planning authorities <u>very</u> strictly limit new traveller site development in open countryside that is away from existing settlements.'
	Building a	Strong and Comp	
SC215	167	Paragraph 8.11	Amend paragraph 8.11 to read: '8.11 New settlements are allocated in the Local Plan for a new town at Waterbeach and a new village at Bourn Airfield. Area Action Plans (AAPs) will be prepared for both sites which will include employment provision appropriate to a town of 8,000-9,000 homes and a new village of 3,500 homes-Policies SS/5 and SS/6 require a range of uses appropriate to the new settlements including employment provision of a quantum, type and mix to meet the needs of the settlements, to be established through an Economic Development Strategy prepared in partnership with the local authority and key stakeholders.'
SC216	168	Add a new Policy E/1B:	Add a new Policy E/1B to follow paragraph 8.14:

No. Pla	Policy / Paragraph	Proposed Modification
	Cambridge Biomedical Campus Extension	 'E/1B: Cambridge Biomedical Campus Extension An extension to the Cambridge Biomedical Campus will be supported on land shown on the Policies Map for biomedical and biotechnology research and development within class B1(b) and related higher education and sui-generis medical research institutes. Proposals for development should: Create substantial and attractive landscaped edges to the western, eastern and southern boundaries retaining and reinforcing existing planting wherever possible particularly on the southern and western boundaries. Provide an appropriate landscaped setting for the Nine Wells Local Nature Reserve. and set back built development away from the south-western corner of the site. Demonstrate and incorporate suitable measures to ensure that there will be no material adverse impact on the volume, pattern of flow or water quality of the chalk springs at Nine Wells and Hobson's Brook and Conduit. Demonstrate and incorporate suitable measures to ensure that surface water flood risks can be appropriately managed and mitigated to avoid flood risks to the site and to not increase flood risks elsewhere; and to make appropriate arrangements for foul drainage and sewage disposal through the preparation of a Foul Drainage Strategy. Not include any pedestrian access from the site to the western, southern and eastern boundaries in order to minimise visitor pressures on the Nine Wells LNR. Provide suitable measures to mitigate any adverse ecological impacts, in particular any potential for increased visitor pressures on Nine Wells LNR that may arise from the development not withstanding sub-section e, and demonstrate regard for the conservation of farmland biodiversity. Have building heights which are no higher than those on the adjoining part of the Cambridge Biomedical Campus and which provide a suitable transition in reflection of

Mod. No.	Local Plan Page	Policy / Paragraph	Proposed Modification
			 the site's edge of settlement location. h. Provide high quality new public realm and open space, retaining and enhancing existing watercourses. i. Include measures to enhance access to and within the Cambridge Biomedical Campus including provision for cyclists, pedestrians, wheelchair users and people with other disabilities, and mitigate impacts on the wider road network and parking in the surrounding area. j. Connect any new clinical buildings for the Cambridge University Hospitals NHS Foundation Trust to the Addenbrooke's Hospital energy network, where feasible and viable.' Note: There are consequential amendments to Figure 6 of the Local Plan to reflect this proposed new employment allocation – see figure at the end of this schedule.
SC217	168	New supporting text to follow new Policy E/1B	Add the following supporting text to follow new Policy E/1B: '8.14a The Cambridge Biomedical Campus (CBC) is an international centre of excellence for patient care, biomedical research and healthcare education. It plays a local, regional and national role in providing medical facilities and medical research. The local plan will support its continuing development as such, and as a high quality, legible and sustainable campus. It also reinforces the existing biomedical and biotechnology cluster in the Cambridge area. 8.14b Policy S/6 'The Development Strategy to 2031' sets out a spatial strategy for the location of new employment development, the preferred location being on the edge of Cambridge, subject to the purposes of the Cambridge Green Belt. 8.14c The Employment Land Review 2012 has identified a particular need for office space in or on the edge of Cambridge. Opportunities have been identified on the northern Fringe East and through densification of the Cambridge Science Park. On the southern fringe, the delivery of development of the CBC has been brought forward by the planned relocation of Astra Zeneca to the site.

Mod. No.	Local Plan Page	Policy / Paragraph	Proposed Modification
			 8.14d The Cambridge Inner Green Belt Boundary Study (November 2015), has looked at the whole inner Green Belt including land south of the CBC. It has concluded that development south of CBC could be undertaken without significant harm to Green Belt purposes provided that it avoid rising ground near White Hill, provide a setting for Nine Wells Local Nature Reserve, provide a soft green edge to the city and that new development be no more prominent in views from elevated land to the south east than the existing buildings at Addenbrooke's. The Council considers that the need for jobs can comprise exceptional circumstances justifying a review of the Green Belt so far as this would not cause significant harm to Green Belt purposes. Whilst there is no overall shortage of employment land within South Cambridgeshire for high-tech and research and development companies and organisations, the findings of the new study provide an opportunity to allocate land for an extension to the CBC to provide high quality biomedical development on the edge of Cambridge with its locational benefits, without causing significant harm to the purposes of the Cambridge Green Belt. 8.14e Addenbrooke's Hospital is to develop a new clinical waste facility (energy from waste) to replace an existing facility which will supply energy to clinical buildings for Cambridge University Hospitals NHS Foundation Trust. Appropriate developments within the site should, therefore, seek to connect to this energy network, subject to feasibility and viability. 8.14f Cambridge University Hospitals NHS Foundation Trust (the Trust) has a strategic masterplan for the extended campus area which includes the following: key routes and street hierarchy; public realm strategy and open space; building massing; optential uses; development phasing; and sustainability. <

Mod.	Local	Policy /	Proposed Modification
No.	Plan	Paragraph	
	Page	r aragraph	
	i aye		South Cambridgeshire (2014) identifies a need to
			investigate the case for a new railway station in
			this area to serve the CBC and southern
			Cambridge. Should a need be demonstrated for a
			new station and if the preferred location is
			nearby, the layout of the site should allow for
			such provision. The development of this site
			should also take account of any proposals which
			may emerge from the City Deal A1307 corridor
			project.
			8.14i Nine Wells is a historically important site
			containing several chalk springs, which form the
			source of the Hobson Conduit. The reserve is a
			mix of woodland, scrub and water. Previously a
			SSSI (Site of Special Scientific Interest) Nine
			Wells once contained some rare freshwater
			invertebrates, however following the drought of
			1976 these were lost. Today the chalk
			watercourses are being managed with the aim of
			re-creating the conditions favourable for a
			possible re-introduction of these rare species. It
			is important that the chalk springs not be
			compromised in terms of their volume, pattern of
			flow or water quality,
			8.14j Parts of the site have been identified as
			subject to surface water flood risks. Evidence
			indicates that surface water flood risks can be
			appropriately managed and mitigated through
			the creation of a new boundary ditch around the
			eastern, southern and western site boundaries.
			The policy requires that any application will need
			to demonstrate that there will be no material
			adverse impact on the volume, pattern of flow or
			water quality of the chalk springs at Nine Wells
			and Hobson's Brook and Conduit. Measures will
			also need to be taken to minimise visitor
			pressures on the LNR from people working on
			the site. This can partly be achieved by ensuring
			there are no convenient pedestrian access links
			between the sites and also by providing high
			quality new public realm and open space on the
			development site itself.
			8.14k There is some uncertainty regarding the
			availability of access to the site. This is a matter
			which will be considered further through the
			early review of the Plan.'
SC219	169	Policy E/5:	Amend part 2 of Policy E/5 to read:
SC219	169	Policy E/5:	Amend part 2 of Policy E/5 to read:

Mod. No.	Local Plan Page	Policy / Paragraph	Proposed Modification
		Papworth Hospital	^{(2.} Only if a suitable healthcare use or uses cannot be found after the site has been marketed for healthcare for a period of no less than 2 years before the final closure and vacation of Papworth Hospital would other employment uses within the B1 Business Use Class compatible with this location in the centre of Papworth Everard be permitted.'
SC220	170	Policy E/5: Papworth Hospital	Amend criterion 3c. of Policy E/5 to read: 'c. Maintain <u>or enhance</u> the present setting of Papworth Hall; and'
SC221	170	Policy E/5: Papworth Hospital	Amend criterion 3d. of Policy E/5 to read: 'd. Preserve <u>or enhance</u> buildings on the site identified in the Papworth Everard Conservation Area Appraisal that contribute to the setting of the village and history of the site.'
SC222	171	Paragraph 8.22	Amend first sentence of paragraph 8.22 to read: 'Residential development would not be acceptable other than <u>exceptionally</u> for the conversion of any existing buildings which would not be suitable for healthcare / employment uses or which of character where it is the most appropriate use of the buildings and would make the most appropriate contribution to enhancing the historic setting of Papworth Hall.'
SC229	178	Policy E/10: Shared Social Spaces in Employment Areas	Amend the first part of Policy E/10 to read: Small scale <u>Appropriately scaled</u> leisure, eating and social hub facilities will be permitted in business parks and employment areas where:
SC231	186	Policy E/19: Tourist Facilities and Visitor Attractions	Amend criterion d. of Policy E/19 to read: 'd. The scheme is in scale with its location <u>and the</u> <u>nature of the facility it supports</u> , particularly in relation to the amount and nature of traffic generated;'
Chapter 9	: Promotii	ng Successful Com	nmunities
SC235	194	Policy SC/1:	Amend Policy SC/1 to read:

Mod. No.	Local Plan Page	Policy / Paragraph	Proposed Modification
		Allocation for Open Space	 '1. Extensions to existing recreation grounds: a. Land east of recreation ground, Over - 2.19 ha. b. Land east of Bar Lane, Stapleford and west of the access road to Green Hedge Farm - 1.42 ha. c. Land north of Hatton's Road, Longstanton - 2.65 ha. d. Land north of recreation ground, Swavesey - 2.16 ha. e. Land at Grange Field, Church Street, Great Shelford - 2.5 ha. f. Land north of former EDF site, Ely Road, Milton - 3.1 ha.'
SC237	194	Paragraph 9.4	Add new sentence to end of paragraph 9.4 to read: <u>'Where other shortages may exist or arise during</u> <u>the plan period, Parish Councils have the option</u> <u>of preparing Neighbourhood Plans. These</u> <u>provide a further means of achieving open space</u> <u>allocations in parishes to meet local needs,</u> <u>particularly given the circumstances of site</u> <u>delivery and maintenance arrangements that are</u> <u>typical in South Cambridgeshire Parishes.'</u>
SC239	195	Policy SC/3: Protection of Village Services and Facilities	Amend part 1 of Policy SC/3 to read: '1. Planning permission will be refused for proposals which would result in the loss of a village service, including village pubs, shops, post offices, banks and building societies, community buildings, and meeting places, sports venues, cultural buildings, places of worship or health facilities, where such loss would cause an unacceptable reduction in the level of community or service provision in the locality.'
SC242	198	After Paragraph 9.10	Add new paragraph 9.10a: <u>'9.10a Reflecting Planning Practice Guidance, the</u> <u>Council will not seek tariff style Section 106</u> <u>contributions for general off site infrastructure</u> <u>improvements from sites under 10 dwellings</u> <u>(and which have a combined gross floor space of</u> <u>no more than 1,000sgm). If, through consultation,</u>

Mod. No.	Local Plan Page	Policy / Paragraph	Proposed Modification
			a service or facility provider identifies a particular requirement arising directly from a development and which necessary to mitigate the impact of that development, it would be legitimate to secure a financial contribution towards its provision or (where an existing infrastructure item) its improvement / upkeep.'
SC245	199	After proposed Paragraph 9.13a	Add new paragraph 9.13b: <u>'9.13b With regard to provision for sports</u> <u>facilities, the Council has worked with</u> <u>Cambridge City Council and Sport England to</u> <u>develop two sports strategies: a Playing Pitch</u> <u>Strategy 2015-2031 for grass and all weather</u> <u>pitches covering both areas; and an Indoor</u> <u>Sports Facility Strategy 2015-2031 to guide</u> <u>future provision of indoor sports halls,</u> <u>swimming pools and outdoor cycling facilities to</u> <u>serve existing and new communities in</u> <u>Cambridge and South Cambridgeshire. In line</u> <u>with the Framework, the strategies assess</u> <u>existing facilities, the future need for sport and</u> <u>active recreation facilities, and opportunities for</u> <u>new provision. The Playing Pitch Strategy and</u> <u>Indoor Sports Facility Strategy take into account</u> <u>planned growth to 2031. Where large windfall</u> <u>sites come forward, which have not been</u> <u>accounted for in the strategies, applicants</u> <u>should provide a sports strategy (also known as</u> <u>a facilities development plan) setting out the</u> <u>details of specific facilities to be developed, the</u> <u>rationale and need for these. The process will</u> <u>involve consultation with Sport England and the</u> <u>relevant National Governing Bodies for sport.</u> ²
SC247	199	Paragraph 9.18	Amend paragraph 9.18 to read:
			'9.18 In the absence of policies in the Plan, should any proposals subsequently come forward they would be considered on an exceptional basis on the evidence at the time , and if. If proposed in the Green Belt <u>it</u> would have to <u>comply with the</u> <u>national policy and local plan policy regarding</u> <u>Green Belt</u> , <u>demonstrate there is a need</u> <u>amounting to exceptional circumstances, and</u> <u>they It would also have to</u> comply with the National Planning Policy Framework ¹ , and in particular the sequential approach to town centre uses, and other policies in the Local Plan.'

Mod. No.	Local Plan Page	Policy / Paragraph	Proposed Modification
			Footnote: ¹ RD/NP/010 National Planning Policy Framework
SC248	199	Before Policy SC/5 Hospice Provision	Amend the heading before Policy SC/5 to read: <u>'Hospice Community Healthcare Facility</u> Provision'
SC249	199	Policy SC/5: Hospice Provision	Amend Policy SC/5 to read: 'Policy SC/5: Hospice Community Healthcare Facility Provision Proposals for Hospices Community healthcare facilities will be supported within development
SC250	200	Paragraph 9.19	frameworks.' Replace paragraph 9.19 with: '9.19 <u>Community healthcare facilities provide a</u> range of care services designed to support patients in the community and who might previously have been treated as inpatients or day patients in hospital. The Council would be supportive of appropriately located and scaled proposals which will be assessed using relevant Local Plan policies. Proposals within the Green Belt would have to demonstrate very special circumstances, in particular why they were unable to locate outside the Green Belt.'
SC251	201	Policy SC/7: Outdoor Play Space, Informal Open Space and New Developments	 Amend Policy SC/7 and supporting text to read: '1. All housing developments will contribute towards Outdoor Playing Space (including children's play space and formal outdoor sports facilities), and Informal Open Space to meet the need generated by the development in accordance with the <u>following</u> <u>minimum</u> standards: in Policy SC/8. <u>a. Outdoor play space, informal open space</u> and allotments and community allotments: 3.2 <u>hectares per 1,000 people comprising:</u> <u>Outdoor Sport 1.6 ha. per 1,000 people</u> <u>Open Space 1.2 ha. per 1,000 people</u> <u>Allotments and community orchards 0.4</u> <u>ha. per 1,000 people</u> <u>b. Subject to the needs of the development the</u> <u>open space requirement will consist of:</u> <u>iv. Formal Children's Play Space 0.4 ha. per</u> <u>1,000 people</u> <u>v. Informal Children's Play Space 0.4 ha. per</u> <u>1,000 people</u>

Mod. No.	Local Plan Page	Policy / Paragraph	Proposed Modification
			vi. Informal Open Space 0.4 ha. per
			 <u>1,000 people</u> 2. Only family dwellings of two or more bedrooms will be required to contribute to the provision of Children's Play Space.
			3. Housing provision consisting of Sheltered housing, Extra Care housing, and residential and nursing homes will not be required to provide Outdoor Play Space except Informal Open Space.
			4. Where appropriate, provision will be on-site so that provision is integrated into the development and benefits to the health and wellbeing of new residents are maximised, guided by Figure 11. However, an appropriate contribution will be required for "off-site" provision of the types of space not provided on-site. This may <u>be for</u> new facilities and/or improvements to existing facilities. <u>On individual sites</u> <u>negotiation may take place on the types of space</u> <u>provided on site, taking account of the needs of</u> <u>the area, existing provision and any identified</u> <u>deficiencies in provision.</u>
			5. In developments of less than 10 homes, it is expected that only the Informal Open Space element will be provided on-site. Where an individual phase comprises 10 or fewer dwellings, but will form part of a larger scheme exceeding that total, a proportional contribution to future on-site provision will be required.
			6. Depending on the nature of provision, contributions may also be required to meet maintenance and/or operating costs either as pump priming or in perpetuity.
			7. Where on-site provision is required, the Council may seek the option of a commuted capital sum to construct the facility. In these circumstances, a serviced site (as appropriate for the facility concerned) will be transferred to the Council free of charge by the developer.'
			9.23 The NPPF (paragraph 73) addresses the importance that access to open space has to the health and wellbeing of a community. It states that local authorities should set locally derived standards for the provision of open space, sports and recreational facilities after they have assessed the quantity and quality of what is available within their

Mod. No.	Local Plan	Policy / Paragraph	Proposed Modification
	Page		
			area.
			9.23a The Council carried out an assessment of
			open space, sports and recreation facilities
			across the district (Recreation and Open Space
			Study, 2013). This includes an audit of the
			quality, quantity and accessibility of existing
			facilities and an assessment of future needs, with input from stakeholders including parish
			councils, sports clubs, and sports governing
			bodies. In 2016 South Cambridgeshire District
			Council and Cambridge City Council in
			partnership with Sport England, completed two
			sports strategies: a Playing Pitch Strategy 2015-
			2031 for grass and all weather pitches covering
			both areas; and an Indoor Sports Facility
			Strategy 2015-2031 to guide future provision and management of indoor sports halls, swimming
			pools and outdoor cycling facilities to serve
			existing and new communities in Cambridge and
			South Cambridgeshire. In line with the NPPF, the
			strategies set out to assess existing facilities.
			the future need for sport and active recreation
			facilities, and opportunities for new provision.
			These strategies will need to be taken into account when considering future provision.
			account when considering future provision.
			9.23b The standards within this policy are
			expressed as minimum standards. Whether open
			space provision is required in excess of the
			minimum standards will be determined having regard to the particular considerations to which a
			development proposal gives rise, including the
			needs of the area, existing provision and any
			identified deficiencies.
			9.23c Policies in adopted Area Action Plans
			provide specific guidance for the areas that they
			cover, which are defined on the Policies Map.
			Policy LP/1 identifies where policies of the Local
			Development Framework referred to in adopted
			Area Action Plans are superseded by policies of
			this Local Plan. Paragraph D10.2 of the
			Northstowe Area Action Plan refers to district
			wide standards set out in policy SF/11 of the Development Control Policies DPD. This policy is
			superseded by this Local Plan Policy.
			9.24 The villages of South Cambridgeshire and the
			parts of the district on the edge of Cambridge have a
			range of sports pitches and pavilions, children's play
			spaces, and informal open spaces suitable for play

Mod. No.	Local Plan Page	Policy / Paragraph	Proposed Modification
			and for activities such as dog walking. These are primarily owned and operated by parish councils, although the use of management companies is becoming more common within new developments. Access to good quality open space and children's play facilities has significant benefits for community health and wellbeing. It is important that new developments provide new open spaces or contribute to the improvement of existing facilities to address the new needs generated. Depending on the scale of the development there is a hierarchy of open space provision. Larger schemes will be expected to provide for more types of open space.
			9.25 Allotments and community orchards are important and valued forms of green space and should be included in new housing developments. Allotments provide fresh local fruit and vegetables as well as invaluable exercise and encourage a healthier life style. Orchards provide a range of benefits, including biodiversity, landscape enhancement, fruit for local communities and are a catalyst for the community to come together. The Council is supporting local people to establish or restore community orchards. It is important to ensure more of these areas are developed or conserved in a similar way as allotments have developed over time. <u>New areas of allotments and community</u> <u>orchards form important community assets and are well used. The standard stated in the policy is equivalent to 32 allotments per 1,000 households.</u>
			9.26 The Council secures the provision of, or funding for, open space for all residential development to meet the needs generated. On-site provision is preferable, where practicable, to provide accessible spaces integral to the development close to where people live. Generally smaller developments can only deliver informal open space or play areas, whilst larger sites are capable of delivering a wider range of spaces, including sports pitches. Contributions for off-site provision will be sought, whether via a planning obligation or through a Community Infrastructure Levy. <u>The approach to tariff style</u> <u>contributions outlined in paragraph 9.10a will</u> <u>also apply to this policy.</u>
			9.27 On individual sites negotiation may take place on the types of space provided on-site, taking account of the needs of the area, existing provision and any identified deficiencies in provision.

Mod. No.	Local Plan Page	Policy / Paragraph	Proposed Modification
			9.28 Figure 11 below provides a guide for when on- site provision will be sought. This means direct provision of a space or facility within the agreed development site boundary. On individual sites negotiation may take place on the types of space provided on-site, taking account of the needs of the area, existing provision and any identified deficiencies. <u>Regard should also be made to the</u> <u>Playing Pitch Strategy and Indoor Sports</u> <u>Facilities Strategy.</u>
			Figure 11: Guide for On-site Provision of Open Space [no change]
			 9.28a It is important that there is provision made for open space that meets all the different needs of a community across the age ranges from play areas for toddlers to tranquil informal spaces with seating for older people to enjoy. Such open space will be designed carefully within a development so that the green spaces are fit for purpose and areas with potentially noisy uses such as playing fields for team sports will not cause disturbance and that children's play areas are within sight of housing so that they are a safe environment in which children can play. 9.29 Further guidance on the quantity, quality, and accessibility of open space will be provided in an Open Space Supplementary Planning Document (SPD). 9.30 Other forms of larger open space are also important resources for local people, such as country parks; and access to the countryside for leisure is also valuable to health and wellbeing. The
			provision of green infrastructure is dealt with in Chapter 6: Protecting and Enhancing the Natural and Historic Environment – Policy NH/6: Green
SC252	204	Policy SC/8: Open Space	Infrastructure.' Delete Policy SC/8 and its supporting text at paragraphs 9.31 to 9.33:
		Standards	<u> 'Open Space Standards</u>
			Policy SC/8: Open Space Standards
			1. The minimum standard for outdoor play space, informal open space and allotments and community allotments is 3.2 hectares per 1,000 people comprising:

Mod. No.	Local Plan Page	Policy / Paragraph	Proposed Modification
			a. Outdoor Sport — 1.6 ha. per 1,000 people b. Open Space per 1,000 people c. Allotments and community orchards — 0.4 ha. per 1,000 people
			2. Subject to the needs of the development the open space requirement will consist of: d. Formal Children's Play Space
			9.31 The Council has carried out an assessment of open space, sports and recreation facilities across the district. This includes an audit of the quality, quantity and accessibility of existing facilities and an assessment of future needs, with input from stakeholders including parish councils, sports clubs, and sports governing bodies. The standards are set out in the policy which will provide for the future needs of the district.
			9.32 It is important that there is provision made for open space that meets all the different needs of a community across the age ranges from play areas for toddlers to tranquil informal spaces with seating for older people to enjoy. Such open space will be designed carefully within a development so that the green spaces are fit for purpose and areas with potentially noisy uses such as playing fields for team sports will not cause disturbance and that children's play areas are within sight of housing so that they are a safe environment in which children can play.
			9.33 New areas of allotments and community orchards form important community assets and are well used. The standard stated in the policy is equivalent to 32 allotments per 1,000 households.'
SC253	205	Policy SC/9: Protection of Existing Recreation Areas, Allotments and	Amend Policy SC/9 to read: 'Policy SC/9: Protection of Existing Recreation Areas, <u>Playing Fields</u> , Allotments and Community Orchards
		Community	Planning Permission will not be granted for

Mod. No.	Local Plan	Policy / Paragraph	Proposed Modification
NO.	Page	Taragraph	
		Orchards	 proposals resulting in the loss of land or buildings providing for recreational use, playing fields or for the loss of allotments or community orchards except where: a. They would be replaced by an area of equivalent or better quantity and quality and in a suitable location; or b. The proposed development includes provision of open space, or sports and recreation facilities of sufficient benefit to outweigh the loss; or c. An excess of provision in quantitative and qualitative terms is clearly demonstrated in all the functions played by the land or buildings to be lost, taking into account potential future demand and in consultation with local people and users. d. Where replacement open space is to be provided in an alternative location, the replacement site / facility must be fully available for use before the area of open space to be lost can be redeveloped.'
SC260	211	Paragraph 9.57	Add after the first sentence in paragraph 9.57: 'NPPF paragraph 124 requires that planning policies should sustain compliance with and contribute towards EU limit values or national objectives for pollutants, taking into account the presence of Air Quality Management Areas and the cumulative impacts on air quality from individual sites in local areas. Planning decisions should ensure that any new development in Air Quality Management Areas is consistent with the local Air Quality Action Plan.'
Chapter 1	0: Promotii	ng and Delivering	Sustainable Transport and Infrastructure
SC265	223	Policy TI/3: Parking Provision	 Amend part 1 of Policy TI/3 to read: 1. 'Car and cycle parking provision should be provided through a design-led approach in accordance with the <u>indicative</u> standards set out in Figure 12. <u>Cycle parking should be provided</u> to at least the minimum standards set out in

Mod. No.	Local Plan Page	Policy / Paragraph	Proposed Modification
SC266	225	Figure 12: Parking Provision	Figure 12.' Amend the indicative car parking standard for A2 Uses to read: '1 space per 2 <u>5</u> m ² '
SC268 a/b/c	231	After Paragraph 10.33	 SC268a - Add a new section after paragraph 10.33: 'Air Safeguarding Zones 10.33a Applications for development within Cambridge Airport's Air Safeguarding Zones (shown in Figure 12a) will be the subject of consultation with the operator of the airport and the Ministry of Defence. Restrictions in height, or changes to the detailed design of development may be necessary to mitigate the risk of aircraft accident and maintain the operational integrity of the airport. 10.33b The purpose of airport safeguarding is to take the measures necessary to ensure the safety of aircraft, their passengers and crew while taking off or landing or while flying in the vicinity of Cambridge Airport. This is achieved by assessing proposed development so as to: protect the air through which aircraft fly; protect the integrity of radar and other electronic aids to air navigation; protect visual aids, such as approach and runway lighting, by preventing them from being obscured, or preventing them installation of other lights; and avoid any increase in the risk to aircraft of a birdstrike. 10.33c A similar Aerodrome Safeguarding Zone applies to the Imperial War Museum Duxford (shown in Figure 12b). Applications for development within Duxford's Air Safeguarding Zones will be the subject of consultation with the aerodrome operator.' SC268b – Add new Figure 12a: Cambridge Airport Air Safeguarding Zones SC268c - Add new Figure 12b: Imperial War Museum Duxford Air Safeguarding Zones <i>Refer to figures at the end of this schedule</i>.

Mod. No.	Local Plan Page	Policy / Paragraph	Proposed Modif	ication	
SC270	234	After paragraph 10.42	<u>'There are some</u> contributions wi planning practic	ph 10.42a to reac forms of develo ill not be sought e guidance. The -build housing s s.'	pment where as set out in se include
SC272	237	After Paragraph 10.52	current shortfall secondary scho This need will be to serve the eas three Councils y	of this on-going (to 2021) of at le ol places has be	east 1,050 (7FE) en identified. econdary school bridge, and the ork together to
Appendic		After Arrender			n aline A
SC273	258	After Appendix A: Supporting Studies and Evidence Base		ndix Aa after Appe	
SC274	263	After Appendix B: Local Plan – Superseded Documents and Policies	<u>'Appendix Ba: L</u> Policies referred		nt Framework
			Reference in AAPPolicy NS/7: Northstowe HousingAffordable Housing, subsection 6Paragraph D3.8Supporting Policy NS/7: Northstowe Housing	Local Development Framework Policy referred to Policy HG/3: Affordable Housing Development Control Policies DPD Policy HG/2: Housing Mix Development Control Policies DPD	Replacement Local Plan PolicyPolicy H/9: Affordable HousingPolicy H/8: Housing Mix

Mod. No.	Local Plan	Policy / Paragraph	Proposed Modif	ication	
	Page		Paragraph	Policy HG/3:	<u>H/9:</u>
			<u>D3.9</u>	Affordable Housing	Affordable Housing
			supporting Policy NS/7: Northstowe	<u>Development</u> Control	
			Housing	Policies DPD	Policy S/5:
			Paragraph D4.3	Policy ST/8: Employment Provision	Provision of New Jobs and
			supporting Policy NS/8: Northstowe Employment	<u>Core Strategy</u> <u>DPD</u>	<u>Homes</u>
			Paragraph D5.12	Policy SF/6: Public Art and New	Policy HQ/2: Public Art and New
			supporting Policy NS/9:	<u>Development</u>	<u>Development</u>
			<u>Community</u> <u>Services,</u> <u>Facilities,</u>	Development Control Policies DPD	
			Leisure, Arts and Culture		
			Policy NS/11: Alternative	Development Control	<u>Policy Tl/3:</u> Parking
			<u>Modes</u>	Policies DPD	Provision
			Car and Cycle Parking Standards,		
			subsection 10	Troval	Policy TI/3:
			<u>Paragraph</u> <u>D6.14</u>	<u>Travel</u> <u>Chapter of</u> <u>the</u>	Parking Provision
			supporting Policy NS/11:	Development Control	
			<u>Alternative</u> <u>Modes</u>	Policies DPD	
			<u>Paragraph</u> <u>D6.21</u>	Development Control Policies DPD	<u>Policy Tl/3:</u> <u>Parking</u> <u>Provision</u>
			supporting Policy NS/11: Alternative		
			Modes Paragraph	Policy CH/2:	Policy NH/14:
			<u>D9.1</u>	<u>Archaeologic</u> al Sites	Heritage Assets
			supporting Policy NS/18:	<u>Development</u>	

Mod. No.	Local Plan Page	Policy / Paragraph	Proposed Modif	ication	
			<u>Use of</u> Existing Buildings	Control Policies DPD	
			<u>Paragraph</u> D10.2	Policy SF/11: Open Space Standards	Policy SC/8: Open Space Standards
			supporting Policy NS/19: Public Open Space and Sports Provision	<u>Development</u> <u>Control</u> <u>Policies DPD</u>	
			Paragraph D10.11	Development Control Policies DPD	Policy SC/8: Open Space Standards
			supporting Policy NS/19: Public Open Space and Sports Provision		
			Paragraph D10.15	Policy SF/11: Open Space Standards	Policy SC/8: Open Space Standards
			supporting Policy NS/19: Public Open Space and Sports Provision	<u>Development</u> <u>Control</u> <u>Policies DPD</u>	
			Paragraph D13.4 supporting Policy NS/23: An Exemplar	Policy NE/3: Renewable Energy Technologies in New Development	Policy CC/3: Renewable and Low Carbon Energy in New
			in Sustainability	Development Control Policies DPD	<u>Development</u> <u>S</u>
			Paragraph D13.9	Policy NE/1: Energy Efficiency	No replacement policy in the
			supporting Policy NS/23: An Exemplar in Sustainability	Development Control Policies DPD	<u>Local Plan.</u>
			Paragraph D13.9	Policy DP/1: Sustainable Development	Policy CC/6: Construction Methods

Mod. No.	Local Plan Page	Policy / Paragraph	Proposed Modif	ication	
			supporting Policy NS/23: An Exemplar in Sustainability Paragraph	(subsection 1e) Development Control Policies DPD Policy DP/4:	Policy Tl/8:
			<u>E2.1</u>	Infrastructure and New Development S Development	Infrastructure and New Development S
				<u>Control</u> Policies DPD	
			Cambridge East	AAP	
			Reference in <u>AAP</u>	Local Development Framework Policy referred to	Replacement Local Plan Policy
			Paragraph D3.11	Development Control Policies DPD	Policy H/9: Affordable Housing
			<u>supporting</u> <u>Policy CE/7:</u> <u>Cambridge</u> East Housing		
			Cambridge Sout	hern Fringe AAF	2
			Reference in <u>AAP</u>	Local Development Framework Policy referred to	Replacement Local Plan Policy
			Policy CSF/7: Trumpington West Housing	Policy HG/3: Affordable Housing	Policy H/9: Affordable Housing
			Affordable Housing, subsection 5 Paragraph	Development Control Policies DPD Policy HG/2:	Policy H/8:
			<u>D2.7</u> supporting	<u>Housing Mix</u> Development	Housing Mix

Mod. No.	Local Plan Page	Policy / Paragraph	Proposed Modif	ication	
			Policy CSF/7: Trumpington West Housing	Control DPD	
			Paragraph D2.8	Policy HG/3: Affordable Housing	Policy H/9: Affordable Housing
			supporting Policy CSF/7: Trumpington West Housing	<u>Development</u> <u>Control</u> <u>Policies DPD</u>	
			Paragraph D3.3	Policy ET/1: Limitations on the	Policy E/11: Large Scale Warehousing
			supporting Policy CSF/8: Employment	Occupancy of New Premises in South Cambridgeshi re	and Distribution Centres
				Development Control Policies DPD	
			Paragraph D4.12	Policy SF/6: Public Art and New	Policy HQ/2: Public Art and New
			supporting Policy CSF/9: Community Services, Facilities, Leisure, Arts and Culture	Development Development Control Policies DPD	<u>Development</u>
			Paragraph D8.5 supporting Policy CSF/16: Archaeology at Trumpington West	LDF Development Control Policies	Policy NH/14: <u>Heritage</u> <u>Assets</u>
			Paragraph D12.3 supporting Policy CSF/21: An Exemplar	DevelopmentPrinciplesand NaturalEnvironmentChapters ofDevelopmentControl	Policy CC/6: Construction Methods

Mod. No.	Local Plan Page	Policy / Paragraph	Proposed Modif	ication	
			in Sustainability	Policies DPD	
			Paragraph E1.11 supporting Policy CSF/22: Construction Strategy	Policy DP/1: Sustainable Development Development Control Policies DPD	Policy CC/6: Construction Methods
			<u>Paragraph</u> <u>E2.1</u>	Policy DP/4: Infrastructure and New Development S Development Control Policies DPD	Policy TI/8: Infrastructure and New Development S
SC275	263	After Appendix B: Local Plan – Superseded Documents and Policies	Local Green Space (Note: the sites w text are proposed Space, and would Plan) Appendix Bb: Li (shown on the P NH/12-001 - Land NH/12-002 - Land NH/12-003 - Land NH/12-005 - Rec NH/12-006 - Land NH/12-007 - Land	ce sites. which are shown in to no longer be L d not be listed in t <u>ist of Local Gree</u> <u>Policies Map</u> d north of Almor d cast of Acorn / d north of Apple age Green, Bar H reation Ground, d north of Little I d south of Viking tments, south of ad, Bar Hill irch Close Nature es Close, Barton	Local Green he adopted Local n Space Sites nd Grove, Bar Hill Avenue, Bar Hill Avenue, Bar Hill Headow, Bar Hill Bar Hill Weadow, Bar Hill Gar Hill Saxon Way, Bar May, Bar Hill Gar Hill Saxon Way, Bar May, Bar Hill ng each side of e Reserve,

Mod.	Local	Policy /	Proposed Modification
No.	Plan	Paragraph	
	Page		
			NH/12-014 - Elbourn Way North, Bassingbourn
			NH/12-015 - Fortune Way, Bassingbourn
			NH/12-016 - The Rouses, Bassingbourn
			NH/12-017 - Ford Wood, Bassingbourn
			NH/12-018 - Recreation Ground, Bassingbourn
			NH/12-019 <u>a</u> - Hall Close Playground (inside Village Boundary), Bourn
			NH/12-019b - Hall Close Playground (outside
			Village Boundary), Bourn
			NH/12-020 - Hall Close Green, Bourn
			NH/12-021 - Jubilee Recreation Ground, Bourn
			NH/12-022 - Camping Close, Bourn
			NH/12-023 - Access to Camping Close, Bourn
			NH/12-024 - Caldecote, Recreation Ground
			NH/12-025 - Land north of Jeavons Lane, north of
			Monkfield Way, Cambourne
			NH/12-026 - Land south of Jeavons Wood
			Primary School, Cambourne
			NH/12-027 - Cambourne Recreation Ground,
			Back Lane, Cambourne
			NH/12-028 - Land east of Sterling Way,
			Cambourne
			NH/12-029 - Land east of Sterling way, north of
			Brace Dein, Cambourne
			NH/12-030 - Land north of School Lane, west of
			Woodfield Lane, Cambourne
			NH/12-031 - Land east of Greenbank, Cambourne NH/12-032 - Land north of School Lane, west of
			Broad Street, Cambourne
			NH/12-033 - Cambourne Recreation Ground,
			Back Lane, Cambourne
			NH/12-034 - Land north of Great Common Farm.
			west of Broadway, Cambourne
			NH/12-035 - Large areas within village and
			around edge of village, Cambourne
			NH/12-035a - Sirius Lake
			NH/12-035b - Wamping Willow Lake
			NH/12-035c - Crow Hill (Country Park)
			NH/12-035d - Land around the west and north
			west
			NH/12-035e - Oaks Wood (Eco Park)
			NH/12-035f - South of A428
			<u>NH/12-035g - Pitches next to Cambourne Sports</u>
			Centre NH/12-036 - Honeysuckle Close and Hazel Lane
			green space, Cambourne
			NH/12-037 - The Old Market Place, Caxton
			NH/12-038 - Land South of Barton Road,
			Comberton
			NH/12-039 - All Saints Church, Cottenham
			NH/12-040 - Broad Lane - High Street Junction,
			Cottenham

Mod.	Local	Policy /	Proposed Modification
No.	Plan	Paragraph	
	Page		
			NH/12-041 - Land at Victory Way, Cottenham
			NH/12-042 - Cemetery, Cottenham
			NH/12-043 - Orchard Close, Cottenham
			NH/12-044 - Coolidge Gardens, Cottenham
			NH/12-045 - South of Brenda Gautry Way,
			Cottenham
			NH/12-046 - Dunstall Field, Cottenham
			NH/12-047 - West of Sovereign Way, Cottenham
			NH/12-048a - Old Recreation Ground, Cottenham
			NH/12-048b - Broad Lane Amenity Area,
			Cottenham
			NH/12-049a - Recreation Ground and Playing
			Fields, Cottenham
			NH/12-049b - Allotments, Cottenham
			NH/12-050 - Land in front of Village College, Cottenham
			NH/12-051 - Fen Reeves Wood, Cottenham
			NH/12-051 - Fen Reeves wood, Cottenham
			NH/12-052 - Les King Wood, Cottenham
			NH/12-054 - Village Green, Dry Drayton
			NH/12-055 - Greenacres, Duxford
			NH/12-056 - End of Mangers Lane, Duxford
			NH/12-057 - Allotments, Elsworth
			NH/12-058 - Fardells Lane Nature Reserve,
			Elsworth
			NH/12-059 - Grass Close, Elsworth
			NH/12-060 - Glebe Field, Elsworth
			NH/12-061 - Grounds of Low Farm, Elsworth
			NH/12-062 - Field between Brockley Road and
			Brook Street, Elsworth
			NH/12-063 - Land at south end of Brook Street,
			Elsworth
			NH/12-064 - Land at Fardell's Lane, Elsworth
			NH/12-065 - Village Green, Eltisley
			NH/12-066 - Allotments for Labouring Poor,
			Eltisley
			NH/12-067 - Pocket Park, Eltisley
			NH/12-068 - Paddock, Ditton Lane at the junction with High Ditch Road, Fen Ditton
			NH/12-069 - Village Green, Fen Ditton
			NH/12-009 - Village Green, Fen Ditton
			NH/12-070b – Allotments, Foxton
			NH/12-071 - The Green, Foxton
			NH/12-072 - Dovecote Meadow, Foxton
			NH/12-073 - Green Area on Station Road, Foxton
			NH/12-074 - Field between Cox's Drove, Cow
			Lane and Land adjacent the Horse Pond,
			Fulbourn
			NH/12-075 - Victorian garden, Fulbourn
			NH/12-076a - Log Field, Gamlingay
			NH/12-076b - The Horse Paddocks, Gamlingay
			NH/12-076c - Lupin Field, Gamlingay

Mod.	Local	Policy /	Proposed Modification
No.	Plan	Paragraph	
	Page		
			NH/12-077 - Middle of Magna Close, Great
			Abington
			NH/12-078 - Recreation Ground, Guilden Morden
			NH/12-079 - The Craft, Guilden Morden
			NH/12-080 - Church Meadow, Guilden Morden
			NH/12-081 - Land between Swan Lane and Pound
			Green, Guilden Morden
			NH/12-082 - Pound Green, Guilden Morden
			NH/12-083 - Thompsons Meadow, Guilden
			Morden
			NH/12-084 - Play area adjacent to the Church,
			Hardwick
			NH/12-085 - Recreation ground in Egremont
			Road, Hardwick
			NH/12-086 - Recreation Ground, Harston
			NH/12-087a - Welhouse Meadow, Haslingfield
			NH/12-087b – Wood, Haslingfield
			NH/12-087c – Village Green, Haslingfield
			NH/12-087d – The Manor House, Haslingfield
			NH/12-088 - Willow Way Recreation Ground,
			Hauxton
			NH/12-089 - East of New Road, Impington
			NH/12-090 - Ickleton, Village Green (opposite the
			church)
			NH/12-091 - Driver's Meadow, Ickleton
			NH/12-092a - Village Green, Kingston
			NH/12-092b - The Green, Kingston
			NH/12-093 - Field Road Green, Kingston NH/12-094a - Village Orchard, Kingston
			NH/12-094b – Rectory Lane, Kingston
			NH/12-095 - Playground, Kingston
			NH/12-096 - Recreation Ground, Linton
			NH/12-097 - Village Green (Camping Close),
			Linton
			NH/12-098b – Land at Church Lane, Linton
			NH/12-099 - Village Green, Litlington
			NH/12-100 - St. Peters Hill, Litlington
			NH/12-101 - Recreation Ground, Litlington
			NH/12-102 - Scout Camp Site, Church Lane, Little
			Abington
			NH/12-103 - Bowling Green, High Street, Little
			Abington
			NH/12-104 - Meadows, Bancroft Farm, Little
			Abington
			NH/12-105 - Camping Close, Camping Field, Little
			Shelford
			NH/12-106 - Recreation Ground, Little Wilbraham
			NH/12 -107a – Recreation Ground, Lolworth
			NH/12-107b – Allotments and orchard, Lolworth
			NH/12-108 - Allotments, The Moor, Melbourn
			NH/12-109a - New Recreation Ground, The Moor,
			<u>Melbourn</u>

Mod.	Local	Policy /	Proposed Modification
No.	Plan	Paragraph	
	Page	- .	
			NH/12-109b - Millennium Copse, The Moor,
			Melbourn
			NH/12-110 - Old Recreation Ground, The Moor,
			Melbourn
			NH/12-111 - Recreational Green, Armingford
			Cresent, Melbourn
			NH/12-112 - Recreational Green, Russet Way,
			Melbourn
			NH/12-113 - Recreational Green and wood,
			Worcester Way, Melbourn
			NH/12-114 - The Cross, High Street, Melbourn
			NH/12-115 - Stockbridge Meadows, Dolphin Lane,
			Melbourn
			NH/12-116 - Recreational Green, Clear Crescent, Melbourn
			NH/12-117 - Play Park, Clear Crescent, Melbourn
			NH/12-118 - Recreational Green, Elm Way,
			Melbourn
			NH/12-119 - Recreational Green, Beechwood
			Avenue, Melbourn
			NH/12-120 - Recreational Green, Greengage Rise,
			Melbourn
			NH/12-121 - Recreational Green, Chalkhill
			Barrow, Melbourn
			NH/12-122 - Land between Worcester Way and
			Armingford Crescent, Melbourn
			NH/12-123 - Recreation Ground, Meldreth
			NH/12-124 - Flambards Green, Meldreth
			NH/12-125 - Chapel Orchard, Orwell
			NH/12-126 - Allotments at Fishers Lane, Orwell
			NH/12-127 - Chapel Orchard Allotments, Orwell
			NH/12-128 - Glebe Field, behind St Andrews
			Church, Orwell
			<u>NH/12-129 - Recreation Ground, Town Green</u> Road, Orwell
			NH/12-130 - Station Road/Turn Lane, Over
			NH/12-130 - Station Road/Turn Lane, Over
			NH/12-132 - Wood behind Pendragon Hill,
			Papworth Everard
			NH/12-133 - Jubilee Green, Papworth Everard
			NH/12-134 - Baron's Way Wood, Papworth
			Everard
			NH/12-135a - Rectory Woods (inside Village
			Boundary), Papworth Everard
			NH/12-135b - Rectory Woods (outside Village
			Boundary), Papworth Everard
			NH/12-136 - Meadow at western end of Church
			Lane, Papworth Everard
			NH/12-137a - Summer's Hill Open Space (inside
			Village Boundary), Papworth Everard
			NH/12-137b - Summer's Hill Open Space (outside
			Village Boundary), Papworth Everard

Mod.	Local	Policy /	Proposed Modification
No.	Plan	Paragraph	
	Page		
			NH/12-138a - Papworth Hall, Papworth Everard
			NH/12-138b - Papworth Hall (small finger of land),
			Papworth Everard
			NH/12-139 - Village Playing Field, Papworth
			Everard
			NH/12-140 - Challis Garden, Mill Lane, Sawston NH/12-141 - The Spike Playing Field, South
			Terrace, Sawston
			NH/12-142 - Mill Lane Recreation Ground,
			Sawston
			NH/12-143 - Millennium Copse, Sawston
			NH/12-144 - Butlers Green, Sawston
			NH/12-145 - Spicers' Sports Field, Sawston
			NH/12-146 - Lynton Way Recreation Ground,
			Sawston
			NH/12-147a - Orchard Park, Sawston
			NH/12-147b - Orchard Park allotments, Sawston
			NH/12-148 - Deal Grove, Sawston
			NH/12-149 - Ransom Strip, Craft Way, Steeple
			Morden
			NH/12-150 - Recreation Ground, Hay Street,
			Steeple Morden NH/12-151 - The Cowslip Meadow, Steeple
			Marden
			NH/12-152 - White Ponds Wood, Steeple Morden
			NH/12-152 - Tween Town Wood, Steeple Morden
			NH/12-154 - Village Green, Thriplow
			NH/12-155 - Cricket Pitch, Thriplow
			NH/12-156 - Recreation Ground, Thriplow
			NH/12-157 - The Spinney, Thriplow
			NH/12-158 - Open Land, Church Street, Thriplow
			NH/12-159 - Dower House Woodland Area,
			Thriplow
			NH/12-160 - Toft, Land adjacent 6 High Street
			NH/12-161 - Toft, Recreation Ground
			NH/12-162 - Small green area immediately to
			west of G58, Toft
			NH/12-163 - Allotments, Toft NH/12-164 - Village Green, Waterbeach
			NH/12-164 - Village Green, Waterbeach
			NH/12-166 - Old Pond Site, Waterbeach
			NH/12-167 - Barracks Frontage, Waterbeach
			NH/12-168 - Coronation Close, Waterbeach
			NH/12-169 - School frontage, Waterbeach
			NH/12-170 - Recreation Ground / play area,
			Whaddon
			NH/12-172 - The Lawn, Whittlesford
			NH/12 -173a – Bull Meadow, Great Chishill
			NH/12 – 173b – Playing Field north of Hall Lane,
			Great Chishill
SC284	263	After Appendix	Add new Appendix D detailing the Strategic Policies
		C: Glossary	to be used in the preparation Neighbourhood Plans.

Mod. No.	Local Plan Page	Policy / Paragraph	Proposed Modification
			Refer to new appendix at the end of this schedule

Chapter 2: Figures

Modification No. SC7

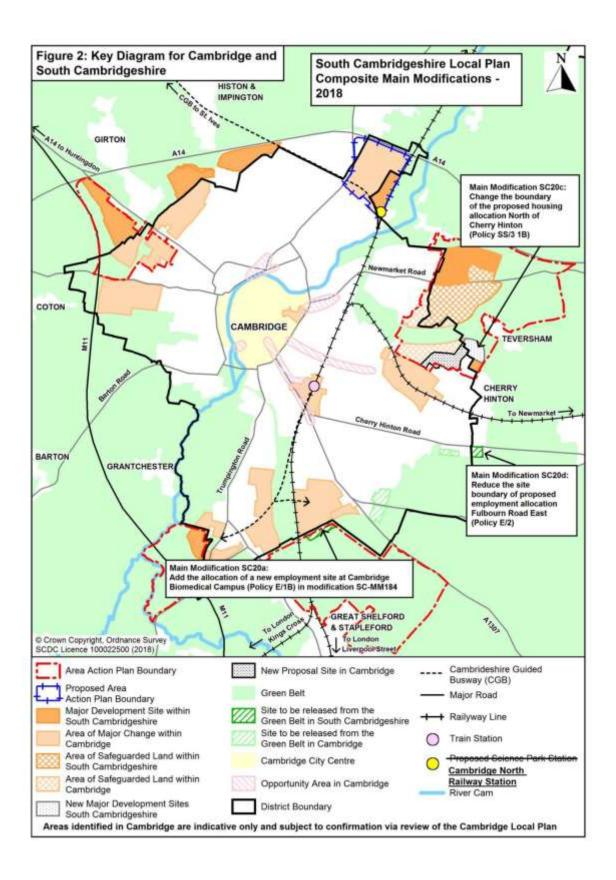
Paragraph 2.21 revised table:

	Existing Completions and Commitments (both areas)	New Sites Cambridge	New Sites South Cambs	TOTAL	%
Cambridge Urban Area	3,287	3,324 <u>1,470</u>	0	6,611 6,282	20
Edge of Cambridge	11,361	4 30	100	11,891 12,670	35
New Settlements and Cambourne West	5,965	0	4, 370 <u>4,610</u>	10,335 <u>8,055</u>	3 4 <u>23</u>
Villages Rural Area (including windfalls)	3,853	0	895	4 <u>,748</u> <u>8,220</u>	44 <u>23</u>
TOTAL	24,466 <u>2</u>7,457	3,75 4 <u>2,360</u>	5,365 <u>5,956</u>	33,585 <u>35,773</u>	100

Modification No. SC8

Paragraph 2.22 revised table:

	Structure Plan 1999 to 2016	%	New Local Plan Strategy 2011 to 2031 (both areas)	%
Cambridge Urban Area	8,900	27	6,611	20 <u>19</u>
Cambridge Fringe Sites	8,000	25	11,891	35
New settlements	6,000	18	10,335	31 <u>23</u>
Villages	9,600	30	4,748 <u>8,220</u>	14 <u>23</u>
TOTAL 1999 to 2016	32,500	100	33,585 <u>35,773</u>	100



Delete Figure 3: Housing Trajectory SC35

				And and a second		1		9	9				1									1
		Ē	120	ti il	10		11	100	1016 101	101 101	2001 2001	1000 10	1000 10	11	22	1 in	Dist.	f. I	100	-	THE PL	THE PARTY OF
Figures Completions		1	1	-		-		,	-		-	-	-	-	1	1		L		1	k	8
	Committy that	+		-		*	8		-	-	F	-	- 0	ŀ	ľ	ŀ	1		-	1	0	5
	Printh-Aller Garminga Anta Action Plan anta	+	-	ñ	¥	Į.	ŧ	1.1			100	ŀ		*	*		0		7	8	0	100
Dilps of Cambrings	puter between municipation fittures. Heaver Fittures 2, 3144 (1983); 53-	+	+		+	,e			-		12	F		-	-		ė		¢		0	1
anim.	Control Park - pensit K1	-	+		10	#		-		-	•	-	8	•	*	•	-	1			4	8
with surf placement	Orthord Park 13 additional lands pertains industry intelligence			4	8				ŀ	-	+	H		*	•			-				
Teleson .	and the second se				8	10	2	8	ŀ	14	100	0.00	-	ŧ	19	100	1	184	8	0.0	1.2.1	1911
	Publication & Itile Constructionships	•			4	8		H	-		-	-	-	ľ	1	1				-	4	144
	Present Dreamd Wast Querial	•		-	2	R	8		ŀ	-	ŀ	-	ŀ	•	3	-	e				ŀ	1
	Planth of high give Libra, hypergive Journane peet of sheet				-			ŀ	H		┝	ŀ	-		1	-	-					
	The subspire Database (Cardonize Structure Pringer)	,	.0	-	8				ŀ	ŀ	ł	ŀ	-	1	ľ	ŀ	ŀ			ŀ	ļ	
	Orthant Park - parada (H. A.G.		3	,				ł	┝	-	+	ł	+	K	ľ	ľ	1				Ţ	ψ
	Cartours	-	1					┝	ł	ł	ł	ł	1	1	1	ľ	ľ			ŀ	ļ	ķ
	Cardination (millionish fitti shoulineas)		8	8	1	F	1	⊦	f	ł	ł	P	-	1	1	1	1	1				ł
Contraction of the local distribution of the	Rear Crussiens			8	1			ł	ł	+	ł	1	ł		ľ	ľ	•	•				5
annual Supplement of Supplements	March of Impropers is any unpergener (manufacture part of land	•	1				1	┝	┝	ŀ	K	-	ŀ	-	ľ	ľ					ħ	ŀ
	Address Number Addressed and approved previously		,	ų		3		┝	ł	P	+	ł	-		1	1	1			ŀ	ļ	1
	Cites Transitional data		1	1	1			ł		X		ŀ	ł	1	ľ	ľ	ŀ	1			ţ	1
	1.5		2						À	+	┼	ł	ł	1	ľ	ľ	•			•	ļ	
					1			f.	+	ł		+	-		1	ľ	1			ŀ		1
and application for 3 or much designed	11						t	K	╞	ł	ł	ł	+		1	1			•	1	ł	
remain of a manufer part of the party of the		-		a)	8	9	-	4			•	-				-	*		-	-		ĥ
constant to it is an in the part of the	NUL PRIME	t	0		×	×	1		+	-		+	-	8	0		•	ų			ų	=
And the state of t	Lardon Read, Game Distinut & Grants Tantan, Superiors		0		-	1	- 11			×	0 0	**	-	*		-	•	u	-	-	u	=
boll and most any different	Land of perchan of Long Dirice & Reach Parch Consider-		4		-	-				-		*				+		u.		-	÷	÷
Projections Completenees Train		1	8		X	101	111	10 210	1,013	100 100	1,118 1,118	11 L		W+*	4	ą	-	-119	-	ŧ	THE OWNER	11111
TOTAL HERITACIANS PROJECTICO CONFLICTION (INTERNAL)	PRATICIPAS DEFILIDATE	ŧ	5	2	-	H		Н	-	100 12	138 13	Lites In	10 W	\$	\$	Ŧ	8	ŝ	ŧ	ŧ	1,515	14005
	liana t		1	10	-	+		-		-	-	ŀ	H		-	-	-	-		-		1
	Number of Streets	1	-		-	-					0	-	-			-	-	•				-
Investor Name	Memberth how Trees	5	-		-	-				×	0		-	0	•	1	ł	Ħ	104	100	100	1400
	Burn Aufrick Hass Theory	-	0		-	-				-	0		100	102	84	8	100	100	125	1000	1,800	1997
	Land must of Communes Domester Wood	1		-	-						11 IN	100		100	404	-	1	9	.0		0	-
	Deter Hause Restored Park, Manual	,	*	-	-	+		-			-		-	+	*	-	-			-		2
New Minustana	(and some of hands some front, franch	-	*	-				-		8 1		*	-	6	Ŧ	ñ	-					-
	Law new of histories Taple Service	,	-	-				8	E	-	0	-	+		*		•		-			2
Village Theo	Land learn of transport Lans, insergent	•	-	-			+		.0	-				+	•	-	*		-			=
	Table and a fact final, technical	1	-	-	0		ų				0	4		+	•					.0		
	Comparison of some Communications	,	•	-				-		8	-	-		•	*	0				0	-	
	And at Record Tank, Way Shout, Continuum	1		-	+			-	-	-	-	0	1		•		U			- 0		
1	Down of Restand Loss Millingham	-		4				n	0	4 0			47			4		. 8				8
New Advections Total		•		•		0	10		234 2	NIR 81	1947 8	夏日の	8	ų	Ħ	SIC.	ŋ	5	8	-	Lets	A.rea
DATEMAL NUM		w	-	2	ĩ	811 4	1 11	A67 11	000	12 18	1111		2	14	2	1		10	1,004	1007	11 Miles	1.74
increases and the second transport PDI manages	Al tradiugs	4	ę	\$	+	#		111 1	4 10	10	100		HI-	101	4	Ę	Ę		-	ŀ	T.	
		ľ	Ì			And a state of the															1	

Modification No. SC40 Delete Figure 4 and replace with new Appendix E

Figure 4: Monitoring Indicators

Chapter	Indicator Number	Indicator Description	Policy
	M1	 Housing Trajectory showing: net additional dwellings completed in previous years and the current year; predicted completions in future years; and progress against the housing target. 	\$/5
	M2	Total dwellings built by settlement category	S/6, S/8, S/9, S/10, S/11
Spatial Strategy	M3	Amount and type of completed employment floorspace on previously developed land	
	M4	Percentage of new and converted dwellings completed on previously developed land	
	M5	Amount of new residential development within 30 minutes public transport journey time of key services	S/3, S/6
	M6	Number of new jobs created.	S/5
Strategic Sites	M7	Progress and development on strategic site allocations	SS/1 – SS/8
	M8	Renewable energy capacity installed by type	CC/2, CC/3
	M9	Renewable energy capacity with planning permission by type	CC/2, CC/3
	M10	Proportion of development proposals for new dwellings and new non-residential buildings of 1,000 m ² or more reducing carbon emissions by a minimum of 10% using on site renewable energy technologies	CC/3
Climate Change	M11	Amount of new development completed on previously undeveloped functional floodplain land, and in flood risk areas, without agreed flood defence measures	CC/9
	M12	Number of planning permissions where the Environment Agency initially objected on flooding and water quality grounds	CC/9
	M13	Proportion of new homes achieving water consumption levels equivalent to Code for Sustainable Homes Level 4 (105 litres per person per day or less)	CC/4
	M1 4	Proportion of non-residential developments demonstrating a minimum water efficiency standard equivalent to the BREEAM non-residential standard for 2 credits for water use levels	CC/ 4
Delivering High Quality Places	M15	Number of housing developments of 10 or more dwellings achieving each Building for Life standard	HQ/1
Protecting and Enhancing the Natural and	M16	Amount of new development completed within, or likely to adversely affect, internationally or nationally important nature conservation areas	NH/4, NH/5
Historic Environment	M17	Amount of inappropriate development completed in the Green Belt	NH/8, NH/9

Chapter	Indicator Number	Indicator Description	Policy
	M18	Amount of land within a Local Green Space or PVAA designation that has been lost to development	NH/11, NH/12
	M19	Amount of land adjacent to an Important Countryside Frontage that has been lost to development	NH/13
	M20	Change in areas of biodiversity importance (international, national and local designations)	NH/4, NH/5
	M21	Average net density of all completed new housing developments on sites of 9 or more dwellings	H/7
	M22	Proportion of new housing developments of 9 or more dwellings achieving less than 30 dph, 30-50 dph and 50 or more dph	H/7
	M23	Housing completions by number of bedrooms	H/8
	M2 4	Market housing completions on developments of over 10 dwellings by number of bedrooms	H/8
	M25	Gross affordable housing completions	H/9
Delivering High	M26	Affordable housing completions on rural exception sites	H/10
Quality Homes	M27	Gypsy & Traveller pitches and Travelling Showpeople plots completed	S/5, H/19, H/20, H/21
	M28	Number of caravans on unauthorised Gypsy & Traveller sites	S/5, H/19, H/20, H/21
	M29	Progress and development on residential allocations at villages, Papworth West Central, Fen Drayton Former LSA Estate, and Bayer CropScience Site	H /1 — H/4
	M30	Development of Residential Moorings at Chesterton Fen Road, Milton	H/6
	M31	Number of Lifetime Homes completed	H/8
	M32	Affordable dwellings permitted as a percentage of all dwellings permitted on sites where the policy requiring affordable dwellings applies	H/9
	M33	Amount and type of completed employment floorspace and land	S/5
	M3 4	Amount and type of employment land available	\$/5
Building a	M35	Amount of employment land lost	E/14
Strong and Competitive Economy	M36	Amount of employment land lost to residential development (i) within village development frameworks and (ii) in South Cambridgeshire	E/14
	M37	Amount of completed and committed floorspace for retail	E/21 E/23
	M38	Progress and development on allocations for employment uses, Fulbourn Road East, Papworth Hospital, Fulbourn & Ida Darwin Hospitals, Histon & Impington Station area, and Cambridge Science Park	E/1 – E/5, E/7, E/8

Chapter	Indicator Number	Indicator Description	Policy
	M39	Progress of open space allocations	SC/1
Promoting Successful Communities	M40	Losses of village services, allotments and orchards resulting from new developments	SC/3, SC/9
	M41	Gains or losses of open space and outdoor recreation resulting from new developments	SC/7 – SC/8
Promoting and Delivering Sustainable Transport and Infrastructure	M42	Investment secured for infrastructure and community facilities through developer contributions	TI/8

Modification No. SC40

Delete Figure 4 and replace with new Appendix E

Appendix E: Monitoring Indicators

Chapter 2: Spatial Strategy

Indicator Number	Indicator Description	Policy	<u>Target</u>	Triggers and Actions	Data Source and Frequency of Monitoring
<u>M1</u>	 <u>Greater Cambridge</u> <u>Housing Trajectory</u> <u>showing:</u> <u>net additional</u> <u>dwellings completed</u> <u>in previous years and</u> <u>the current year;</u> <u>predicted</u> <u>completions in future</u> <u>years;</u> <u>progress against the</u> <u>housing target for the</u> <u>plan period; and</u> <u>rolling five year</u> <u>supply plus relevant</u> <u>buffer (jointly with</u> <u>Cambridge City</u> <u>Council).</u> 	<u>S/5</u>	To deliver a net increase of 19,500 homes in the district between 2011 and 2031. Housing trajectory to demonstrate that this can be achieved. To demonstrate a five year supply of housing land (plus relevant buffer) jointly with Cambridge City Council. Housing trajectory and accompanying five year supply calculations to show whether this can be demonstrated.	Trigger: • Inability to demonstrate through the housing trajectory the delivery of 19,500 homes in the district between 2011 and 2031. • Inability to demonstrate a five year supply of housing land (plus relevant buffer) jointly with Cambridge City Council. Action: Review the circumstances that led to the trigger being met, and then take action as appropriate which may include: • Review Development Management processes. • Action to bring forward housing sites consistent with the Local Plan.	 <u>Housing completions</u> produced by Research & <u>Monitoring Team at</u> <u>Cambridgeshire County</u> <u>Council.</u> <u>Greater Cambridge housing</u> trajectory compiled using information on housing <u>completions and</u> <u>commitments produced by</u> <u>Research & Monitoring</u> <u>Team at Cambridgeshire</u> <u>County Council, and</u> <u>housing trajectory</u> <u>questionnaires completed</u> <u>by landowners, developers</u> <u>or agents.</u> <u>Annually.</u>

Indicator Number	Indicator Description	Policy	<u>Target</u>	Triggers and Actions	Data Source and Frequency of Monitoring
				 wherever possible in partnership with landowners and developers. Action to secure the timely provision of infrastructure. Review relevant parts of the Local Plan, including housing target and housing allocations. Consider undertaking co- operation with other local authorities, including through duty to co-operate. 	
<u>M2</u>	<u>Total dwellings</u> <u>completed annually and</u> <u>cumulatively in Greater</u> <u>Cambridge by</u> <u>development sequence,</u> <u>including by settlement</u> <u>category within the rural</u> <u>area</u>	<u>S/6,</u> <u>S/7,</u> <u>S/8,</u> <u>S/9,</u> <u>S/10,</u> <u>S/11</u>	Contextual indicator, to provide information on the implementation of the development strategy against the development sequence, to inform the Local Plan review	Trigger: • [No specific trigger] • Contextual indicator, to provide information on the implementation of policies to inform Local Plan review Action: • [No Specific Action]	 <u>Housing completions</u> produced by Research & <u>Monitoring Team at</u> <u>Cambridgeshire County</u> <u>Council.</u> <u>Data on dwellings</u> completed in the <u>countryside (outside of</u> development frameworks) should identify rural exception sites, 'five year <u>supply' sites and</u> <u>Neighbourhood Plan</u> <u>allocations separately from</u> <u>other dwellings completed</u>

Indicator Number	Indicator Description	<u>Policy</u>	<u>Target</u>	Triggers and Actions	Data Source and Frequency of Monitoring
					in the countryside. • <u>Annually.</u>
<u>M2a</u>	Affordable housing completions	<u>S/5</u>	<u>Contextual indicator, to provide</u> <u>information on delivery of</u> <u>affordable housing.</u>	Trigger: • [No specific trigger] • Contextual indicator, to provide information on the implementation of policies to inform Local Plan review. Action: • [No Specific Action]	 <u>Housing completions</u> produced by Research & <u>Monitoring Team at</u> <u>Cambridgeshire County</u> <u>Council.</u> <u>Annually.</u>
<u>M3</u>	Amount and type of completed employment floorspace on previously developed land		<u>Contextual indicator, to provide</u> <u>information on the</u> <u>implementation of the</u> <u>development strategy and the</u> <u>use of previously developed</u> <u>land.</u>	Trigger: • [No specific trigger] • Contextual indicator, to provide information on the implementation of policies to inform Local Plan review. Action: • [No specific action]	 <u>Employment completions</u> produced by Research & <u>Monitoring Team at</u> <u>Cambridgeshire County</u> <u>Council.</u> <u>Annually.</u>
<u>M4</u>	Percentage of new and converted dwellings completed on previously developed land		<u>Contextual indicator, to provide</u> <u>information on the</u> <u>implementation of the</u> <u>development strategy and the</u> <u>use of previously developed</u> <u>land.</u>	Trigger: • [No specific trigger] • Contextual indicator, to provide information on the implementation of policies to inform Local Plan review. Action:	 <u>Housing completions</u> produced by Research & <u>Monitoring Team at</u> <u>Cambridgeshire County</u> <u>Council.</u> <u>Annually.</u>

Indicator Number	Indicator Description	<u>Policy</u>	<u>Target</u>	Triggers and Actions	Data Source and Frequency of Monitoring
				[No specific action]	
<u>M5</u>	[DELETED]				
<u>M6</u>	Number of new jobs created Amount and type of completed and committed employment floorspace and land	<u>S/5</u>	Delivery of additional 22,000 jobs in the district between 2011 and 2031. Maintain employment land supply to enable delivery of forecast jobs in 'B' use classes.	 Trigger: A net decrease in the number of jobs in the district over a rolling five year period. Employment land completions and commitments dropping below 43ha / 143,000m2. Action: Review the circumstances that led to the trigger being met, and then take action as appropriate which may include: Action to bring forward employment sites consistent with the local plan, wherever possible in partnership with landowners and developers. Action to secure the timely provision of infrastructure. Review relevant parts of the 	 <u>NOMIS (ONS Jobs Density).</u> <u>Business completions and commitments (Use Classes B1, B2 and B8) produced by Research & Monitoring Team at Cambridgeshire County Council.</u> <u>Annually.</u>

Indicator Number	Indicator Description	Policy	<u>Target</u>	Triggers	s and Actions	Data Source and Frequency of Monitoring
				targ allor <u>Con</u> <u>ope</u> auth	al Plan, including jobs let and employment cations. hsider undertaking co- ration with other local horities, including bugh duty to co-operate.	

Chapter 3: Strategic Sites

Indicator Number	Indicator Description	<u>Policy</u>	<u>Target</u>	Triggers and Actions	Data Source and Frequency of Monitoring
<u>M7</u>	Progress and development on strategic site allocations	<u>SS/1 –</u> <u>SS/8,</u> <u>TI/1</u>	To deliver new mixed use development or redevelopment at Orchard Park, land between Huntingdon Road and Histon Road (NIAB / Darwin Green), Cambridge East, Cambridge Northern Fringe East, Waterbeach New Town, Bourn Airfield New Village, Northstowe and Cambourne West.	 <u>Trigger:</u> <u>Lack of progress in</u> <u>comparison with annually</u> <u>published housing</u> <u>trajectory.</u> <u>Cambridge Northern Fringe</u> <u>East AAP: progress against</u> <u>agreed Local Development</u> <u>Scheme</u> <u>Action:</u> <u>Review the circumstances that</u> <u>led to the trigger being met, and</u> <u>then take action as appropriate</u> <u>which may include:</u> 	 <u>Data compiled using (i)</u> planning applications and committee or delegation reports, (ii) housing, business, retail and other use completions and commitments produced by Research & Monitoring <u>Team at Cambridgeshire</u> County Council, and (iii) the housing trajectory including the questionnaires completed by landowners, developers or agents. <u>Progress on delivery of Area</u> <u>Action Plans or</u>

Indicator Number	Indicator Description	Policy	<u>Target</u>	Triggers and Actions Data Source and Frequency of Monitoring
				 Action to bring forward sites for development, wherever possible in partnership with landowners and developers. Action to secure the timely provision of infrastructure. Review Development Management processes. Review relevant parts of the Local Plan and/or Area Action Plan. Consider undertaking co- operation with other local authorities, including through duty to co-operate.

Chapter 4: Climate Change

Indicator Number	Indicator Description	Policy	<u>Target</u>	Triggers and Actions	Data Source and Frequency of Monitoring
<u>M8</u>	<u>Renewable energy</u> <u>capacity installed and</u> <u>with planning permission</u> <u>by type</u>	<u>CC/2.</u> <u>CC/3</u>	<u>To increase the generation of</u> <u>renewable energy within the</u> <u>district.</u>	 <u>Trigger:</u> <u>[No specific trigger]</u> <u>Contextual indicator, to</u> <u>provide information on the</u> <u>implementation of policies</u> <u>to inform Local Plan review.</u> 	<u>Renewable energy</u> <u>completions and</u> <u>commitments produced by</u> <u>Research & Monitoring</u> <u>Team at Cambridgeshire</u> <u>County Council.</u> <u>Annually.</u>

Indicator Number	Indicator Description	<u>Policy</u>	<u>Target</u>	Triggers and Actions	Data Source and Frequency of Monitoring
				Action: • [No specific action]	
<u>M9</u>	[DELETED – COMBINED WITH M8]				
<u>M10</u>	Proportion of development proposals permitted for all new dwellings and new non- residential buildings of 1,000 m ² or more reducing carbon emissions by a minimum of 10% using on site renewable and low carbon energy technologies	<u>CC/3</u>	That all development proposals for all new dwellings and new non-residential buildings of 1,000 m ² or more will reduce carbon emissions by a minimum of 10% using on site renewable and low carbon energy technologies.	Trigger: • For monitoring purposes notional level of 20% or more of planning permissions granted in a year for developments meeting the thresholds set out in Policy CC/3 without a condition applied relating to the policy or without the requirement being met through the design of the proposed development. Action: Review the circumstances that led to the trigger being met, and then take action as appropriate which may include: • Review Development Management processes. • Review relevant parts of the Local Plan.	 <u>Data on developments</u> <u>permitted meeting the</u> <u>thresholds set out in Policy</u> <u>CC/3 and whether the</u> <u>requirements of the policy</u> <u>have been met produced by</u> <u>Research & Monitoring</u> <u>Team at Cambridgeshire</u> <u>County Council.</u> <u>Annually.</u>

Indicator Number	Indicator Description	<u>Policy</u>	Target	Triggers and Actions	Data Source and Frequency of Monitoring
<u>M11</u>	[DELETED / COVERED BY M12]				
<u>M11a</u>	Number of planning permissions granted where the Environment Agency initially objected on water quality grounds	<u>CC/7</u>	No planning permissions granted where the Environment Agency initially objected on water quality grounds without appropriate conditions.	Trigger: • One or more developments granted planning permission in a year against the advice of the Environment Agency, without appropriate conditions. Action: Review the circumstances that led to the trigger being met, and then take action as appropriate which may include: • Review Development Management processes.	 <u>Data compiled using (i)</u> <u>information published by</u> <u>the Environment Agency, (ii)</u> <u>information submitted with</u> <u>planning applications and</u> <u>delegation or committee</u> <u>reports, and (iii) conditions</u> <u>imposed on planning</u> <u>permissions.</u> <u>Annually.</u>
<u>M12</u>	Number of planning permissions granted where the Environment Agency initially objected on flooding grounds	<u>CC/9</u>	No planning permissions granted where the Environment Agency initially objected on flooding grounds without appropriate conditions and / or submission of a satisfactory flood risk assessment.	Trigger: • One or more developments granted planning permission in a year against the advice of the Environment Agency, without appropriate conditions and / or a satisfactory flood risk assessment.	 <u>Data compiled using (i)</u> <u>information published by</u> <u>the Environment Agency, (ii)</u> <u>information submitted with</u> <u>planning applications and</u> <u>delegation or committee</u> <u>reports, and (iii) conditions</u> <u>imposed on planning</u> <u>permissions.</u> <u>Annually.</u>

Indicator Number	Indicator Description	<u>Policy</u>	<u>Target</u>	Triggers and Actions	Data Source and Frequency of Monitoring
				Action: <u>Review the circumstances that</u> <u>led to the trigger being met, and</u> <u>then take action as appropriate</u> <u>which may include:</u> • <u>Review Development</u> <u>Management processes.</u>	
<u>M13</u>	Proportion of new homes permitted achieving water consumption levels equivalent to 110 litres per person per day or less	<u>CC/4</u>	<u>That all new dwellings permitted</u> <u>will be designed to achieve</u> <u>water consumption levels of 110</u> <u>litres per person per day or less.</u>	Trigger: • For monitoring purposes notional level of 20% or more of planning permissions granted for a new home(s) permitted in a year without a condition applied relating to the policy. Action: Review the circumstances that led to the trigger being met, and then take action as appropriate which may include: • Review Development Management processes. • Review relevant parts of the Local Plan.	 <u>Data compiled using (i)</u> <u>housing data produced by</u> <u>Research & Monitoring</u> <u>Team at Cambridgeshire</u> <u>County Council, and (ii)</u> <u>whether a condition has</u> <u>been applied to the planning</u> <u>permission relating to Policy</u> <u>CC/4.</u> <u>Annually.</u>

Indicator Number	Indicator Description	Policy	<u>Target</u>	Triggers and Actions	Data Source and Frequency of Monitoring
<u>M14</u>	Proportion of non- residential developments permitted demonstrating a minimum water efficiency standard equivalent to the BREEAM non-residential standard for 2 credits for water use levels	<u>CC/4</u>	That all suitable non-residential developments permitted will be designed to achieve a minimum water efficiency standard equivalent to the BREEAM non- residential standard for 2 credits for water use levels.	Trigger: • For monitoring purposes notional level of 20% or more of planning permissions granted for suitable non-residential developments permitted in a year without a condition applied relating to the policy or without the requirement being met through the design of the proposed development. Action: Review the circumstances that led to the trigger being met, and then take action as appropriate which may include: • Review Development Management processes. • Review relevant parts of the Local Plan.	 <u>Data compiled using (i) non-residential data produced by</u> <u>Research & Monitoring</u> <u>Team at Cambridgeshire</u> <u>County Council, and (ii)</u> <u>whether a condition has</u> <u>been applied relating to</u> <u>Policy CC/4 and / or</u> <u>information submitted with</u> <u>the planning application.</u> <u>Annually.</u>

Chapter 5: Delivering High Quality Places

<u>M15</u>	[DELETED]		
	<u>-</u>		

Chapter 6: Protecting and Enhancing the Natural and Historic Environment

Indicator Number	Indicator Description	Policy	<u>Target</u>	Triggers and Actions	Data Source and Frequency of Monitoring
<u>M16</u>	<u>Amount of new</u> <u>development completed</u> <u>within, or likely to</u> <u>adversely affect,</u> <u>internationally or</u> <u>nationally important</u> <u>nature conservation</u> <u>areas</u>	<u>NH/4,</u> <u>NH/5</u>	<u>That there is no new</u> <u>development completed within</u> <u>or that will adversely affect</u> <u>internationally or nationally</u> <u>important nature conservation</u> <u>area(s).</u>	Trigger: • One or more new developments completed in a year within or adversely affecting an internationally or nationally important nature conservation area(s). Action: Review the circumstances that led to the trigger being met, and then take action as appropriate which may include: • Review Development Management processes.	 <u>Data compiled by</u> <u>Cambridgeshire and</u> <u>Peterborough</u> <u>Environmental Records</u> <u>Centre using (i) housing,</u> <u>business, retail and other</u> <u>use completions produced</u> <u>by Research & Monitoring</u> <u>Team at Cambridgeshire</u> <u>County Council and (ii)</u> <u>species records.</u> <u>Annually.</u>
<u>M17</u>	Amount of inappropriate development permitted in the Green Belt	<u>S/4.</u> <u>NH/8,</u> <u>NH/9,</u> <u>NH/10</u>	<u>To restrict inappropriate</u> <u>development in the green belt,</u> <u>unless, very special</u> <u>circumstances have been</u> <u>accepted that outweigh any</u> <u>harm caused.</u>	Trigger: • One or more inappropriate developments permitted within the Green Belt in a year without very special circumstances having been justified.	Data compiled using (i) information submitted with planning applications and committee or delegation reports, and (ii) housing, business, retail and other use completions and commitments produced by <u>Research & Monitoring</u>

Indicator Number	Indicator Description	Policy	<u>Target</u>	Triggers and ActionsReview the circumstances thatled to the trigger being met, andthen take action as appropriatewhich may include:• Review DevelopmentManagement processes.	_	<u>ta Source and Frequency of pnitoring</u> <u>Team at Cambridgeshire</u> <u>County Council.</u> <u>Annually.</u>
<u>M18</u>	Amount of development completed within or adjacent to a Protected Village Amenity Area (PVAA) that would have an adverse impact on its character, amenity, tranquillity or function.	<u>NH/11</u>	<u>That land within or adjacent to a</u> <u>Protected Village Amenity Area</u> (PVAA) is protected from <u>development that would have an</u> <u>adverse impact on the</u> <u>character, amenity, tranquillity</u> <u>or function.</u>	Initialization processes Trigger: • One or more developments completed in a year within or adjacent to a Protected Village Amenity Area (PVAA) that would have an adverse impact on the character, amenity, tranquillity or function. Action: Review the circumstances that led to the trigger being met, and then take action as appropriate which may include: • Review Development Management processes.	•	Data compiled using (i) information submitted with planning applications and committee or delegation reports, and (ii) housing, business, retail and other use completions produced by Research & Monitoring Team at Cambridgeshire County Council. Annually.
<u>M18a</u>	Amount of development completed within a Local Green Space that would adversely impact on its character and particular	<u>NH/12</u>	That land designated as a Local Green Space is protected from development that would adversely impact on its character and particular local	Trigger: • One or more inappropriate developments completed in a year within a Local Green Space that would adversely	•	Data compiled using (i) information submitted with planning applications and committee or delegation reports, and (ii) housing,

Indicator Number	Indicator Description	Policy	Target	Triggers and Actions		ta Source and Frequency of onitoring
	<u>local significance</u>		significance, and that where inappropriate development is completed very special circumstances have been demonstrated and discussions have been undertaken with the local community.	affect its designation, without very special circumstances having been demonstrated and discussions having been undertaken with the local community.Action: Review the circumstances that	•	business, retail and other use completions produced by Research & Monitoring Team at Cambridgeshire County Council. Annually.
				led to the trigger being met, and then take action as appropriate which may include: • Review Development Management processes.		
<u>M19</u>	Amount of land adjacent to an Important Countryside Frontage that has been lost to development	<u>NH/13</u>	<u>That land adjacent to an</u> <u>Important Countryside Frontage</u> <u>is protected from development</u> <u>that would compromise its</u> <u>purposes.</u>	Trigger: • One or more developments completed in a year adjacent to an Important Countryside Frontage that would compromise its purposes. Action: Review the circumstances that led to the trigger being met, and then take action as appropriate which may include: • Review Development	•	Data compiled using (i) information submitted with planning applications and committee or delegation reports, and (ii) housing, business, retail and other use completions produced by Research & Monitoring Team at Cambridgeshire County Council. Annually.

Indicator Number	Indicator Description	Policy	<u>Target</u>	Triggers and Actions	Data Source and Frequency of Monitoring
				Management processes.	
<u>M20</u>	<u>Change in areas of</u> <u>biodiversity importance</u> (international, national and local designations)	<u>NH/4,</u> <u>NH/5</u>	That there is no loss in the areas of biodiversity importance as a result of new development where no mitigation has been provided.	Trigger: • Loss of areas of biodiversity importance as a result of new development with no mitigation provided. Action: Review the circumstances that led to the trigger being met, and then take action as appropriate which may include: • Review Development Management processes	 <u>Compiled using (i) GIS</u> <u>layers of each of the areas</u> <u>of biodiversity importance in</u> <u>South Cambridgeshire and</u> (ii) information from relevant <u>officers and / or</u> <u>organisations on the reason</u> <u>for the loss.</u> <u>Annually.</u>

Chapter 7: Delivering High Quality Homes

Indicator Number	Indicator Description	Policy	<u>Target</u>	Triggers and Actions			ta Source and Frequency of onitoring
<u>M21</u>	Average net density of all completed new housing developments on sites of 9 or more dwellings at urban extensions, new settlements, Rural Centres, Minor Rural Centres, and Group	<u>H/7</u>	To deliver an average net density of 30 dwellings per hectare (dph) on developments completed in Rural Centres, Minor Rural Centres and Group Villages. To deliver an average net	<u>Tri</u> •	igger: <u>For monitoring purposes</u> <u>notional level of delivery of</u> <u>an average net density of 25</u> <u>dph or less on</u> <u>developments completed in</u> <u>Rural Centres, Minor Rural</u> <u>Centres and Group Villages.</u>	• •	Housing completions produced by Research & Monitoring Team at Cambridgeshire County Council. Annually.

Indicator Number	Indicator Description Villages	Policy	<u>Target</u> <u>density of 40 dph on</u> <u>developments completed in</u> <u>urban extensions to Cambridge</u> <u>and in new settlements.</u>	Triggers and Actions • For monitoring purposes notional level of delivery of an average net density of 35 dph or less on developments completed in urban extensions to Cambridge and in new settlements. Action: Review the circumstances that	Data Source and Frequency of Monitoring
				led to the trigger being met, and then take action as appropriate which may include: • Review Development Management processes. • Review relevant parts of the Local Plan.	
<u>M22</u>	[DELETED]				
<u>M23</u>	Housing completions by number of bedrooms	<u>H/8</u>	<u>Contextual indicator, to provide</u> <u>information on delivery of a mix</u> <u>of housing to meet the needs of</u> <u>different groups in the</u> <u>community across all housing</u> <u>developments.</u>	Trigger: • [No specific trigger] • Contextual indicator, to provide information on the implementation of policies to inform Local Plan review. Action:	 <u>Housing completions</u> <u>produced by Research &</u> <u>Monitoring Team at</u> <u>Cambridgeshire County</u> <u>Council.</u> <u>Annually.</u>

Indicator Number	Indicator Description	<u>Policy</u>	<u>Target</u>	Triggers and Actions	Data Source and Frequency of Monitoring
<u>M24</u>	Market housing permitted on developments of over 10 dwellings by number of bedrooms	<u>H/8</u>	All development proposals of over 10 dwellings permitted will consist of at least 30% 1 or 2 bedroom homes; at least 30% 3 bedroom homes; and at least 30% 4 or more bedroom homes.	 <u>[No specific action]</u> <u>Trigger:</u> <u>For monitoring purposes on developments of over 10 dwellings, 25% or less dwellings permitted with 1 or 2 bedrooms, 25% or less dwellings permitted with 3 bedrooms, and / or 25% or less dwellings permitted with 3 bedrooms, and / or 25% or less dwellings permitted with 4 or more bedrooms.</u> <u>Action:</u> <u>Review the circumstances that led to the trigger being met, and then take action as appropriate which may include:</u> <u>Review Development Management processes.</u> <u>Review relevant parts of the Local Plan.</u> 	 Data compiled using housing completions and commitments produced by Research & Monitoring Team at Cambridgeshire County Council. Annually.
<u>M25</u>	[MOVED TO NEW M2a]				
<u>M26</u>	Affordable housing completions on rural exception sites	<u>H/10</u>	Contextual indicator, to provide information on the delivery of affordable housing on rural exception sites	Trigger: Inverse Contextual indicator, to provide information on the	Housing completions produced by Research & Monitoring Team at Cambridgeshire County

Indicator Number	Indicator Description	<u>Policy</u>	<u>Target</u>	<u>Triggers and Actions</u> <u>implementation of policies</u> <u>to inform Local Plan review.</u>	Data Source and Frequency ofMonitoringCouncil.•Annually.
<u>M26a</u>	Progress towards City Deal commitment to deliver an additional 1,000 new homes on rural exception sites		To contribute to the delivery of an additional 1,000 new homes on rural exception sites between 2011 and 2031, as set out in the City Deal agreement (see paragraph 2.70a).	to inform Local Plan review. Action: • [No specific action] Trigger: • No annualised target. • At 31 March 2026, actual and projected affordable housing completions on qualifying sites would not meet the 1,000 homes target. • If earlier than 2026, evidence indicates that the 1,000 homes target may not be achieved. Action: Review the circumstances that led to the trigger being met, and then take action as appropriate which may include:	 <u>Annually.</u> <u>Data compiled using (i)</u> <u>housing completions and</u> <u>commitments produced by</u> <u>Research & Monitoring</u> <u>Team at Cambridgeshire</u> <u>County Council and (ii)</u> <u>information submitted with</u> <u>planning applications and</u> <u>committee or delegation</u> <u>reports.</u> <u>Annually.</u>
				<u>Action to bring forward</u> <u>affordable dwellings on</u> <u>qualifying sites for</u> <u>development, wherever</u> <u>possible in partnership with</u>	

Indicator Number	Indicator Description	Policy	<u>Target</u>	Triggers and Actions landowners and developers.	Data Source and Frequency of Monitoring
<u>M27</u>	Gypsy & Traveller pitches and Travelling Showpeople plots completed	<u>H/19,</u> <u>H/20,</u> <u>H/21</u>	To deliver permanent Gypsy & Traveller pitches, as set out in Policy H/19, which identifies that no pitches are required under the evidence base supporting the Local Plan (Gypsy & Traveller Accommodation Assessment 2016). To deliver at least 11 Travelling Showpeople plots between 2011 and 2031, as set out in Policy H/19.	Initial of the developers. Trigger: • Inability to demonstrate delivery of permanent Gypsy & Traveller pitches between 2011 and 2031, as set out in Policy H/19, if ongoing monitoring under M27a identifies an unmet need. • Inability to demonstrate delivery of permanent Travelling Showpeople plots between 2011 and 2031, as set out in Policy H/19. Action: Review the circumstances that led to the trigger being met, and then take action as appropriate which may include: • Action to bring forward sites for development, wherever possible in partnership with landowners and developers. • Review Development Management processes.	 Housing completions produced by Research & Monitoring Team at Cambridgeshire County Council. Annually.

Indicator Number	Indicator Description	Policy	<u>Target</u>	Triggers and Actions	Data Source and Frequency of Monitoring
				 <u>Review Needs Assessment</u> <u>Review of the Local Plan.</u> <u>Consider undertaking co-operation with other local authorities, including through duty to co-operate.</u> 	
<u>M27a</u>	Meeting the needs of those that meet the planning definition of Gypsies and Travellers and those that do not meet the definition but can demonstrate a cultural need for caravan accommodation.	<u>H/19,</u> <u>H/20,</u> <u>H/21</u>	Sufficient sites coming forward to meet identified needs of those that meet the planning definition of Gypsies and Travellers and those that do not meet the definition but can demonstrate a cultural need for caravan accommodation.	Trigger: • Insufficient sites coming forward to meet identified needs of those that meet the planning definition of gypsies and travellers and those that do not meet the definition but can demonstrate a cultural need for caravan accommodation, assessed against the Gypsy & Traveller Accommodation Assessment (GTAA) and ongoing monitoring by the local housing authority. Actions: Review the circumstances that led to the trigger being met, and then take action as appropriate which may include: • Review Development	 <u>Gypsy & Traveller</u> <u>Accommodation</u> <u>Assessment (GTAA)</u> <u>National caravan count</u> <u>which is carried out in</u> <u>January and July each year.</u> <u>Planning information:</u> <u>planning applications,</u> <u>planning appeals,</u> <u>enforcement</u> <u>Local Housing Authority</u> <u>information</u> <u>Annually and on-going</u>

Indicator Number	Indicator Description	Policy	<u>Target</u>	Triggers and Actions Data Source and Frequency of Monitoring
				 Management processes. Action to bring forward sites for development, wherever possible in partnership with landowners and developers. Review Needs Assessment Review of the Local Plan. Consider undertaking co- operation with other local authorities, including through duty to co-operate.
<u>M28</u>	<u>Number of caravans on</u> <u>unauthorised Gypsy &</u> <u>Traveller sites</u>	<u>H/19,</u> <u>H/20,</u> <u>H/21</u>	<u>Contextual indicator, to provide</u> <u>information for the on-going</u> <u>review of Gypsy and Traveller</u> <u>accommodation needs.</u>	Trigger: National caravan count • [No specific trigger] which is carried out in • Contextual indicator, to January and July each year. provide information for the Annually. on-going review of Gypsy Annually. and Traveller Annually. accommodation needs. Annually.
<u>M29</u>	Progress and development on residential allocations at villages (Policy H/1), and at Bayer CropScience Site (Hauxton), Papworth Everard West Central,	<u>H/1 –</u> <u>H/4,</u> <u>E/7,</u> <u>E/8</u>	To deliver new residential development at three sites in Sawston (Dales Manor Business Park, land north of Babraham Road, land south of Babraham Road), Histon & Impington (land north of Impington Road),	Trigger:Data compiled using (i)•Delay in delivery according to the annually published housing trajectory.•Data compiled using (i)•Development that does not accord with policy requirements.•Data compiled using (i) planning applications and committee or delegation reports, (ii), housing completions and commitments produced by Research & Monitoring

Indicator Number	Indicator Description	Policy	<u>Target</u>	Triggers and Actions		ata Source and Frequency of onitoring
	Fen Drayton Former LSA Estate, Fulbourn and Ida Darwin Hospitals, and Histon & Impington Station area		Melbourn (land off New Road and rear of Victoria Way), Gamlingay (Green End Industrial Estate), Willingham (land east of Rockmill End), Comberton (land at Bennell Farm), allocated through Policy H/1.To deliver residential-led mixed use development at the former Bayer CropScience site as allocated through Policy H/2.That all proposals for the redevelopment of land within Papworth West Central area are consistent with Policy H/3.That all proposals within the Fen Drayton former LSA estate area for the reuse or redevelopment of existing buildings no longer needed for agricultural purposes are 	 <u>Action:</u> <u>Review the circumstances that</u> <u>led to the trigger being met, and</u> <u>then take action as appropriate</u> <u>which may include:</u> <u>Action to bring forward sites</u> <u>for development, wherever</u> <u>possible in partnership with</u> <u>landowners and developers.</u> <u>Action to secure the timely</u> <u>provision of infrastructure.</u> <u>Review Development</u> <u>Management processes.</u> <u>Review relevant parts of the</u> <u>Local Plan, including</u> <u>housing allocations.</u> 	•	Team at Cambridgeshire County Council and (iii) the housing trajectory including the questionnaires completed by landowners, developers or agents. Annually.

Indicator Number	Indicator Description	Policy	<u>Target</u>	Triggers and Actions	Data Source and Frequency of Monitoring
			the Fulbourn and Ida DarwinHospitals site as allocatedthrough Policy E/7.To deliver the redevelopment ofthe Histon & Impington Stationarea as allocated through PolicyE/8.		
<u>M30</u>	<u>Development of</u> <u>Residential Moorings at</u> <u>Chesterton Fen Road,</u> <u>Milton</u>	<u>H/6</u>	<u>To deliver residential boat</u> <u>moorings at Chesterton Fen</u> <u>Road, Milton as allocated</u> <u>through Policy H/6.</u>	Trigger: • No delivery of or progress towards the completion of residential boat moorings at Chesterton Fen Road, Milton by 31 March 2026. <u>Action:</u> Review the circumstances that led to the trigger being met, and then take action as appropriate which may include: • Action to bring forward sites for development, wherever possible in partnership with landowners and developers. • Consider undertaking co- operation with other local authorities, including through duty to co-operate.	 <u>Data compiled using (i)</u> <u>planning applications and</u> <u>committee or delegation</u> <u>reports, and (ii) housing</u> <u>completions and</u> <u>commitments produced by</u> <u>Research & Monitoring</u> <u>Team at Cambridgeshire</u> <u>County Council.</u> <u>Annually.</u>

Indicator Number	Indicator Description	Policy	<u>Target</u>	Triggers and Actions	Data Source and Frequency of Monitoring
<u>M31</u>	Number of homes completed to the accessible and adaptable dwellings M4(2) standard	<u>H/8</u>	That 5% of homes completed on developments of 20 or more dwellings are built to the accessible and adaptable dwellings M4(2) standard.	Trigger: • Less than 5% of homes completed on eligible developments built to the accessible and adaptable dwellings M4(2) standard. Action: Review the circumstances that led to the trigger being met, and then take action as appropriate which may include: • Review Development Management processes. • Review relevant parts of the Local Plan.	 <u>Data compiled using (i)</u> <u>planning applications and</u> <u>committee or delegation</u> <u>reports, and (ii) housing</u> <u>completions produced by</u> <u>Research & Monitoring</u> <u>Team at Cambridgeshire</u> <u>County Council.</u> <u>Annually.</u>
<u>M32</u>	Affordable dwellings permitted as a percentage of all dwellings permitted on sites where the policy requiring affordable dwellings applies	<u>H/9</u>	That all developments of 11 dwellings or more, or on development sites of less than 11 dwellings if the total floorspace exceeds 1,000 sq m, permitted will provide 40% of the dwellings on site as affordable dwellings, unless the exceptions listed in Policy H/9 can be demonstrated.	 <u>Trigger:</u> <u>District wide contextual</u> <u>indicator to inform Local</u> <u>Plan review regarding</u> <u>overall percentage achieved.</u> <u>Less than 40% of dwellings</u> <u>or on all developments of 11</u> <u>or more dwellings, or total</u> <u>floorspace exceeding 1,000</u> <u>sq m, permitted that are</u> <u>anticipated to be affordable</u> <u>dwellings (unless the</u> 	 <u>List of housing</u> <u>developments permitted</u> <u>produced by Research &</u> <u>Monitoring Team at</u> <u>Cambridgeshire County</u> <u>Council.</u> <u>Annually.</u>

Indicator Number	Indicator Description	<u>Policy</u>	<u>Target</u>	Triggers and Actions	Data Source and Frequency of Monitoring
				exceptions listed in Policy H/9 can be demonstrated).	
				Action: Review the circumstances that led to the trigger being met, and then take action as appropriate	
				 which may include: Review Development Management processes. Review relevant parts of the Local Plan. 	

Chapter 8: Building a Strong and Competitive Economy

Indicator Number	Indicator Description	Policy	<u>Target</u>	Triggers and Actions	Data Source and Frequency of Monitoring
<u>M33</u>	[COMBINED WITH M6]				
<u>M34</u>	[COMBINED WITH M6]				
<u>M35</u>	Amount of employmentland lost to non-employment usesi) totalii) within development	<u>E/14</u>	<u>To limit the amount of</u> employment land lost to non- employment uses.	Trigger: • Loss of 5 or more hectares of employment land to non- employment uses in a year. Action:	Business completions (Use Classes B1, B2 and B8) produced by Research & Monitoring Team at Cambridgeshire County Council.
	frameworks			Review the circumstances that	• <u>Annually.</u>

Indicator Number	Indicator Description	Policy	Target	Triggers and Actions	Data Source and Frequency of Monitoring
	iii) <u>to residential</u> <u>development</u>			led to the trigger being met, and then take action as appropriate which may include: • Review Development Management processes. • Review relevant parts of the Local Plan.	
<u>M36</u>	[COMBINED WITH M35]				
<u>M37</u>	Amount of completed and committed floorspace for retail	<u>E/21 –</u> <u>E/23</u>	<u>Contextual indicator, to provide</u> <u>information on delivery of retail</u> <u>developments.</u>	Trigger: • [No specific trigger] • Contextual indicator, to provide information on the implementation of policies to inform Local Plan review. Action: • [No specific action]	 <u>Retail completions and</u> <u>commitments produced by</u> <u>Research & Monitoring</u> <u>Team at Cambridgeshire</u> <u>County Council.</u> <u>Annually.</u>
<u>M38</u>	Progress and development on allocations at Cambridge Science Park, land south of Cambridge Biomedical Campus, Fulbourn Road East, for employment uses (Policies E/3 and E/4), Papworth Hospital, Histon & Impington	<u>E/1 –</u> <u>E/5,</u> <u>E/8,</u> <u>H/1:a,</u> <u>H/1:f,</u> <u>H/2,</u> <u>H/3</u>	That all proposals for employment development or redevelopment on the Cambridge Science Park are consistent with Policy E/1.To deliver new employment development at land south of Cambridge Biomedical Campus, Fulbourn Road East,	Trigger: • Policy E/1: Cambridge <u>Science Park</u> • No specific trigger. Monitor development on Cambridge Science Park and compliance with the policy.	 <u>Business, retail and other</u> <u>use completions and</u> <u>commitments produced by</u> <u>Research & Monitoring</u> <u>Team at Cambridgeshire</u> <u>County Council.</u> <u>Annually.</u>

Indicator Number	Indicator Description	Policy	<u>Target</u>	Triggers and Actions	Data Source and Frequency of Monitoring
	Station area, , Dales Manor Business Park (Sawston), Green End Industrial Estate (Gamlingay), Bayer CropScience Site (Hauxton), and Papworth Everard West Central		Longstanton (North of Hattons Road), Pampisford (West of Eastern Counties Leather), Over (Norman Way) and Papworth Everard (Ermine Street South) allocated through Policies E/1B, E/2-E/4. To deliver the reuse or redevelopment of the Papworth Hospital site as allocated through Policy E/5. To deliver the redevelopment of the Histon & Impington Station area as allocated through Policy E/8.	Cambridge Biomedical Campus No delivery of, or progress towards, the completion of employment development by 31 March 2026. Policy E/2: Fulbourn Road East No delivery of, or progress towards, the completion of employment development by 31 March 2026.	
			To deliver the redevelopment of Dales Manor Business Park, Sawston as allocated through Policy H/1:a. To deliver the redevelopment of Green End Industrial Estate, Gamlingay as allocated through Policy H/1:f.	 Policies E/3 and E/4: <u>Allocations for Employment</u> <u>Uses</u> <u>No delivery of, or</u> <u>progress towards, the</u> <u>completion of</u> <u>employment</u> <u>development by 31</u> <u>March 2026.</u> 	

Indicator Number	Indicator Description	Policy	<u>Target</u>	<u>Tr</u> i	iggers and Actions	Data Source and Frequency of Monitoring
			To deliver residential-led mixed use development at the former Bayer CropScience site as allocated through Policy H/2. That all proposals for the redevelopment of land within Papworth West Central area are consistent with Policy H/3.	•	Policy E/8: Mixed-UseDevelopment in Histon &Impington Station Area	
				•	Policy H/1f: Green EndIndustrial Estate, Gamlingay•No delivery of, orprogress towards, thecompletion ofemploymentdevelopment by 31March 2026.	

Indicator Number	Indicator Description	Policy	<u>Target</u>	Triggers and Actions	Data Source and Frequency of Monitoring
				 <u>No delivery of, or</u> progress towards, the <u>completion of</u> <u>employment</u> <u>development by 31</u> <u>March 2026.</u> 	
				Policy H/3: Papworth <u>Everard West Central</u> <u>No specific trigger.</u> <u>Monitor delivery of</u> <u>mixed uses in the policy</u> <u>area.</u>	
				Action: Review the circumstances that led to the trigger being met, and then take action as appropriate which may include: • Action to bring forward sites for development, wherever possible in partnership with landowners and developers. • Action to secure the timely	

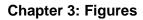
Chapter 9: Promoting Successful Communities

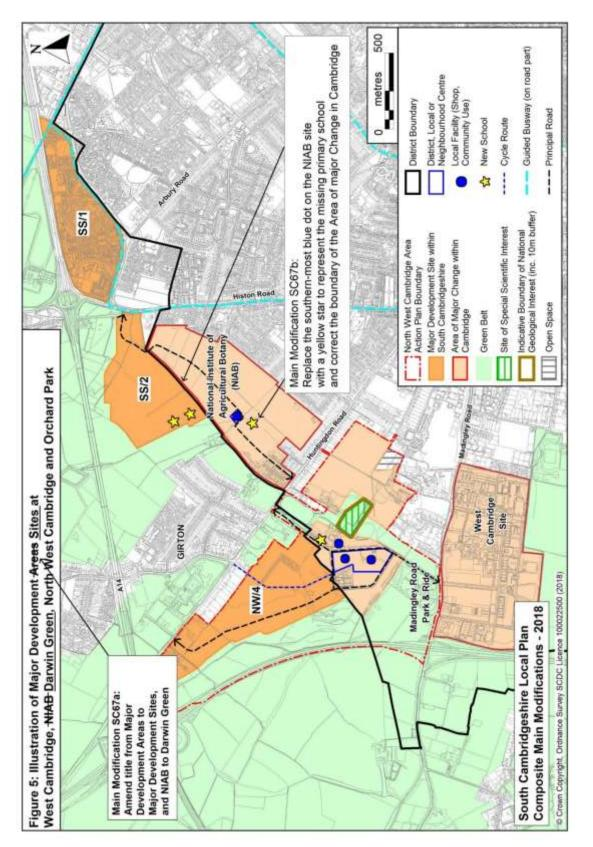
Indicator Number	Indicator Description	Policy	<u>Target</u>	Triggers and Actions	Data Source and Frequency of Monitoring
<u>M39</u>	Progress of open space allocations	<u>SC/1</u>	<u>To deliver the extensions to</u> <u>existing recreation grounds and</u> <u>new sites for open space</u> <u>allocated through Policy SC/1.</u>	Trigger: • No delivery of, or progress towards, the completion of the open space allocations by 31 March 2026. Action: Review the circumstances that led to the trigger being met, including with relevant Parish Councils, and then take action as appropriate which may include: • Action to bring forward sites for development, wherever possible in partnership with landowners and developers. • Review relevant parts of the Local Plan.	 <u>Data compiled from the</u> <u>Council's planning database</u> <u>and qualitative data</u> <u>provided by Parish</u> <u>Councils.</u> <u>Annually.</u>
<u>M40</u>	Loss of recreation areas, allotments and community orchards resulting from new developments	<u>SC/9</u>	<u>To restrict the loss of recreation</u> <u>areas, allotments and</u> <u>community orchards to other</u> <u>uses.</u>	Trigger: • One or more developments completed resulting in the loss of recreation areas, allotments and community orchards to other uses, where the requirements of Policy SC/9 have not been met.	Data compiled using (i) housing, business, retail and other use completions and commitments produced by Research & Monitoring Team at Cambridgeshire County Council and (ii) Council's Recreation Study which identifies recreation

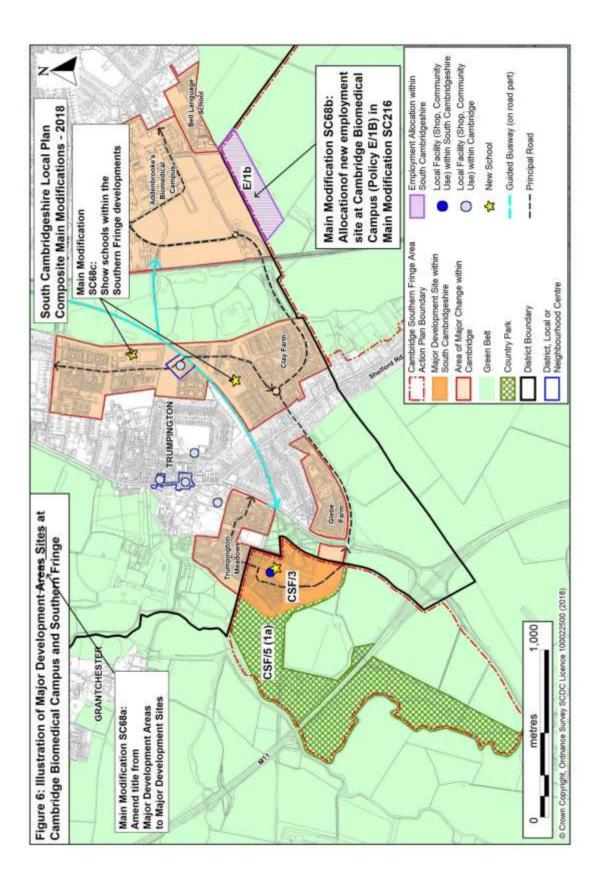
Indicator Number	Indicator Description	Policy	<u>Target</u>	Triggers and Actions	Data Source and Frequency of Monitoring
				Action: <u>Review the circumstances that</u> <u>led to the trigger being met, and</u> <u>then take action as appropriate</u> <u>which may include:</u> • <u>Review Development</u> <u>Management processes.</u>	areas, allotments and community orchards. • <u>Annually.</u>
<u>M41</u>	Provision of open space, outdoor recreation and children's play space resulting from new developments	<u>SC/7,</u> <u>SC/8</u>	<u>Contextual indicator, to provide</u> <u>information on the provision of</u> <u>allotments, community</u> <u>orchards, sports pitches, other</u> <u>outdoor sports facilities, and</u> <u>children's play space in new</u> <u>residential developments.</u>	 <u>Trigger:</u> <u>[No specific trigger]</u> <u>Contextual indicator, to</u> provide information on the implementation of policies to inform Local Plan review. <u>Action:</u> <u>[No specific action]</u> 	 <u>Data compiled using (i)</u> <u>housing completions</u> <u>produced by Research &</u> <u>Monitoring Team at</u> <u>Cambridgeshire County</u> <u>Council, (ii) information</u> <u>submitted with planning</u> <u>applications, and (iii)</u> <u>monitoring of s106</u> <u>agreements.</u> <u>Only includes developments</u> <u>that are wholly completed or</u> <u>where a phase of a major</u> <u>development has been</u> <u>wholly completed.</u> Annually.

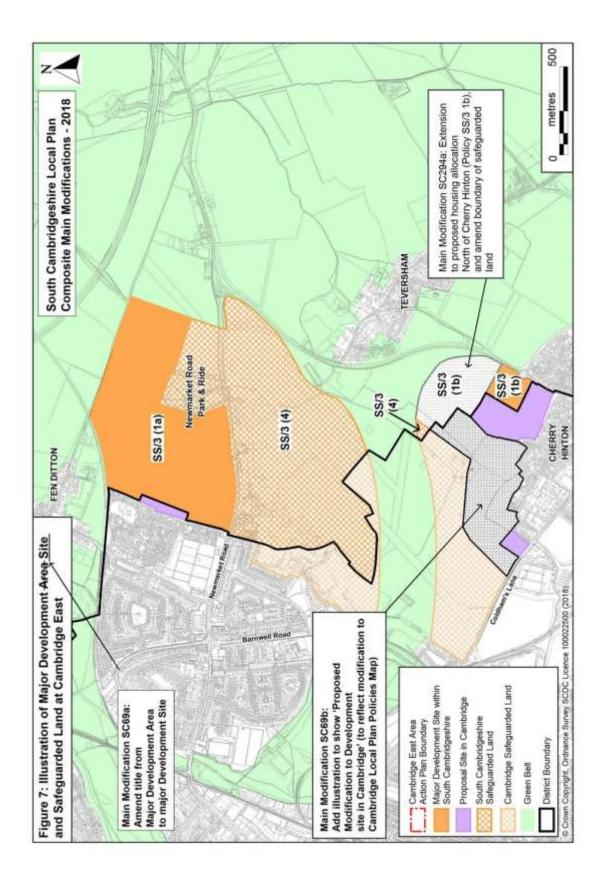
Chapter 10: Promoting and Delivering Sustainable Transport and Infrastructure

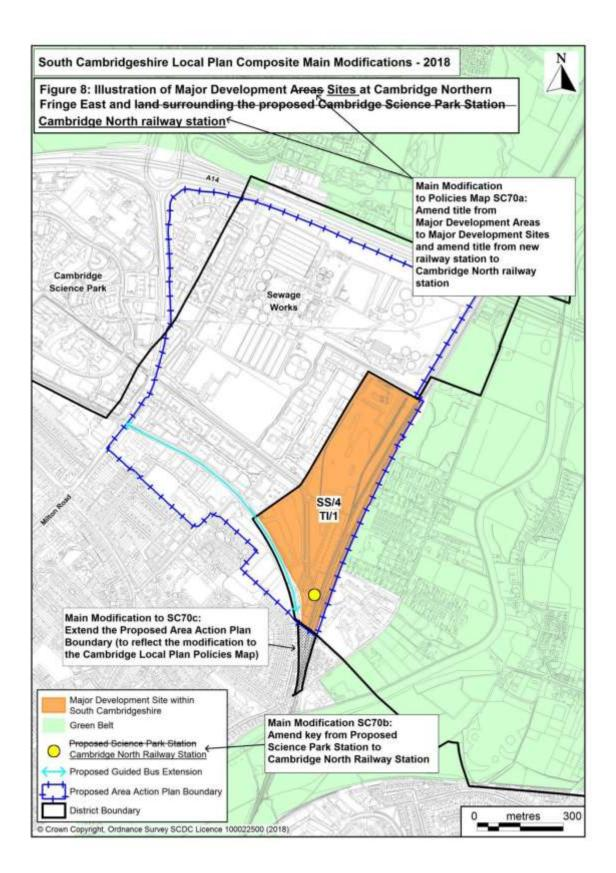
Indicator Number	Indicator Description	Policy	<u>Target</u>	Triggers and Actions	Data Source and Frequency of Monitoring
<u>M42</u>	Investment secured for infrastructure and community facilities through developer contributions	<u>TI/8</u>	Contextual indicator, to provide information regarding securing of necessary facilities and / or contributions to support all new development.	Trigger: • [No specific trigger] • Contextual indicator, to provide information on the implementation of policies to inform Local Plan review. Action: • [No specific action]	 Monitoring of contributions secured through s106 agreements and CIL compiled by South Cambridgeshire District Council and Cambridgeshire County Council. Requirements for the implementation and monitoring of CIL are detailed in the CIL Regulations. Once South Cambridgeshire District Council has adopted a CIL Charging Schedule, information on the collection and spending of monies will be included in the Annual Monitoring Report. Annually.











Chapter 6: Figures

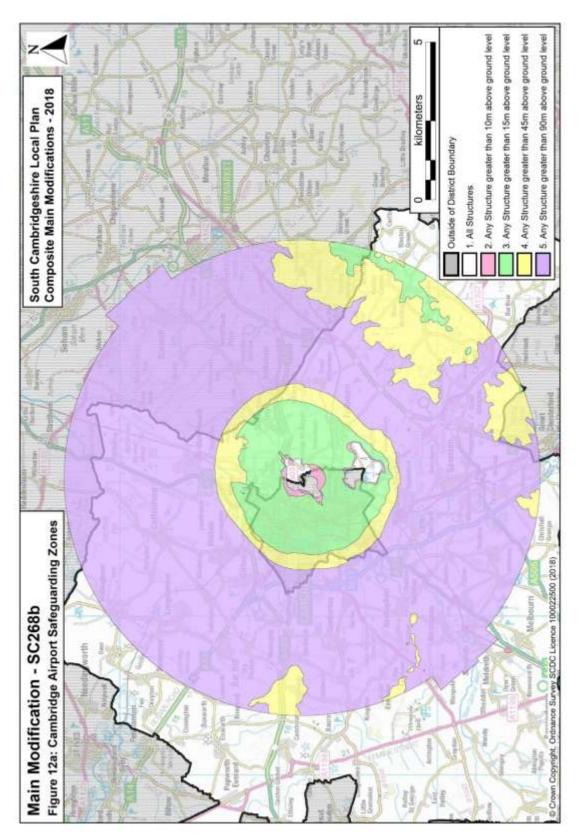
Modification No. SC199

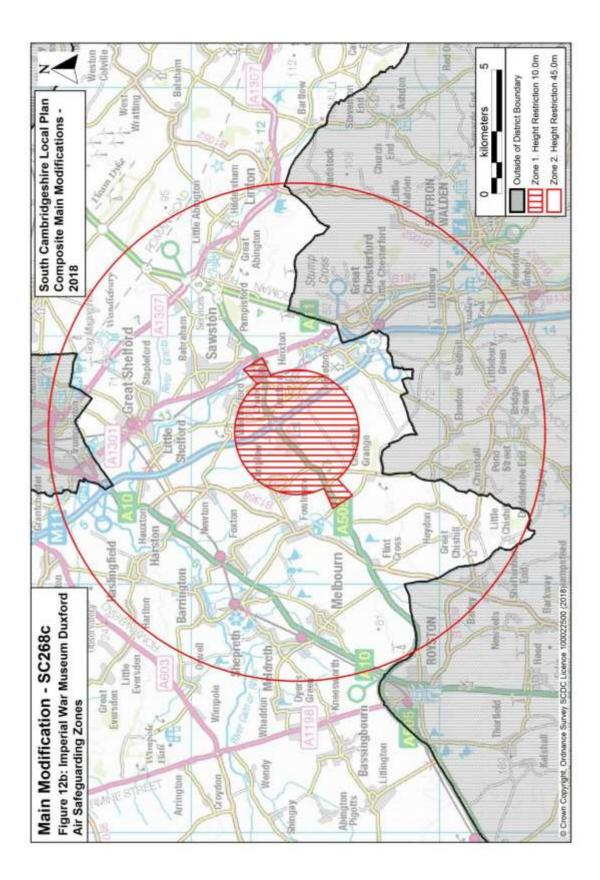
Replace Figure 10:

Figure 10: Minimum gross internal floor areas and storage (m²)

Number of	Number of bed	1 storey	2 storey	<u>3 storey</u>	<u>Built in</u>
bedrooms	spaces(persons	dwellings	dwellings	dwellings	storage
<u>(b)</u>					
<u>1b</u>	<u>1p</u>	<u>39 (37)</u>			<u>1.0</u>
	<u>2p</u>	<u>50</u>	<u>58</u>		<u>1.5</u>
<u>2b</u>	<u>3p</u>	<u>61</u>	<u>70</u>		2.0
	<u>4p</u>	<u>70</u>	<u>79</u>		
<u>3b</u>	<u>4p</u>	<u>74</u>	<u>84</u>	<u>90</u>	2.5
	<u>5p</u>	<u>86</u>	<u>93</u>	<u>99</u>	
	<u>6p</u>	<u>95</u>	<u>102</u>	<u>108</u>	
<u>4b</u>	<u>5p</u>	<u>90</u>	<u>97</u>	<u>103</u>	<u>3.0</u>
	<u>6p</u>	<u>99</u>	<u>106</u>	<u>112</u>	
	<u>7p</u>	108	115	121]
	<u>8p</u>	117	124	130]
<u>5b</u>	<u>6p</u>	103	110	116	3.5
	<u>7p</u>	112	119	125]
	<u>8p</u>	121	128	134]
<u>6b</u>	7p	116	123	129	<u>4.0</u>
	<u>8p</u>	125	132	138	

Chapter 10: Figures





Appendices:

Main Modification No. SC273

Add a new Appendix Aa after Appendix A.

New Appendix Aa: Five-Year Housing Land Supply

Five-year housing land supply will be calculated using the Liverpool methodology, which has been determined as appropriate for Cambridge and South Cambridgeshire and which spreads any shortfall in supply at the point of calculation over the remainder of the plan period. A 20% buffer is also included in response to historic levels of delivery.

The methodology for calculating five-year housing land supply is set out in figure <u>A1 below:</u>

Figure A1: Methodology for Calculating Five-Year Supply

(a) Housing	Net number of new homes required in the plan period (2011 to
requirement in the	2031) as set out in Policy S/5 of the South Cambridgeshire Local
plan period	Plan and Policy 3 of the Cambridge Local Plan.
(b) Completions so	Net number of new homes completed so far in the plan period, as
far in the plan period	set out in the Annual Monitoring Report.
(c) Number of	Calculated by subtracting the net number of homes completed so
dwellings left to	far in the plan period from the housing requirement.
deliver in the plan	
<u>period (= a - b)</u>	
(d) Number of years	Number of years of the plan period left in which to deliver the
of plan period left	housing requirement.
(e) Annualised	Calculated by dividing the number of dwellings left to deliver by
average requirement	the number of years of the plan period left.
for the remainder of	
the plan period	
$(= c \div d)$	
(f) Five year supply	The requirement to meet in the next five year period. Calculated
requirement (= e x 5)	by multiplying the annualised average requirement by five.
(g) 20% buffer to be	A 20% buffer in addition to the five year supply requirement
added to the five	should be added in response to historic levels of delivery
year supply	
requirement	
$\overline{(= f \times 0.2)}$	
(h) Five year supply	Five year supply requirement plus 20% buffer, against which
requirement with	predicted housing supply is assessed.
20% buffer (= f + g)	
(i) Number of	Net number of new homes predicted to be completed in the five
dwellings predicted	year period, as set out in the housing trajectory published in the
to be completed in	Annual Monitoring Report.
the five year period	
(j) Five year supply	Calculated by dividing the number of dwellings predicted to be
$\frac{(j) + i + i + j}{(j + i + h + x - 5)}$	completed in the five year period by the five year supply
<u>1-1+11×31</u>	requirement with the 20% buffer, and then multiplying by five.
	requirement with the 20% burler, and then multiplying by inve.

Figures A2 and A3 below summarise the housing land supply position for South Cambridgeshire and Cambridge individually and jointly as at November 2017 for the five-year periods 2017-2022 and 2018-2023, as contained in the Annual Monitoring Reports 2017. The Councils both individually and jointly demonstrate a five year housing land supply using the methodology above. The Council's five year supply will be published each year in their Annual Monitoring Reports. These should be consulted for the most up to date position on housing supply.

Figure A2: Five-Year Housing Land Supply Position at November 2017 for 2017	
2022	

	<u>Cambridge</u>	South Cambridge- shire	Cambridge & South Cambridgeshire	
(a) Housing		51116	Cambridgesnite	
requirement 2011 to	<u>14,000</u>	19,500	<u>33,500</u>	
2031	14,000	13,300	<u>33,300</u>	
(b) Completions up				
to 31 March 2017	<u>4,932</u>	<u>3,970</u>	<u>8,902</u>	
(c) Number of				
dwellings left to				
deliver in the plan	<u>9,068</u>	<u>15,530</u>	<u>24,598</u>	
period (= a - b)				
(d) Number of years	44	44		
of plan period left	<u>14</u>	<u>14</u>	<u>14</u>	
(e) Annualised				
average requirement				
for the remainder of	<u>648</u>	<u>1,109</u>	<u>1,757</u>	
<u>the plan period (= c ÷</u>				
<u>d)</u>				
(f) Five year supply	3,239	5,546	8,785	
<u>requirement (= e x 5)</u>	3,239	<u>3,340</u>	0,705	
(g) 20% buffer to be				
added to the five year	648	1,109	1,757	
supply requirement	<u>0+0</u>	1,100	<u>-1,101</u>	
<u>(= f x 0.2)</u>				
(h) Five year supply				
requirement with	<u>3,886</u>	<u>6,656</u>	<u>10,542</u>	
<u>20% buffer (= f + g)</u>				
(i) Number of				
dwellings predicted				
to be completed in	<u>4,201</u>	7,235	11,436	
the five year period				
(1 April 2017 to 31 March 2022)				
March 2022)				
(j) Five year supply (=	<u>5.4</u>	<u>5.4</u>	5.4	
<u>i ÷ h x 5)</u>				

Source: Cambridge Annual Monitoring Report 2017 and South Cambridgeshire Annual Monitoring Report 2017

Figure A3: Five-Year Housing Land Supply Position at November 2017 for 2018-2023

	O a ma la mi dan a	South Cambridge-	Cambridge & South		
	<u>Cambridge</u>	shire	Cambridgeshire		
(a) Housing requirement 2011 to 2031	<u>14,000</u>	<u>19,500</u>	<u>33,500</u>		
(b) Completions up to 31 March 2018	<u>6,267</u>	<u>4,629</u>	<u>10,896</u>		
<u>(c) Number of</u> <u>dwellings left to</u> <u>deliver in the plan</u> <u>period (= a - b)</u>	<u>7,733</u>	<u>14,871</u>	<u>22,604</u>		
(d) Number of years of plan period left	<u>13</u>	<u>13</u>	<u>13</u>		
(e) Annualised average requirement for the remainder of the plan period (= c ÷ d)	<u>595</u>	<u>1,144</u>	<u>1,739</u>		
(f) Five year supply requirement (= e x 5)	<u>2,974</u>	<u>5,720</u>	<u>8,694</u>		
(g) 20% buffer to be added to the five year supply requirement (= f x 0.2)	<u>595</u>	<u>1,144</u>	<u>1,739</u>		
(h) Five year supply requirement with 20% buffer (= f + q)	<u>3,569</u>	<u>6,864</u>	<u>10,433</u>		
(i) Number of dwellings predicted to be completed in the five year period (1 April 2018 to 31 March 2023)	<u>3,874</u>	<u>8,197</u>	<u>12,071</u>		
(j) Five year supply (= i ÷ h x 5)	<u>5.4</u>	<u>6.0</u>	<u>5.8</u>		

Source: Cambridge Annual Monitoring Report 2017 and South Cambridgeshire Annual Monitoring Report 2017

Figure A4 below shows that it is anticipated that based on the housing trajectory as at November 2017 it is anticipated that there will be a rolling five-year housing land supply continuing for the remainder of the plan period. The housing supply data will be updated annually and published in the Annual Monitoring Report.

Figure A4: Rolling Five Year Supply

	<u>2017-</u> 2022	<u>2018-</u> 2023	<u>2019-</u> <u>2024</u>	<u>2020-</u> 2025	<u>2021-</u> <u>2026</u>	<u>2022-</u> <u>2027</u>	<u>2023-</u> 2028	<u>2024-</u> <u>2029</u>	<u>2025-</u> <u>2030</u>	<u>2026-</u> <u>2031</u>
<u>Cambridge</u>	<u>5.4</u>	<u>5.4</u>	<u>6.0</u>	<u>6.2</u>	<u>6.2</u>	<u>6.2</u>	<u>5.8</u>	<u>5.3</u>	<u>5.3</u>	<u>5.5</u>
<u>South</u> <u>Cambridgeshire</u>	<u>5.4</u>	<u>6.0</u>	<u>6.3</u>	<u>6.3</u>	<u>6.4</u>	<u>6.5</u>	<u>6.9</u>	<u>7.7</u>	<u>8.9</u>	<u>11.4</u>
Cambridge & South Cambridgeshire	<u>5.4</u>	<u>5.8</u>	<u>6.2</u>	<u>6.3</u>	<u>6.3</u>	<u>6.4</u>	<u>6.5</u>	<u>6.8</u>	<u>7.6</u>	<u>9.1</u>

Source: Cambridge Annual Monitoring Report 2017 and South Cambridgeshire Annual Monitoring Report 2017

Figure A5 below shows past and projected completions for Cambridge and South Cambridgeshire over the plan period (2011/12 to 2030/31). In total, the plans must make provision for a minimum of 33,500 homes over this period, which is represented in the graph by the black 'plan' line (the combined annual housing requirement of 1,675 net homes). It also includes a 'manage' line, which shows the outstanding balance of completions relative to cumulative delivery.

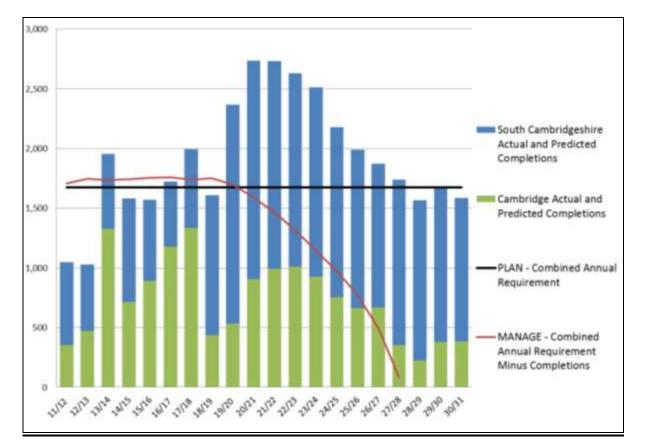


Figure A5: Past and Projected completions 2011/12 to 2030/31

Figure A6 below provides a summary of the broad distribution and main sources of supply of the housing provision set out in the plans.

Figure A6: Distribution and supply of housing provision

		I	T			
-	2011/12 - 2015/16	<u>2016/17</u> <u>-</u> 2020/21	<u>2021/22</u> - 2025/26	<u>2026/27</u> - 2030/31	<u>Post</u> 2031	<u>Totals</u>
Actual Completions						
Cambridge	<u>3,754</u>	<u>1,178</u>	<u>-</u>	<u>-</u>	-	<u>4,932</u>
South Cambridgeshire	<u>3,427</u>	<u>543</u>	<u>-</u>	=	=	<u>3,970</u>
Cambridge Urban Area						
Cambridge - existing allocations	-	<u>226</u>	<u>304</u>	<u>289</u>	<u>0</u>	<u>819</u>
Cambridge - new allocations	:	<u>131</u>	<u>613</u>	<u>579</u>	<u>0</u>	<u>1,323</u>
South Cambridgeshire - existing allocations	_	<u>42</u>	<u>105</u>	<u>0</u>	<u>0</u>	<u>147</u>
Cambridge Fringe Sites						
Cambridge - existing allocations	-	<u>2,227</u>	<u>2,595</u>	<u>521</u>	<u>0</u>	<u>5,343</u>
Cambridge - new allocations	-	<u>190</u>	<u>240</u>	<u>0</u>	<u>0</u>	<u>430</u>
South Cambridgeshire - existing allocations	-	<u>894</u>	<u>1,879</u>	<u>1,378</u>	<u>250</u>	<u>4,151</u>
New Settlements						
South Cambridgeshire - existing allocations	-	<u>703</u>	<u>1,250</u>	<u>1,250</u>	<u>6,784</u>	<u>3,203</u>
South Cambridgeshire - new allocations	-	<u>0</u>	<u>1,660</u>	<u>2,000</u>	<u>8,840</u>	<u>3,660</u>
Rural Area						
South Cambridgeshire - existing allocations	-	<u>522</u>	<u>100</u>	<u>53</u>	<u>0</u>	<u>675</u>
South Cambridgeshire - new allocations	-	<u>674</u>	<u>1,185</u>	<u>750</u>	<u>935</u>	<u>2,609</u>
Unallocated Sites with Planning Pe	ermission	or Resolut	tion to Gra	nt Plannin	g Permis	ssion
Cambridge	-	<u>313</u>	<u>40</u>	<u>0</u>	<u>0</u>	<u>353</u>
South Cambridgeshire	-	<u>2,608</u>	<u>613</u>	<u>0</u>	<u>0</u>	<u>3,221</u>
Windfall Allowance						
Cambridge	-	<u>123</u>	<u>553</u>	<u>618</u>	<u>0</u>	<u>1,294</u>
South Cambridgeshire	-	<u>50</u>	<u>900</u>	<u>1,000</u>	<u>0</u>	<u>1,950</u>
-	7,181	<u>10,424</u>	<u>12,037</u>	<u>8,438</u>	<u>16,80</u> 9	<u>38,080</u>

For more details on the individual sites that comprise the above joint housing trajectory, please refer to the latest Annual Monitoring Report for each authority.

Modification No. 284

Add new Appendix D detailing the Strategic Policies to be used in the preparation Neighbourhood Plans.

New Appendix D: Strategic Policies in South Cambridgeshire

Strategic Policies in South Cambridgeshire

According to the National Planning Policy Framework (NPPF) a local planning authority should set out clearly the strategic policies for their area (para 184). There is guidance provided at national level for identifying strategic polices both within the National Planning Policy Framework (NPPF) – paragraph 156 and the National Planning Practice Guidance (NPPG) (paragraph 074 -077 Ref ID: 41-074-20140306).

The Council has used this to identify the strategic policies in the Submission Local Plan.

The Criteria used for identifying Strategic Policies Extract from NPPF

Local planning authorities should set out the strategic priorities for the area in the Local Plan. This should include strategic policies to deliver:

1. the homes and jobs needed in the area;

2. the provision of retail, leisure and other commercial development;

3. the provision of infrastructure for transport, telecommunications, waste

management, water supply, wastewater, flood risk and coastal change

management, and the provision of minerals and energy (including heat);

4. the provision of health, security, community and cultural infrastructure and other local facilities; and

5. climate change mitigation and adaptation, conservation and enhancement of the natural and historic environment, including landscape.

Extract from NPPG

When reaching a view on whether a policy is a strategic policy the following are useful considerations:

A. whether the policy sets out an overarching direction or objective

B. whether the policy seeks to shape the broad characteristics of development **C.** the scale at which the policy is intended to operate

D. whether the policy sets a framework for decisions on how competing priorities should be balanced

E. whether the policy sets a standard or other requirement that is essential to achieving the wider vision and aspirations in the Local Plan

F. in the case of site allocations, whether bringing the site forward is central to achieving the vision and aspirations of the Local Plan

G. whether the Local Plan identifies the policy as being strategic

<u>These criteria have been used to identify why a policy is considered to be strategic</u> – for NPPF criteria from 1-5 and for NPPG from A-G. The following table identifies the strategic policies in the Submission Local Plan.

Table identifying Strategic Policies in the Submission Local Plan

All policies in the Submission Local Plan are listed with Strategic Policies highlighted in grey.

Policy in Proposed Submission	NPPF	NPPG	Comments
Local Plan	Guidance	Defining	<u>comments</u>
	(Para 156)		
	<u>(Faia 150)</u>	strategic	
S/1 Vision		policies	Overarching vision of plan
S/2 Objectives of the Local Plan	1,2,3,4,5	<u>A</u> A	Overarching objectives of plan
	1,2,3,4,3		
S/3 Presumption in Favour of		<u>ABC</u>	Policy setting out an overarching objective
Sustainable Development		10	Policy setting out an overarching
S/4: Cambridge Green Belt		<u>AC</u>	
			objective. Essential to delivery of development
			strategy of plan
S/5 Provision of New Jobs and	1	AC	Strategic to delivery of homes and
Homes	<u>1</u>	AC	
	1	ADCEE	jobs Boliov actting out an overershing
S/6 The Development Strategy	<u>1</u>	ABCEF	Policy setting out an overarching
to 2031		DOF	objective Deliverenting out on overenting
S/7 Development Frameworks	<u>1</u>	BCE	Policy setting out an overarching
		505	objective
S/8 Rural Centres		<u>BCE</u>	Strategic to deliver development
			strategy of Local Plan
S/9 Minor Rural Centres		<u>BCE</u>	Strategic to deliver development
			strategy of Local Plan
S/10 Group Villages		BCE	Strategic to deliver development
			strategy of Local Plan
S/11 Infill Villages		BCE	Strategic to deliver development
			strategy of Local Plan
S/12 Phasing, Delivery and	<u>1</u>	<u>A</u>	Policy setting out an overarching
Monitoring			objective of plan
SS/1 Orchard Park	<u>1,2,3,4,5</u>	<u>DFG</u>	Strategic to delivery of homes and
			jobs. Site allocation
SS/2 North West Cambridge -	<u>1,2,3,4,5</u>	<u>DFG</u>	Strategic to delivery of homes and
Land between Huntingdon			jobs. Site allocation
Road and Histon Road			
SS/3 Cambridge East	<u>1</u>	<u>DFG</u>	Strategic to delivery of homes and
			jobs. Site allocation. Needs to be
			read with Cambridge East Area
			Action Plan.
SS/4 Cambridge Northern	<u>1,2,3,4,5</u>	DFG	Strategic to delivery of homes and
Fringe East and land			jobs. Site allocation
surrounding the proposed			
Cambridge Science Park			
Station	40045	DEC	
SS/5 Waterbeach New Town	<u>1,2,3,4,5</u>	DFG	Strategic to delivery of homes and
	4.0.0.4.5	DEO	jobs. Site allocation
SS/6 New Village at Bourn	<u>1,2,3,4,5</u>	DFG	Strategic to delivery of homes and
Airfield		DFC	jobs. Site allocation
SS/7: Northstowe Extension	<u>1</u>	DFG	Strategic to delivery of homes and
00/0 0 1 1		626	jobs. Site allocation
SS/8: Cambourne West	<u>1,2,3,4,5</u>	DFG	Strategic to delivery of homes and
	_		jobs. Site allocation
CC/1 Mitigation and Adaptation	<u>5</u>	<u>ABEG</u>	Strategic to deliver climate change

Policy in Proposed Submission	NDDE	NPPG	Commonto
Policy in Proposed Submission Local Plan	<u>NPPF</u> Guidance		Comments
Local Plan		<u>Defining</u>	
	<u>(Para 156)</u>	strategic	
to Olimete Oberene		policies	mitingtion and adaption
to Climate Change		DE	mitigation and adaption
CC/2 Renewable and Low	<u>5</u>	BE	Strategic to deliver climate change
Carbon Energy Generation	_		mitigation and adaption
CC/3 Renewable and Low	<u>5</u>	BE	Strategic to deliver climate change
Carbon Energy in New			mitigation and adaption
<u>Developments</u>			
CC/4 Sustainable Design and	<u>3,5</u>	<u>ABC</u>	Policy setting out an overarching
<u>Construction</u>			objective. Policy seeking to shape
			broad characteristics of
			development
CC/5 Sustainable Show Homes	<u>5</u>	<u>E</u>	Strategic to deliver climate change
			mitigation and adaption
CC/6 Construction Methods		<u>AC</u>	Policy seeking to shape broad
			characteristics of development
CC/7 Water Quality	<u>5</u>	ABDE	Policy setting out an overarching
	_		objective
CC/8 Sustainable Drainage	<u>5</u>	ABDE	Policy setting out an overarching
Systems	-		objective
CC/9 Managing Flood Risk	<u>3,5</u>	ABCDE	Policy setting out an overarching
			objective
HQ/1 Design Principles		ABCE	Policy seeking to shape broad
<u> </u>		<u></u>	characteristics of development
HQ/2 Public Art and New			Policy that local community could
Development			review to be specific for their area.
NH/1: Conservation Area and	5	B	Strategic to the setting of new town
Green Separation at	<u> </u>	-	of Northstowe
Longstanton			<u></u>
NH/2 Protecting and enhancing	<u>5</u>	ABDE	Policy setting out an overarching
Landscape Character	-		objective
NH/3 Protecting Agricultural	<u>5</u>	ADE	Policy setting out an overarching
Land	<u> </u>	<u></u>	objective
NH/4 Biodiversity	<u>5</u>	ADE	Policy setting out an overarching
<u>Intra Ploartoronty</u>	≚		objective
NH/5 Sites of Biodiversity or	<u>5</u>	ADE	Policy setting out an overarching
Geological Importance	<u> </u>	<u></u>	objective
NH/6 Green Infrastructure	<u>5</u>	ABCE	Policy setting out an overarching
	<u> </u>	<u></u>	objective
NH/7 Ancient Woodlands and	<u>5</u>	ADE	Policy setting out an overarching
Veteran Trees	<u> </u>		objective
NH/8 Mitigating the Impact of	<u>5</u>	ABDE	Policy setting out an overarching
Development in and adjoining	<u> </u>		objective.
the Green Belt			
NH/9 Redevelopment of	5	ABDE	Policy setting out an overarching
Previously Developed Sites and	<u> </u>		objective
Infilling in the Green Belt			
NH/10 Recreation in the Green	5	ABDE	Policy setting out an overarching
Belt	<u> </u>	<u>ADDE</u>	objective
NH/11 Protected Village			Local communities may have parish
Amenity Areas			specific policy for protecting green
			spaces within their area.
L	I		

Policy in Proposed Submission	NPPF	NPPG	Commonts
Local Plan	<u>Guidance</u>	Defining	<u>Comments</u>
	(Para 156)	strategic	
	<u>(Fala 150)</u>	policies	
NH/12 Local Green Space		<u>poneice</u>	Local communities may have parish
			specific policy for protecting green
			spaces within their area.
NH/13 Important Countryside			Local communities may have parish
Frontage			specific policy to protect views for
			their area.
NH/14 Heritage Assets	<u>5</u>	<u>AB</u>	Policy setting out an overarching
			objective
NH/15 Heritage Assets and	<u>5</u>	<u>AB</u>	Policy setting out an overarching
Adapting to Climate Change			objective
H/1 Allocations for Residential	<u>1</u>	<u>CF</u>	Strategic to delivery of homes and
Development at Villages	_		jobs. Site allocation
H/2 Bayer CropScience Site,	<u>1</u>	E	Strategic to delivery of homes and
Hauxton			jobs. Site allocation
H/3 Papworth Everard West			Local community may have parish
Central			specific aspirations for this area
H/4 Fen Drayton Former Land Settlement Association Estate			Local community may have parish specific aspirations for this area.
H/5 South of A1307, Linton			Local community may have parish specific aspirations for this area.
H/6 Residential Moorings	<u>1</u>		Site allocation
H/7 Housing Density	<u>1</u>	ABC	Policy seeking to shape broad
The Housing Density	–	ADC	characteristics of development
H/8 Housing Mix	<u>1</u>	ABC	Policy setting out an overarching
<u></u>	<u> </u>	<u></u>	objective
H/9 Affordable Housing	<u>1</u>	ACDE	Policy setting out an overarching
	—		objective
H/10 Rural Exception Site	<u>1</u>	ACDE	Policy setting out an overarching
Affordable Housing	_		objective
H/11 Residential Space	<u>1</u>	ABC	Policy setting out an overarching
Standards for Market Housing			<u>objective</u>
H/12 Extensions to Dwellings in	<u>1</u>	ABC	Policy setting out an overarching
the Countryside			<u>objective</u>
H/13 Replacement Dwellings in	<u>1</u>	<u>ABC</u>	Policy setting out an overarching
the Countryside			objective
H/14 Countryside Dwellings of	<u>1</u>	<u>ABC</u>	Policy setting out an overarching
Exceptional Quality			objective
H/15 Development of Besidential Cardons	<u>1</u>	<u>ABC</u>	Policy setting out an overarching
Residential Gardens	1	APC	objective Bolicy setting out an overarching
H/16 Re-use of Buildings in the Countryside for Residential	<u>1</u>	<u>ABC</u>	Policy setting out an overarching objective
Use			
H/17: Working at Home	<u>1</u>	ABC	Policy setting out an overarching
<u>na na montang at nome</u>	<u> </u>	<u>ABC</u>	objective
H/18 Dwellings to Support a	<u>1</u>	ABC	Policy setting out an overarching
Rural-based Enterprise	-		objective
H/19 Provision for Gypsies and	<u>1</u>	ACE	Policy setting out an overarching
Travellers and Travelling			objective
Showpeople			
H/20 Gypsy and Traveller	<u>1</u>	ABE	Policy setting out an overarching

FormulationInitial Guidance (Para 156)Defining strategic policyProvision at New CommunitiesObjectiveProvision at New CommunitiesObjectiveInternet New CommunitiesObjectiveShowpeople Sites on Developed SitesImited SitesProvision of Grupsy and Traveling Sites, and TravelingImited SitesProvision of Grupsy and Traveling CommunitiesImited SitesProvision Site Class B1Imited Site Site allocationProvision Site Site Site Site Site Site Site Site	Policy in Proposed Submission	NPPF	NPPG	Comments
Image: Provision at New CommunitiesStrategicProvision at New Communities0H/21 Proposals for Gypsies, Travellers and Travelling Showpeople Sites on Unallocated Land Outside Development Frameworks1H/22 Design of Gypsy and Showpeople Sites, and Travelling Showpeople Sites, and Travelling Showpeople Sites, and Travelling Showpeople Sites1H/22 Design of Gypsy and Science Park1H/22 Design of Gypsy and Science Park1E/27 Hubourn Road East E/27 Hubourn Road East1FStrategic to delivery of homes and jobs. Site allocationE/27 Hubourn Road East E/27 Hubourn Road East1E/3 Allocations for Class B1 B2 and B8 Employment Uses1E/3 Allocations for Class B1, B2 and B8 Employment Uses1E/4 Molocations for Class B1, Dustration1E/3 Allocation24,5BMuseum at special coadelivery of homes and jobs. Site allocationE/6 Imperial War Museum at Dustration24,5BMuseum at special case as nationally important.E/3 Promotion of Clusters1ABD ObjectiveABD Policy setting out an overarching objectiveE/10 Shared Social Spaces in E/11 Large Scale Warehousing antea1BABD objectiveE/12 New Employment Land antea1BPolicy setting out an overarching objectiveE/10 Shared Social Spaces in E/11 ABB Policy setting out an overarching objectiveE/11 Large Scale Warehousing antea1ABD Policy setting out				<u>comments</u>
Provision at New Communities policies H/21 Proposals for Gypsies, Travellers and Travelling Showpeople Sites on Unallocated Land Outside 1 AE objective Period Sites on Unallocated Land Outside 1 ABC Policy setting out an overarching objective Browpeople Sites 1 ABC Policy setting out an overarching objective Showpeople Sites 1 E Strategic to delivery of homes and jobs. Site allocation Science Park 1 E Strategic to delivery of homes and jobs. Site allocation E/2 Fulbourn Road East 1 E Strategic to delivery of homes and jobs. Site allocation E/3 Allocations for Class B1 1 E Strategic to delivery of homes and jobs. Site allocation E/4 Allocations for Class B1 1 E Strategic to delivery of homes and jobs. Site allocation E/4 Allocations for Class B1 1 E Strategic to delivery of homes and jobs. Site allocation E/4 Allocations for Class B1 1 E Strategic to delivery of homes and jobs. Site allocation E/5 Papworth Hospital 1 E Strategic to delivery of homes and jobs. Site allocation E/6 Imperial War Museum				
Provision at New Communities objective W21 Proposals for Gypsies, Travellers and Travelling Showpeople Sites on Unallocated Land Outside Development Frameworks 1 AE Policy setting out an overarching objective W121 Proposals for Gypsy and Traveller Sites, and Travelling Showpeople Sites 1 ABC Dolicy setting out an overarching objective Showpeople Sites 1 F Strategic to delivery of homes and jobs. Site allocation E/1 New Employment Provision near Cambridge - Cambridge 1 F Strategic to delivery of homes and jobs. Site allocation E/2 Fulbourn Road East 1 F Strategic to delivery of homes and jobs. Site allocation E/3 Allocations for Class B1 1 F Strategic to delivery of homes and jobs. Site allocation E/4 Allocations for Class B1, E/4 Allocations for Class B1, E/4 Allocations for Class B1, E/4 Allocation 1 F Bit adlocation 1.5 ABF Strategic to delivery of homes and jobs. Site allocation E/6 Imperial War Museum at Duxford 2.4.5 B Museum as special case as nationally important. E/7 Inblowm and Ida Darwin Hospitals 1.5 ABF Strategic to delivery of homes and jobs. Site allocation E/8 Inportent Areas		<u>(Fala 150)</u>		
H/21 Proposals for Gypsies, Travellers and Travelling 1 AE Policy setting out an overarching objective Showpeople Sites on Unallocated Land Outside Development Frameworks 1 ABC Policy setting out an overarching objective H/22 Design of Gypsy and Traveller Sites, and Travelling 1 ABC Policy setting out an overarching objective Showpeople Sites 1 E Strategic to delivery of homes and jobs. Site allocation E/1 New Employment Provision Dear Cambridge - Cambridge 1 E Strategic to delivery of homes and jobs. Site allocation E/2 Fulbourn Road East (Fulbourn) 1 E Strategic to delivery of homes and jobs. Site allocation E/3 Allocations for Class B1, Bay and B8 Employment Uses 1 E Strategic to delivery of homes and jobs. Site allocation E/6 Imperial War Museum at Duxford 2.4.5 B Museum as special case as nationally important. E/7 Fulbourn and Ida Darwin Histon & Impington Station area 1.5 ABE Strategic to delivery of homes and jobs. Site allocation E/4 Distribution Centres 1 ABD Policy setting out an overarching objective E/10 Shared Social Spaces in Pholopment Areas 1 ABD Policy setting out an overarching objective Discriting out an overarching objective <td>Provision at New Communities</td> <td></td> <td>policies</td> <td>objective</td>	Provision at New Communities		policies	objective
Travellers and Travelling objective Showpeople Sites on 0 Unallocated Land Outside Policy setting out an overarching Development Frameworks 1 M/22 Design of Gypsy and Traveller Sites, and Travelling 1 Showpeople Sites 1 E/1 New Employment Provision near Cambridge – Cambridge 1 E/2 Fulbourn Road East (Fulbourn) 1 E Strategic to delivery of homes and jobs. Site allocation 1 E/2 Fulbourn Road East (Fulbourn) 1 E E/3 Allocations for Class B1 1 E Strategic to delivery of homes and jobs. Site allocation 1 E/3 Allocations for Class B1, E/4 Allocations for Class B1, E/4 Allocations for Class B1, E/5 Paworth Hospital 1 E E/6 Imperial War Museum at Duxford 2,4,5 B Museum as special case as plustord E/6 Imperial War Museum at Duxford 1.5 ABE Strategic to delivery of homes and jobs. Site allocation E/7 Pomotion of Clusters 1 ABD Policy setting out an overarching objective E/10 Shared Social Spaces in Employment Areas 1 ABD Policy setting out an overarching objective E/12 New Employment <t< td=""><td></td><td>1</td><td>٨F</td><td></td></t<>		1	٨F	
Showpeople Sites on Unallocated Land Outside Development Frameworks ABC Policy setting out an overarching objective H/22 Design of Gypsy and Traveller Sites, and Travelling Showpeople Sites 1 ABC Policy setting out an overarching objective E/1 New Employment Provision near Cambridge – Cambridge 1 E Strategic to delivery of homes and jobs. Site allocation E/2 Fulbourn Road East 1 F Strategic to delivery of homes and jobs. Site allocation E/3 Allocations for Class B1 1 F Strategic to delivery of homes and jobs. Site allocation E/4 Allocations for Class B1, B2 and B4 Employment Uses 1 F Strategic to delivery of homes and jobs. Site allocation E/6 Imperial War Museum at Duxford 2.4.5 B Museum as special case as nationally important. E/7 Fulbourn and Ida Darwin Histon & Impington Station area 1.5 ABE Strategic to delivery of homes and jobs. Site allocation E/9 Promotion of Clusters 1 ABD Policy setting out an overarching objective E/10 Shared Social Spaces in E/11 Large Scale Warehousing and Distribution Centres 1 AB Policy setting out an overarching objective E/11 Large Scale Warehousing E/12 New Employment Haston & Employment 1		<u> </u>	AL	
Unallocated Land Outside Policy setting out an overarching Development Frameworks 1 ABC Policy setting out an overarching M22 Design of Cypsy and Travelling 1 E Strategic to delivery of homes and iobs. Site allocation Science Park 2 E/1 New Employment Provision near Cambridge 1 E Strategic to delivery of homes and iobs. Site allocation E/2 Fulbourn Road East 1 F Strategic to delivery of homes and iobs. Site allocation E/2 Fulbourn for Class B1 F Strategic to delivery of homes and iobs. Site allocation E/3 Allocations for Class B1 1 F Strategic to delivery of homes and iobs. Site allocation E/4 Allocations for Class B1 1 F Strategic to delivery of homes and iobs. Site allocation E/4 Allocations for Class B1 1 F Strategic to delivery of homes and iobs. Site allocation E/4 Allocations for Class B1 1 F Strategic to delivery of homes and iobs. Site allocation E/4 Allocations for Class B1 1 F Strategic to delivery of homes and iobs. Site allocation E/4 Allocations for Class B1 1 F Strategic to delivery of homes and iobs. Site allocation E/4 Allocations for Class B1 1.5				objective
Development Frameworks ABC Policy setting out an overarching objective H/22 Design of Gypsy and Travellerg Sites, and Travelling 1 ABC Policy setting out an overarching objective Showpeople Sites 1 E Strategic to delivery of homes and jobs. Site allocation Science Park 1 E Strategic to delivery of homes and jobs. Site allocation E/2 Fulbourn Road East 1 F Strategic to delivery of homes and jobs. Site allocation E/2 Aulocations for Class B1 1 F Strategic to delivery of homes and jobs. Site allocation E/4 Allocations for Class B1, 1 F Strategic to delivery of homes and jobs. Site allocation E/3 Papworth Hospital 1 F Strategic to delivery of homes and jobs. Site allocation E/6 Imperial War Museum at Dator 2.4.5 B Museum as special case as nationally important, and ida Darwin E/6 Imperial War Museum at Datorin 1.5 ABF Strategic to delivery of homes and jobs. Site allocation E/6 Imperial War Museum at Datorin 1.5 ABF Strategic to delivery of homes and jobs. Site allocation E/10 Shared Social Spaces in Historin 1 ABD Policy setting out an				
H/22 Design of Gypsy and Traveller Sites, and Travelling Showpeople Sites 1 ABC Policy setting out an overarching objective Showpeople Sites 1 F Strategic to delivery of homes and jobs. Site allocation Science Park 1 F Strategic to delivery of homes and jobs. Site allocation E/2 Fulbourn Road East 1 F Strategic to delivery of homes and jobs. Site allocation E/3 Allocations for Class B1 1 F Strategic to delivery of homes and jobs. Site allocation E/4 Allocations for Class B1, E/4 Allocations for Class B1 1 F Strategic to delivery of homes and jobs. Site allocation E/6 Imperial War Museum at Duxford 2.4.5 B Museum as special case as nationally important. E/7 Fulbourn and Ida Darwin Hospitals 1.5 ABF Strategic to delivery of homes and jobs. Site allocation E/8 Mixed-use development in Histon & Impington Station area 1 ABD Policy setting out an overarching objective E/10 Shared Social Spaces in E/10 Shared Social Spaces in E/12 New Employment 1 AB Policy setting out an overarching objective E/11 Large Scale Warehousing E/13 New Employment 1 AB Policy setting out an overarching objective E/14 Loss of Employment 1				
Traveller Sites, and Travelling objective Showpeople Sites E/I New Employment Provision 1 F Strategic to delivery of homes and jobs. Site allocation Science Park 1 F Strategic to delivery of homes and jobs. Site allocation E/2 Fulbourn Road East 1 F Strategic to delivery of homes and jobs. Site allocation E/3 Allocations for Class B1 1 F Strategic to delivery of homes and jobs. Site allocation E/4 Allocations for Class B1, B2 and B8 Employment Uses 1 F Strategic to delivery of homes and jobs. Site allocation E/5 Papworth Hospital 1 F Strategic to delivery of homes and jobs. Site allocation E/6 Imperial War Museum at Duxford 2.4.5 B Museum as special case as nationally important. E/7 Fulbourn and Ida Darwin 1.5 ABF Strategic to delivery of homes and jobs. Site allocation E/8 Mixed-use development in Histon & Impington Station area 1 AB Policy setting out an overarching objective E/10 Shared Social Spaces in E/11 ABD Policy setting out an overarching objective Policy setting out an overarching objective E/11 Large Scale Warehousing 1 AB Policy setting out an overarching objective <t< td=""><td></td><td>1</td><td>APC</td><td>Policy cotting out an overerebing</td></t<>		1	APC	Policy cotting out an overerebing
Showpeople Sites Image Cambridge Strategic to delivery of homes and jobs. Site allocation E/1 New Employment Provision near Cambridge - Cambridge 1 F Strategic to delivery of homes and jobs. Site allocation E/2 Fulbourn Road East 1 F Strategic to delivery of homes and jobs. Site allocation E/2 Fulbourn Boad East 1 F Strategic to delivery of homes and jobs. Site allocation E/3 Allocations for Class B1 1 F Strategic to delivery of homes and jobs. Site allocation E/4 Allocations for Class B1, B2 and B8 Employment Uses 1 F Strategic to delivery of homes and jobs. Site allocation E/5 Papworth Hospital 1 F Strategic to delivery of homes and jobs. Site allocation E/7 Fulbourn and Ida Darwin 1.5 ABF Strategic to delivery of homes and jobs. Site allocation E/8 Mixed-use development in Histon & Impington Station area 1 ABD Policy setting out an overarching objective E/10 Shared Social Spaces in 1 ABD Policy setting out an overarching objective Policy setting out an overarching objective E/11 Large Scale Warehousing 1 AB Policy setting out an overarching objective Policy setting out an overarching objective		<u> </u>	ADC	
E/1 New Employment Provision near Cambridge – Cambridge 1 F Strategic to delivery of homes and jobs. Site allocation Science Park 1 F Strategic to delivery of homes and jobs. Site allocation E/2 Fulbourn Road East 1 F Strategic to delivery of homes and jobs. Site allocation E/3 Allocations for Class B1 1 F Strategic to delivery of homes and jobs. Site allocation E/4 Allocations for Class B1, E 1 F Strategic to delivery of homes and jobs. Site allocation E/4 Allocations for Class B1, E 1 F Strategic to delivery of homes and jobs. Site allocation E/5 Papworth Hospital 1 F Strategic to delivery of homes and jobs. Site allocation E/6 Imperial War Museum at Duxford 2,4,5 B Museum as special case as nationally important. E/7 Fulbourn and Ida Darwin 1,5 ABF Strategic to delivery of homes and jobs. Site allocation E/7 Fulbourn and Ida Darwin 1,5 ABF Strategic to delivery of homes and jobs. Site allocation E/7 Fulbourn and Ida Darwin 1,5 ABF Strategic to delivery of homes and jobs. Site allocation E/10 Shared Social Spaces in 1 ABD Policy setting out an overarching objective				
near Cambridge - Cambridgejobs. Site allocationScience Park1FE/2 Fulbourn Road East1FE/3 Allocations for Class B11FE/3 Allocations for Class B11FStrategic to delivery of homes andjobs. Site allocationE/4 Allocations for Class B11FStrategic to delivery of homes andjobs. Site allocationE/4 Allocations for Class B11FStrategic to delivery of homes andjobs. Site allocationE/5 Papworth Hospital1FStrategic to delivery of homes andjobs. Site allocationE/6 Imperial War Museum at2,4,5BMuseum as special case asnationally important.E/7 Fulbourn and Ida Darwin1,5ABFStrategic to delivery of homes andjobs. Site allocationE/7 Fulbourn and Ida Darwin1,5ABFStrategic to delivery of homes andjobs. Site allocationE/7 Fulbourn and Ida Darwin1,5ABFStrategic to delivery of homes andjobs. Site allocationE/7 Fulbourn and Ida Darwin1,5ABFStrategic to delivery of homes andjobs. Site allocationE/8 Mixed-use development inLocal community may have parishspecific aspirations for flusters1ABDPolicy setting out an overarchingobjectiveE/10 Shared Social Spaces in1ABPolicy setting out an overarchingobjectiveE/11 Large Scale Warehousing1ABPolicy setting out		1	E	Strategic to delivery of homes and
Science ParkFE/2 Fulbourn Road East (Fulbourn)1FStrategic to delivery of homes and jobs. Site allocationE/3 Allocations for Class B1 E/4 Allocations for Class B4, B2 and B8 Employment Uses1FStrategic to delivery of homes and jobs. Site allocationE/4 Allocations for Class B4, B2 and B8 Employment Uses1FStrategic to delivery of homes and jobs. Site allocationE/6 Imperial War Museum at Duxford2.4.5BMuseum as special case as nationally important.E/7 Fulbourn and Ida Darwin Histon & Impington Station area1,5ABFStrategic to delivery of homes and jobs. Site allocationE/8 Mixed-use development in Histon & Impington Station area1,5ABFStrategic to delivery of homes and jobs. Site allocationE/9 Promotion of Clusters1ABDPolicy setting out an overarching objectiveE/11 Large Scale Warehousing and Distribution Centres1ABPolicy setting out an overarching objectiveE/12 New Employment Ulages1ABPolicy setting out an overarching objectiveE/12 New Employment Ulages1ABPolicy setting out an overarching objectiveE/14 Loss of Employment Land to Non Employment Uses1ABPolicy setting out an overarching objectiveE/14 Expansion of Existing Businesses in the Countryside E/15 Established Employment to Non Employment Land to Non Employment Uses1ABPolicy setting out an overarching objective0Policy setting out an overarching objective <tr< td=""><td></td><td><u> </u></td><td><u> </u></td><td></td></tr<>		<u> </u>	<u> </u>	
E/2 Fulbourn Road East (Fulbourn) 1 F Strategic to delivery of homes and jobs. Site allocations (bobs. Site allocation E/3 Allocations for Class B1 1 F Strategic to delivery of homes and jobs. Site allocation E/4 Allocations for Class B1 1 F Strategic to delivery of homes and jobs. Site allocation E/4 Allocations for Class B1 1 F Strategic to delivery of homes and jobs. Site allocation E/5 Papworth Hospital 1 F Strategic to delivery of homes and jobs. Site allocation E/6 Imperial War Museum at Duxford 2.4.5 B Museum as special case as nationally important. E/7 Fulbourn and Ida Darwin Hospitals 1.5 ABF Strategic to delivery of homes and jobs. Site allocation E/8 Mixed-use development in Histon & Impington Station area 1 ABF Strategic to delivery of homes and jobs. Site allocation E/10 Shared Social Spaces in E/10 Shared Social Spaces in E/11 Large Scale Warehousing and Distribution Centres 1 AB Policy setting out an overarching objective E/11 Large Scale Warehousing and Distribution Centres 1 AB Policy setting out an overarching objective E/11 Large Scale Warehousing and Distribution Centres 1 AB Policy setting out an overarching objective				jobs. Site anocation
(Fulbourn) jobs. Site allocation E/3 Allocations for Class B1 1 F Strategic to delivery of homes and jobs. Site allocation jobs. Site allocation E/4 Allocations for Class B1, 1 F B2 and B8 Employment Uses 1 F E/5 Papworth Hospital 1 F B1 F Strategic to delivery of homes and jobs. Site allocation E/6 Imperial War Museum at Duxford 2.4.5 B Museum as special case as nationally important. E/7 Fulbourn and Ida Darwin Hospital 1.5 E/7 Fulbourn and Ida Darwin Histon & Impington Station 1.5 ABF Strategic to delivery of homes and jobs. Site allocation E/8 Mixed-use development in Histon & Impington Station Local community may have parish specific aspirations for this area. area 1 ABD Policy setting out an overarching objective E/10 Shared Social Spaces in Employment Areas 1 AB Policy setting out an overarching objective E/11 Large Scale Warehousing and Distribution Centres 1 AB Policy setting out an overarching objective E/11 New Employment 1 AB Policy setting out an overarching objective Dicy setting out an overarching objective		1		Stratagic to delivery of homes and
E/3 Allocations for Class B1 Employment Uses1FStrategic to delivery of homes and jobs. Site allocationE/4 Allocations for Class B1, B2 and B8 Employment Uses1FStrategic to delivery of homes and jobs. Site allocationE/5 Papworth Hospital1FStrategic to delivery of homes and jobs. Site allocationE/6 Imperial War Museum at Duxford2.4.5BMuseum as special case as nationally important.E/7 Fulbourn and Ida Darwin Hospitals1.5ABFStrategic to delivery of homes and jobs. Site allocationE/7 Fulbourn and Ida Darwin Hospitals1.5ABFStrategic to delivery of homes and jobs. Site allocationE/8 Mixed-use development in Histon & Impington Station area1ABDPolicy setting out an overarching objectiveE/10 Shared Social Spaces in E/11 Large Scale Warehousing and Distribution Centres1ABPolicy setting out an overarching objectiveE/12 New Employment Ullages1ABPolicy setting out an overarching objectiveE/13 New Employment Laves1ABPolicy setting out an overarching objectiveE/14 Loss of Employment Loss of Employment E/15 Established Employment Laves1ABPolicy setting out an overarching objectiveE/16 Expansion of Rusting E/16 Expansion of Rusting Development of Rusting1ABPolicy setting out an overarching objectiveE/16 Expansion of Edges of Villages1ABPolicy setting out an overarching objectiveE/16 Expansion of Existing Businesses in		1	Ē	
Employment UsesImage: Construct of the second s		4		
E/4 Allocations for Class B1, B2 and B8 Employment Uses 1 F Strategic to delivery of homes and jobs. Site allocation E/5 Papworth Hospital 1 F Strategic to delivery of homes and jobs. Site allocation E/6 Imperial War Museum at Duxford 2,4,5 B Museum as special case as nationally important. E/7. Fulbourn and Ida Darwin Hospitals 1,5 ABF Strategic to delivery of homes and jobs. Site allocation E/8 Mixed-use development in Histon & Impington Station area 1 ABF Strategic to delivery of homes and jobs. Site allocation E/9 Promotion of Clusters 1 ABD Policy setting out an overarching objective E/10 Shared Social Spaces in Employment Areas 1 AB Policy setting out an overarching objective E/11 Large Scale Warehousing and Distribution Centres 1 AB Policy setting out an overarching objective E/11 Large Scale Warehousing and Distribution Centres 1 AB Policy setting out an overarching objective E/11 Large Scale Warehousing and Distribution Centres 1 AB Policy setting out an overarching objective E/11 Large Scale Warehousing and Distribution Centres 1 AB Policy setting out an overarching objective E/11 Loss of Employment Areas <td< td=""><td></td><td>1</td><td>Ē</td><td></td></td<>		1	Ē	
B2 and B8 Employment Uses 1 iobs. Site allocation E/5 Papworth Hospital 1 F Strategic to delivery of homes and jobs. Site allocation E/6 Imperial War Museum at Duxford 2.4.5 B Museum as special case as nationally important. E/7 Fulbourn and Ida Darwin Hospitals 1.5 ABF Strategic to delivery of homes and jobs. Site allocation E/7 Fulbourn and Ida Darwin Hospitals 1.5 ABF Strategic to delivery of homes and jobs. Site allocation E/8 Mixed-use development in Histon & Impington Station area 1 ABD Ocicy setting out an overarching objective E/9 Promotion of Clusters 1 ABD Policy setting out an overarching objective E/10 Shared Social Spaces in Employment Areas 1 AB Policy setting out an overarching objective E/11 Large Scale Warehousing and Distribution Centres 1 AB Policy setting out an overarching objective E/12 New Employment 1 AB Policy setting out an overarching objective E/14 Loss of Employment Land to Non Employment Land 1 AB Policy setting out an overarching objective E/14 Loss of Employment Land 1 AB Policy setting out an overarching objective E/15 Established Emp		4	-	
E/5 Papworth Hospital1FStrategic to delivery of homes and jobs. Site allocationE/6 Imperial War Museum at Duxford2,4,5BMuseum as special case as nationally important.E/7 Fulbourn and Ida Darwin Hospitals1,5ABFStrategic to delivery of homes and jobs. Site allocationE/8 Mixed-use development in Histon & Impington Station1,5ABFStrategic to delivery of homes and jobs. Site allocationE/8 Mixed-use development in Histon & Impington Station1ABDPolicy setting out an overarching objectiveE/10 Shared Social Spaces in E/11 Large Scale Warehousing and Distribution Centres1ABPolicy setting out an overarching objectiveE/11 Large Scale Warehousing E/13 New Employment1ABPolicy setting out an overarching objectiveE/13 New Employment Development in Villages1ABPolicy setting out an overarching objectiveE/14 Loss of Employment Loss of Employment Land to Non Employment Land E/15 Established Employment1ABPolicy setting out an overarching objectiveE/16 Expansion of Existing Businesses in the Countryside1ABPolicy setting out an overarching objectiveE/16 Expansion of Existing Replacement of Rural Buildings for Employment1ABPolicy setting out an overarching objectiveE/17 Conversion or Replacement of Rural Buildings for Employment1ABPolicy setting out an overarching objectiveE/16 Expansion of Existing Replacement of Rural Buildings for Employment1AB <td< td=""><td></td><td><u>1</u></td><td><u>F</u></td><td></td></td<>		<u>1</u>	<u>F</u>	
E/6 Imperial War Museum at Duxford2,4,5BMuseum as special case as nationally important.E/7 Fulbourn and Ida Darwin Hospitals1.5ABFStrategic to delivery of homes and jobs. Site allocationE/8 Mixed-use development in Histon & Impington Station area1.5ABFStrategic to delivery of homes and jobs. Site allocationE/9 Promotion of Clusters E/10 Shared Social Spaces in Endpowent Areas1ABDPolicy setting out an overarching objectiveE/10 Shared Social Spaces in E/11 Large Scale Warehousing and Distribution Centres1ABPolicy setting out an overarching objectiveE/11 Large Scale Warehousing and Distribution Centres1ABPolicy setting out an overarching objectiveE/12 New Employment Development in Villages1ABPolicy setting out an overarching objectiveE/14 Loss of Employment E/15 Established Employment E/15 Established Employment1ABPolicy setting out an overarching objectiveE/16 Expansion of Existing Businesses in the Countryside1ABPolicy setting out an overarching objectiveE/17 Conversion or Replacement of Rural Buildings for Employment1ABPolicy setting out an overarching objectiveE/17 Conversion or Replacement of Rural Buildings for Employment1ABPolicy setting out an overarching objectiveE/16 Farm Diversification1ABPolicy setting out an overarching objectiveE/17 Conversion or Replacement of Rural Buildings for Employment1ABB <td></td> <td></td> <td></td> <td></td>				
E/6 Imperial War Museum at Duxford2.4.5BMuseum as special case as nationally important.E/7 Fulbourn and Ida Darwin Hospitals1.5ABFStrategic to delivery of homes and jobs. Site allocationE/8 Mixed-use development in Histon & Impington Station area1.5ABFStrategic to delivery of homes and jobs. Site allocationE/8 Mixed-use development in Histon & Impington Station area1ABDDolicy setting out an overarching objectiveE/10 Shared Social Spaces in Enployment Areas1ABPolicy setting out an overarching objectiveE/10 Shared Social Spaces in Enployment Areas1ABPolicy setting out an overarching objectiveE/11 Large Scale Warehousing and Distribution Centres1ABPolicy setting out an overarching objectiveE/12 New Employment Development in Villages1ABPolicy setting out an overarching objectiveE/13 New Employment to Non Employment Land to Non Employment Uses1ABPolicy setting out an overarching objectiveE/14 Loss of Employment Areas1ABPolicy setting out an overarching objectiveE/16 Expansion of Existing Businesses in the Countryside1ABPolicy setting out an overarching objectiveE/17 Conversion or Replacement of Rural Buildings for Employment1ABPolicy setting out an overarching objectiveE/18 Farm Diversification1ABPolicy setting out an overarching objective	E/5 Papworth Hospital	<u>1</u>	<u>F</u>	
Duxfordnationally important.E77 Fulbourn and Ida Darwin1.5ABFStrategic to delivery of homes and jobs. Site allocationE78 Mixed-use development in Histon & Impington Station areaLocal community may have parish specific aspirations for this area.E79 Promotion of Clusters1ABDPolicy setting out an overarching objectiveE/10 Shared Social Spaces in Employment Areas1ABPolicy setting out an overarching objectiveE/11 Large Scale Warehousing and Distribution Centres1ABPolicy setting out an overarching objectiveE/12 New Employment Villages1ABPolicy setting out an overarching objectiveE/13 New Employment to Non Employment Uses1ABPolicy setting out an overarching objectiveE/14 Loss of Employment Loss of Employment Land to Non Employment Uses1ABPolicy setting out an overarching objectiveE/16 Expansion of Existing Businesses in the Countryside1ABPolicy setting out an overarching objectiveE/17 Conversion or Replacement of Rural Buildings for Employment1ABPolicy setting out an overarching objectiveE/18 Farm Diversification1ABPolicy setting out an overarching objectiveE/16 Expansion of Existing Replacement of Rural Buildings for Employment1ABPolicy setting out an overarching objective1ABPolicy setting out an overarching objective1ABPolicy setting out an overarching objective2E		0.4.5		
E/7 Fulbourn and Ida Darwin Hospitals1.5ABE Strategic to delivery of homes and jobs. Site allocationE/8 Mixed-use development in Histon & Impington Station areaLocal community may have parish specific aspirations for this area.areaE/9 Promotion of Clusters1ABDPolicy setting out an overarching objectiveE/10 Shared Social Spaces in Employment Areas1ABPolicy setting out an overarching objectiveE/11 Large Scale Warehousing and Distribution Centres1ABPolicy setting out an overarching objectiveE/12 New Employment Development in Villages1ABPolicy setting out an overarching objectiveE/14 Loss of Employment Land to Non Employment Uses1ABPolicy setting out an overarching objectiveE/14 Loss of Employment Areas1ABPolicy setting out an overarching objectiveE/15 Established Employment Areas1ABPolicy setting out an overarching objectiveE/17 Conversion or Replacement of Rural Buildings for Employment1ABPolicy setting out an overarching objectiveE/17 Estating out Businesses in the Countryside1ABPolicy setting out an overarching objectiveE/17 Conversion or Replacement of Rural Buildings for Employment1ABPolicy setting out an overarching objectiveE/16 Farm Diversification1ABPolicy setting out an overarching objective		<u>2,4,5</u>	<u>B</u>	
Hospitalsjobs. Site allocationE/8 Mixed-use development in Histon & Impington Station areaLocal community may have parish specific aspirations for this area.areaE/9 Promotion of Clusters1ABD Policy setting out an overarching objectiveE/10 Shared Social Spaces in Employment Areas1AB Policy setting out an overarching objectiveE/11 Large Scale Warehousing and Distribution Centres1AB Policy setting out an overarching objectiveE/12 New Employment Development in Villages1AB Policy setting out an overarching objectiveE/13 New Employment Development on the Edges of Villages1AB Policy setting out an overarching objectiveE/14 Loss of Employment Uses1AD Policy setting out an overarching objectiveE/14 Loss of Employment Areas1AB Policy setting out an overarching objectiveE/16 Expansion of Existing Businesses in the Countryside1AB Policy setting out an overarching objectiveE/17 Conversion or Replacement of Rural Buildings for Employment1AB Policy setting out an overarching objectiveE/18 Farm Diversification1AB Policy setting out an overarching objective				
E/8 Mixed-use development in Histon & Impington Station areaLocal community may have parish specific aspirations for this area.areaE/9 Promotion of Clusters1ABDPolicy setting out an overarching objectiveE/10 Shared Social Spaces in Employment Areas1ABPolicy setting out an overarching objectiveE/11 Large Scale Warehousing and Distribution Centres1ABPolicy setting out an overarching objectiveE/12 New Employment Development in Villages1ABPolicy setting out an overarching objectiveE/13 New Employment Development on the Edges of Villages1ABPolicy setting out an overarching objectiveE/14 Loss of Employment Land to Non Employment Uses1ABPolicy setting out an overarching objectiveE/16 Expansion of Existing Businesses in the Countryside1ABPolicy setting out an overarching objectiveE/16 Expansion of Rural Buildings for Employment1ABPolicy setting out an overarching objectiveE/16 Farm Diversification1ABPolicy setting out an overarching objectiveE/16 Farm Diversification1ABPolicy setting out an overarching objective		<u>1,5</u>	<u>ABF</u>	
Histon & Impington Station areaspecific aspirations for this area.E/9 Promotion of Clusters1ABD Policy setting out an overarching objectiveE/10 Shared Social Spaces in Employment Areas1AB Policy setting out an overarching objectiveE/11 Large Scale Warehousing and Distribution Centres1AB Policy setting out an overarching objectiveE/12 New Employment Development in Villages1AB Policy setting out an overarching objectiveE/13 New Employment Development on the Edges of Villages1AB Policy setting out an overarching objectiveE/14 Loss of Employment Uses1AD Policy setting out an overarching objectiveE/15 Established Employment Areas1AB Policy setting out an overarching objectiveE/16 Expansion of Existing Replacement of Rural Buildings for Employment1AB Policy setting out an overarching objectiveE/17 Conversion or Replacement of Rural Buildings for Employment1AB Policy setting out an overarching objectiveE/18 Farm Diversification1AB Policy setting out an overarching objective				
area1ABD ObjectivePolicy setting out an overarching objectiveE/10 Shared Social Spaces in Employment Areas1AB Policy setting out an overarching objectiveE/11 Large Scale Warehousing and Distribution Centres1AB Policy setting out an overarching objectiveE/11 New Employment Development in Villages1AB Policy setting out an overarching objectiveE/13 New Employment Development on the Edges of Villages1AB Policy setting out an overarching objectiveE/14 Loss of Employment Uses1AD Policy setting out an overarching objectiveE/15 Established Employment Areas1AB Policy setting out an overarching objectiveE/16 Expansion of Existing Businesses in the Countryside1AB Policy setting out an overarching objectiveE/17 Conversion or Replacement of Rural Buildings for Employment1AB Policy setting out an overarching objectiveE/18 Farm Diversification1AB Policy setting out an overarching objective				
E/9 Promotion of Clusters1ABDPolicy setting out an overarching objectiveE/10 Shared Social Spaces in Employment Areas1ABPolicy setting out an overarching objectiveE/11 Large Scale Warehousing and Distribution Centres1ABPolicy setting out an overarching objectiveE/12 New Employment Development in Villages1ABPolicy setting out an overarching objectiveE/13 New Employment Development on the Edges of Villages1ABPolicy setting out an overarching objectiveE/14 Loss of Employment Uses1ADPolicy setting out an overarching objectiveE/15 Established Employment Areas1ABPolicy setting out an overarching objectiveE/16 Expansion of Existing Businesses in the Countryside1ABPolicy setting out an overarching objectiveE/17 Conversion or Replacement of Rural Buildings for Employment1ABPolicy setting out an overarching objectiveE/18 Farm Diversification1ABPolicy setting out an overarching objective				specific aspirations for this area.
E/10 Shared Social Spaces in Employment Areas1AB ABPolicy setting out an overarching objectiveE/11 Large Scale Warehousing and Distribution Centres1AB ABPolicy setting out an overarching objectiveE/12 New Employment Development in Villages1AB ABPolicy setting out an overarching objectiveE/13 New Employment Development on the Edges of Villages1AB ABPolicy setting out an overarching objectiveE/14 Loss of Employment Uses1AD ABPolicy setting out an overarching objectiveE/15 Established Employment Areas1AB ABPolicy setting out an overarching objectiveE/16 Expansion of Existing Businesses in the Countryside1AB ABPolicy setting out an overarching objectiveE/17 Conversion or Replacement of Rural Buildings for Employment1AB ABPolicy setting out an overarching objectiveE/18 Farm Diversification1AB ABPolicy setting out an overarching objective				
E/10 Shared Social Spaces in Employment Areas1AB ABPolicy setting out an overarching objectiveE/11 Large Scale Warehousing and Distribution Centres1AB Policy setting out an overarching objectiveE/12 New Employment Development in Villages1AB Policy setting out an overarching objectiveE/13 New Employment Development on the Edges of Villages1AB Policy setting out an overarching objectiveE/14 Loss of Employment Uses1AD Policy setting out an overarching objectiveE/15 Established Employment Areas1AB Policy setting out an overarching objectiveE/16 Expansion of Existing Businesses in the Countryside1AB Policy setting out an overarching objectiveE/17 Conversion or Replacement of Rural Buildings for Employment1AB Policy setting out an overarching objectiveE/18 Farm Diversification1AB Policy setting out an overarching objective	<u>E/9 Promotion of Clusters</u>	<u>1</u>	ABD	
Employment AreasobjectiveE/11 Large Scale Warehousing and Distribution Centres1ABPolicy setting out an overarching objectiveE/12 New Employment1ABPolicy setting out an overarching objectiveE/13 New Employment1ABPolicy setting out an overarching objectiveE/13 New Employment1ABPolicy setting out an overarching objectiveE/13 New Employment1ABPolicy setting out an overarching objectiveE/14 Loss of Employment Land to Non Employment Uses1ADPolicy setting out an overarching objectiveE/15 Established Employment1ABPolicy setting out an overarching objectiveE/16 Expansion of Existing Businesses in the Countryside1ABPolicy setting out an overarching objectiveE/17 Conversion or Replacement of Rural Buildings for Employment1ABPolicy setting out an overarching objectiveE/18 Farm Diversification1ABPolicy setting out an overarching objective				
E/11 Large Scale Warehousing and Distribution Centres1ABPolicy setting out an overarching objectiveE/12 New Employment Development in Villages1ABPolicy setting out an overarching objectiveE/13 New Employment Development on the Edges of Villages1ABPolicy setting out an overarching objectiveE/14 Loss of Employment Uses1ADPolicy setting out an overarching objectiveE/15 Established Employment Uses1ABPolicy setting out an overarching objectiveE/15 Established Employment Areas1ABPolicy setting out an overarching objectiveE/16 Expansion of Existing Businesses in the Countryside1ABPolicy setting out an overarching objectiveE/17 Conversion or Replacement of Rural Buildings for Employment1ABPolicy setting out an overarching objectiveE/18 Farm Diversification1ABPolicy setting out an overarching objective		<u>1</u>	<u>AB</u>	
and Distribution CentresobjectiveE/12 New Employment1ABPolicy setting out an overarching objectiveDevelopment in Villages1ABPolicy setting out an overarching objectiveE/13 New Employment1ABPolicy setting out an overarching objectiveDevelopment on the Edges of Villages1ABPolicy setting out an overarching objectiveE/14 Loss of Employment Land to Non Employment Uses1ADPolicy setting out an overarching objectiveE/15 Established Employment Areas1ABPolicy setting out an overarching objectiveE/16 Expansion of Existing Businesses in the Countryside1ABPolicy setting out an overarching objectiveE/17 Conversion or Replacement of Rural Buildings for Employment1ABPolicy setting out an overarching objectiveE/18 Farm Diversification1ABPolicy setting out an overarching objective				
E/12 New Employment Development in Villages1AB Policy setting out an overarching objectiveE/13 New Employment Development on the Edges of Villages1AB Policy setting out an overarching objectiveE/14 Loss of Employment Land to Non Employment Uses1AD Policy setting out an overarching objectiveE/15 Established Employment Areas1AB Policy setting out an overarching objectiveE/16 Expansion of Existing Businesses in the Countryside1AB Policy setting out an overarching objectiveE/17 Conversion or Replacement of Rural Buildings for Employment1AB Policy setting out an overarching objectiveE/18 Farm Diversification1AB Policy setting out an overarching objective		<u>1</u>	<u>AB</u>	
Development in VillagesobjectiveE/13 New Employment1ABPolicy setting out an overarching objectiveDevelopment on the Edges of Villages1ADPolicy setting out an overarching objectiveE/14 Loss of Employment Land to Non Employment Uses1ADPolicy setting out an overarching objectiveE/15 Established Employment Areas1ABPolicy setting out an overarching objectiveE/16 Expansion of Existing Businesses in the Countryside1ABPolicy setting out an overarching objectiveE/17 Conversion or Replacement of Rural Buildings for Employment1ABPolicy setting out an overarching objectiveE/18 Farm Diversification1ABPolicy setting out an overarching objective				
E/13 New Employment Development on the Edges of Villages1ABPolicy setting out an overarching objectiveE/14 Loss of Employment Land to Non Employment Uses1ADPolicy setting out an overarching objectiveE/15 Established Employment Areas1ABPolicy setting out an overarching objectiveE/16 Expansion of Existing Businesses in the Countryside1ABPolicy setting out an overarching objectiveE/17 Conversion or Replacement of Rural Buildings for Employment1ABPolicy setting out an overarching objectiveE/18 Farm Diversification1ABPolicy setting out an overarching objective		<u>1</u>	<u>AB</u>	
Development on the Edges of VillagesobjectiveE/14 Loss of Employment Land to Non Employment Uses1ADPolicy setting out an overarching objectiveE/15 Established Employment Areas1ABPolicy setting out an overarching objectiveE/16 Expansion of Existing Businesses in the Countryside1ABPolicy setting out an overarching objectiveE/17 Conversion or Replacement of Rural Buildings for Employment1ABPolicy setting out an overarching objectiveE/18 Farm Diversification1ABPolicy setting out an overarching objective				
VillagesImage: Constraint of the section		<u>1</u>	<u>AB</u>	
E/14 Loss of Employment Land to Non Employment Uses1AD Policy setting out an overarching objectiveE/15 Established Employment Areas1AB Policy setting out an overarching objectiveE/16 Expansion of Existing Businesses in the Countryside1AB Policy setting out an overarching objectiveE/17 Conversion or Replacement of Rural Buildings for Employment1AB Policy setting out an overarching objectiveE/18 Farm Diversification1AB Policy setting out an overarching objective				objective
to Non Employment UsesobjectiveE/15 Established Employment Areas1ABPolicy setting out an overarching objectiveE/16 Expansion of Existing Businesses in the Countryside1ABPolicy setting out an overarching objectiveE/17 Conversion or Replacement of Rural Buildings for Employment1ABPolicy setting out an overarching objectiveE/18 Farm Diversification1ABPolicy setting out an overarching objective				
E/15 Established Employment Areas1AB ConjectivePolicy setting out an overarching objectiveE/16 Expansion of Existing Businesses in the Countryside1AB Conversion or Replacement of Rural Buildings for EmploymentPolicy setting out an overarching objectiveE/18 Farm Diversification1AB ConversionPolicy setting out an overarching objectiveE/18 Farm Diversification1AB ConversionPolicy setting out an overarching objective		<u>1</u>	<u>AD</u>	
AreasobjectiveE/16 Expansion of Existing Businesses in the Countryside1ABPolicy setting out an overarching objectiveE/17 Conversion or Replacement of Rural Buildings for Employment1ABPolicy setting out an overarching objectiveE/18 Farm Diversification1ABPolicy setting out an overarching objective				
E/16 Expansion of Existing Businesses in the Countryside1AB Policy setting out an overarching objectiveE/17 Conversion or Replacement of Rural Buildings for Employment1AB Policy setting out an overarching objectiveE/18 Farm Diversification1AB Policy setting out an overarching objective		<u>1</u>	<u>AB</u>	
Businesses in the CountrysideImage: CountrysideObjectiveE/17 Conversion or Replacement of Rural Buildings for Employment1ABPolicy setting out an overarching objectiveE/18 Farm Diversification1ABPolicy setting out an overarching objective				
E/17 Conversion or Replacement of Rural Buildings for Employment1AB ABPolicy setting out an overarching objectiveE/18 Farm Diversification1AB ABPolicy setting out an overarching objective		<u>1</u>	<u>AB</u>	
Replacement of Rural Buildings for Employment objective E/18 Farm Diversification 1 AB Policy setting out an overarching objective				
for Employment AB Policy setting out an overarching E/18 Farm Diversification 1 AB Policy setting out an overarching objective 0 0 0		<u>1</u>	<u>AB</u>	
E/18 Farm Diversification 1 AB Policy setting out an overarching objective 0				objective
<u>objective</u>				
<u>objective</u>	E/18 Farm Diversification	<u>1</u>	AB	
E/19: Tourist Facilities and 1,2 AD Policy setting out an overarching				
	E/19: Tourist Facilities and	1,2	AD	Policy setting out an overarching

Policy in Proposed Submission	NPPF	NPPG	Commonts
Local Plan	Guidance	Defining	<u>Comments</u>
	<u>(Para 156)</u>	strategic	
Visitor Attractions		policies	chiective
Visitor Attractions	10	4.0	objective Deliverent in a supersching
E/20 Tourist Accommodation	<u>1,2</u>	<u>AD</u>	Policy setting out an overarching
	10		objective
E/21 Retail Hierarchy	<u>1,2</u>	<u>A</u>	Policy setting out an overarching
			objective
E/22 Applications for New	<u>1</u>	<u>AB</u>	Policy setting out an overarching
Retail Development			objective
E/23 Retailing in the	<u>2</u>	ACE	Policy setting out an overarching
Countryside			objective
SC/1 Allocation for Open			Only proposed sites put forward by
<u>Space</u>			parish councils allocated in local
			plan. Did not use results of
			Recreation Study to allocate sites in
			villages where under provision of
			open space. Local community may
			have parish specific aspirations.
SC/2 Health Impact	<u>4</u>	<u>ABC</u>	Policy setting out an overarching
Assessment			objective
SC/3 Protection of Village	<u>2,4</u>	<u>ABD</u>	Policy setting out an overarching
Services and Facilities			objective
SC/4 Meeting Community	<u>2,4</u>	<u>ABD</u>	Policy seeking to shape broad
Needs			characteristics of development
SC/5 Hospice Provision	<u>2,4</u>	<u>ABD</u>	Policy setting out an overarching
			<u>objective</u>
SC/6 Indoor Community	<u>2,4</u>	<u>ABE</u>	Strategic as minimum standard to
Facilities			ensure provision in new
			developments
SC/7 Outdoor Play Space.	<u>2,4</u>	<u>BCE</u>	Strategic as minimum standard to
Informal Open Space and New			ensure provision of open space in
<u>Developments</u>			new developments
SC/8 Open Space Standards	<u>2,4</u>	<u>BCE</u>	Strategic as minimum standard to
			ensure provision of open space in
			new developments
SC/9 Protection of Existing	<u>2,4</u>	<u>AB</u>	Policy setting out an overarching
Recreation Areas, Allotments			objective
and Community Orchards			
SC/10 Lighting Proposals	<u>5</u>	<u>BD</u>	Policy seeking to shape broad
			characteristics of development
SC/11 Noise Pollution	<u>5</u>	BD	Policy seeking to shape broad
			characteristics of development
SC/12 Contaminated Land	<u>5</u>	BD	Policy seeking to shape broad
			characteristics of development
SC/13 Air Quality	<u>5</u>	BD	Policy seeking to shape broad
			characteristics of development
SC/14 Hazardous Installations	<u>5</u>	BD	Policy seeking to shape broad
			characteristics of development
SC/15 Odour and other fugitive	<u>5</u>	BD	Policy seeking to shape broad
emissions to air	_		characteristics of development
TI/1 Chesterton Rail Station and	<u>3</u>	E	Strategic to delivery of homes and
Interchange	-	-	jobs. Site allocation
· · · · · · · · · · · · · · · · · · ·			

Policy in Proposed Submission	NPPF	NPPG	Comments
Local Plan	Guidance	Defining	
	(Para 156)	strategic	
	<u>11 a. a. 1007</u>	policies	
TI/2 Planning for Sustainable	<u>3</u>	ABC	Policy setting out an overarching
Travel	-	<u></u>	objective
TI/3 Parking Provision	<u>3</u>	<u>ABE</u>	Policy setting out an overarching
			objective
TI/4 Rail Freight and	<u>3</u>	<u>AC</u>	Policy setting out an overarching
Interchanges			objective
TI/5 Aviation-Related	<u>3</u>	<u>AC</u>	Policy setting out an overarching
Development Proposals			objective. Policy seeking to shape
			broad characteristics of
			development
TI/6 Cambridge Airport Public	<u>3</u>	<u>AC</u>	Policy setting out an overarching
Safety Zone			objective. Essential to have public
			safety zone around airport
TI/7 Lord's Bridge Radio	<u>3</u>	<u>AC</u>	Policy setting out an overarching
<u>Telescope</u>			objective. Essential to protect
			operation of internationally
			important telescope.
TI/8 Infrastructure and New	<u>2,3,4</u>	<u>ABCE</u>	Policy setting out an overarching
<u>Developments</u>			objective. Vital for delivery of
			development strategy of plan.
TI/9 Education facilities	<u>4</u>	<u>ACE</u>	Policy setting out an overarching
			objective
<u>TI/10 Broadband</u>	<u>3</u>	<u>ACE</u>	Policy setting out an overarching
			<u>objective</u>

Area Action Plans:

The adopted Area Action Plans (AAP) that are part of the Local Development Framework for the district are considered to be strategic to the delivery of homes and jobs within the district and therefore all policies within them are considered strategic. The adopted AAPs are Northstowe AAP; Cambridge East AAP; Cambridge Southern Fringe AAP; and NW Cambridge AAP. Policies in any new Area Action Plans prepared and adopted will also be considered strategic.